

DATE:January 7, 2016TO:Hamblen County Legislative BodyFROM :Cindy Dibb
Office of the Hamblen County Mayor

RE: January Committee Meeting Information

Tuesday, January 12, 2016 at 4:00 p.m. – Hamblen County Courthouse – 3rd Floor Large Courtroom

- Audit Committee
- Finance Committee Immediately following Audit Committee
- **Public Services Committee** Immediately following Finance Committee
- Calendar and Rules Committee Immediately following Public Services Committee

Hamblen County Government AUDIT COMMITTEE

Monday, January 12, 2016 Hamblen County Courthouse – 3rd Floor Large Courtroom

AGENDA

- 1. Call to Order Chairman Tim Goins
- 2. Visitors Wishing to Address the Committee Chairman Tim Goins (Visitors will be allotted 5 minutes to speak)
- **3.** Old Business Chairman Tim Goins a. None
- New Business Chairman Tim Goins

 a. Presentation of Hamblen County Government Audit for Fiscal Year Ending June 30, 2015 - County Mayor Bill Brittain
- 5. Adjournment Chairman Tim Goins

Tim Goins *Chairman*

Larry Carter Vice-Chairman

Rick Eldridge Ex-Officio

Herbert Harville Member

Louis "Doe" Jarvis Member

> John Smyth Member

> > Page ${\bf 1}$ of ${\bf 1}$



STATE OF TENNESSEE COMPTROLLER OF THE TREASURY DEPARTMENT OF AUDIT DIVISION OF LOCAL GOVERNMENT AUDIT SUITE 1500 JAMES K. POLK STATE OFFICE BUILDING NASHVILLE, TENNESSEE 37243-1402 PHONE (615) 401-7841

December 11, 2015

NOTIFICATION OF AUDIT RELEASE

Hamblen County Official:

The Division of Local Government Audit will release the Annual Financial Report of Hamblen County, Tennessee, for the year ended June 30, 2015, at 9:00 A.M. on December 15, 2015. A PDF file containing this report has been provided to the county mayor, highway commissioner, director of schools, the county's finance director, and the School Department's business supervisor. Interested officials and citizens may obtain a copy of the PDF file from one of the officials noted above. Also, this report will be available for inspection at <u>www.comptroller.tn.gov</u>.

Auditors are available to meet with the county's Audit Committee to discuss all aspects of the audit upon the request of that committee. Requests should be made to the East Tennessee audit manager for available dates and times:

East Tennessee Audit Manager – Mark Treece 865-594-6134 or <u>mark.treece@cot.tn.gov</u>

Included with this notice is a copy of the Summary of Audit Findings.

Very truly yours,

illimite

James R. Arnette, Director

Media Contact: John Dunn, Public Information Officer, <u>john.dunn@cot.tn.gov</u> 615-401-7755



FINANCE COMMITTEE

Herbert Harville Chairman

Randy DeBord *Vice-Chairman*

Rick Eldridge Ex-Officio

Larry Carter Member

Hubert Davis Member

Stancil Ford Member

Louis "Doe" Jarvis Member

Howard Shipley Member

> John Smyth Member

Dana Wampler Member

Hamblen County Government <u>FINANCE COMMITTEE</u>

Tuesday, January 12, 2016 Immediately Following the Adjournment of Audit Committee Hamblen County Courthouse – 3rd Floor Large Courtroom

AGENDA

- 1. Call to Order Chairman Herbert Harville
- 2. Visitors Wishing to Address the Committee Chairman Herbert Harville (Visitors will be allotted 5 minutes to speak)
- 3. Recurring Business Chairman Herbert Harville
 - a. Expenditure Reports December 2015 (Information Only)
 - b. Review of Monthly Checks Submitted by the County Mayor's Office
- 4. Old Business Chairman Herbert Harville a. None
- 5. New Business Chairman Herbert Harville
 - a. Memorandum of Understanding Microclinic County Mayor Bill Brittain
 - b. Proposals and Bids:
 - i. Servers, Information Technology IT Manager, Jeff Atkins
 - c. Purchase New Guns for Sheriff's Department Capt. Hugh Moore
 - i. Declare Surplus 69 Guns to be Traded in on the Purchase of New Guns from the State of Tennessee Bid
 - ii. Appropriate Gun Trade In Amount (see budget amendment)

d. Budget Amendment

- i. Fund #101 Circuit/Juvenile Court Circuit Court Clerk Teresa West
- ii. Fund #101 Health Department County Mayor Bill Brittain
- iii. Fund #116 Sanitation Management Road Superintendent Barry Poole
- e. RFQ Architectural Planning and Design Services Update County Mayor Bill Brittain

6. Items of Interest (No Action Necessary) – Chairman Herbert Harville

- a. Planning Commission Building Permit Report December 2015
- b. County Attorney Invoices December 2015
- c. Coroner's Monthly Report December 2015
- d. Purchase of Vehicles from State of Tennessee Bid Sheriff's Department
- e. Budget Amendments Approved by County Mayor
 - i. Fund #101 County Clerk's Office \$235
 - ii. Fund #101 Drug Court \$155
 - iii. Fund #101 Employee Benefits \$5,943
 - iv. Fund #101 Property Assessor's Office \$105
 - v. Fund #101 Parks and Fair Boards (Cherokee Park) \$2450
 - vi. Fund #101 Veterans Services \$250
 - vii. Fund #116 Sanitation Management \$1,000
 - viii. Fund #131 Administration \$210
 - ix. Fund #131 Employee Benefits \$1,500
- 7. Adjournment Chairman Herbert Harville

HAMBLEN COUNTY ACCOUNTS & BUDGETS

GENERAL FUND (101) **EXPENDITURE REPORT**

Sel: Year Fnd Accnt Obj Gp Sub Loc Pgm **REPORT DATE: 12/31/2015**

From: 2015 101 50000 000 00 000 0000 000 Thru: 2015 101 99999 999 99 999 999 999

Page: 1

Date: 1/4/2016

Time: 4:30 pm

End Acco	unt/Description	Revised Budget	Month-to-Date Expenditures	Year-to-Date Expenditures	Encumbrances	Available Funds	Avl Fnds %of Budg
101 51100		181,877.00	12,499.60	75,691.22	18,765.00	87,420.78	48.07%
101 51210	5	4,800.00	0.00	0.00	0.00	4,800.00	100.00%
101 51300		207,308.00	15,557.67	95,227.72	7,386.60	104,693.68	50.50%
101 51400		31,293.00	1,390.16	14,818.05	0.00	16,474.95	52.65%
101 51500		255,185.00	16,128.28	96,853.81	11,001.32	147,329.87	57.73%
101 51600		296,517.00	24,322.08	139,914.53	8,463.04	148,139.43	49.96%
101 51720	J	238,038.00	17,527.44	108,130.75	5,129.80	124,777.45	52.42%
101 51760	5	50,000.00	16,041.68	16,041.68	0.00	33,958.32	67.92%
101 51810	5 1	824,210.00	75,494.37	387,312.42	41,175.68	395,721.90	48.01%
101 51910		20,448.00	1,503.99	8,958.63	695.45	10,793.92	52.79%
101 5210		342,286.00	24,844.83	156,170.17	1,127.01	184,988.82	54.05%
101 52200		46,391.00	3,041.98	12,186.04	192.00	34,012.96	73.32%
101 52300	-	392,027.00	29,236.84	175,083.78	18,344.77	198,598.45	50.66%
101 52310		142,825.00	4,129.72	23,977.94	5,600.00	113,247.06	79.29%
101 52400		365,807.00	27,140.37	175,738.46	1,225.45	188,843.09	51.62%
101 5250		703,268.00	37,959.76	265,538.76	2,598.20	435,131.04	61.87%
101 5260		145,891.00	9,974.15	37,992.79	6,884.43	101,013.78	69.24%
101 5290	•	293,572.00	25,839.26	151,507.74	2,173.87	139,890.39	47.65%
101 5310	0 Circuit Court	841,764.00	63,589.78	373,474.04	15,884.91	452,405.05	53.74%
101 5330	0 General Sessions Court	434,788.00	32,587.05	201,318.72	451.00	233,018.28	53.59%
101 5333	0 Drug Court	143,345.00	10,100.09	67,853.01	5,520.96	69,971.03	48.81%
101 5340	⁰ Chancery Court	350,951.00	26,450.50	170,261.20	1,315.58	179,374.22	51.11%
101 5350	0 Juvenile Court	300,298.00	22,305.97	127,480.73	2,198.30	170,618.97	56.82%
101 5392	0 Courtroom Security	378,357.00	33,585.97	201,595.37	4,452.50	172,309.13	45.54%
101 5411	0 Sheriff's Department	2,887,304.00	238,825.39	1,315,345.08	81,290.41	1,490,668.51	51.63%
101 5416		3,360.00	0.00	644.28	0.00	2,715.72	80.83%
101 5421	0 Jail	3,628,453.00	286,575.62	1,679,966.84	223,685.02	1,724,801.14	47.54%
101 5422	0 Workhouse	75,921.00	7,663.14	40,262.95	0.00	35,658.05	46.97%
101 5425	0 Work Release Program	170,272.00	12,882.78	77,836.86	1,055.87	91,379.27	53.67%
101 5431		200,000.00	0.00	100,000.00	0.00	100,000.00	50.00%
101 5441		91,948.00	6,781.42	38,663.79	1,951.59	51,332.62	55.83%
101 5449	e the Energency menegement	170,242.00	448.45	87,719.71	0.00	82,522.29	48.47%
101 5451	····· F · · · · · · · · · · · · · ·	8,597.00	322.95	3,022.70	1,415.00	4,159.30	48.38%
101 5461		92,000.00	8,633.33	58,637.13	19,833.35	13,529.52	14.71%
101 5490	0 Other Public Safety	0.00	0.00	0.00	0.00 Return	0.00 to Committee Cover F	0.00% Page

HAMBLEN COUNTY ACCOUNTS & BUDGETS

Sel: Year Fnd Accnt Obj Gp Sub Loc Pgm From: 2015 101 50000 000 000 000 000 Thru: 2015 101 99999 999 999 999 999

GENERAL FUND (101) EXPENDITURE REPORT REPORT DATE: 12/31/2015

Page: 2

Date: 1/4/2016

Time: 4:30 pm

End Accou	nt/Description	Revised Budget	Month-to-Date Expenditures	Year-to-Date	Encumbrances	Available Funds	Avl Fnds %of Budg
101 55110		665,421.00	49,782.71	274,985.15	8,160.61	382,275.24	57.45%
101 55120	Rabies And Animal Control	133,500.00	11,125.00	66,750.00	0.00	66,750.00	50.00%
101 55140	Nursing Home	2,000.00	0.00	2,000.00	0.00	0.00	0.00%
101 55170	Alcohol And Drug Programs	5,000.00	0.00	420.00	0.00	4,580.00	91.60%
101 55180	Crippled Children Services	6,242.00	0.00	6,242.00	0.00	0.00	0.00%
101 55390	Àppropriation To State	110,500.00	0.00	55,250.00	0.00	55,250.00	50.00%
101 55520	Aid To Dependent Children	8,000.00	0.00	8,000.00	0.00	0.00	0.00%
101 55530	Child Support	0.00	0.00	0.00	0.00	0.00	0.00%
101 55590	Other Local Welfare Services	40,000.00	170.00	13,690.00	0.00	26,310.00	65.78%
101 55710	Sanitation Management	0.00	0.00	0.00	0.00	0.00	0.00%
101 55900	Other Public Health And Welfare	0.00	0.00	0.00	0.00	0.00	0.00%
101 56100	Adult Activities	11,600.00	0.00	5,800.00	0.00	5,800.00	50.00%
101 56300	Senior Citizens Assistance	6,500.00	0.00	6,500.00	0.00	0.00	0.00%
101 56500	Libraries	267,250.00	0.00	133,625.00	0.00	133,625.00	50.00%
101 56700	Parks And Fair Boards	260,508.00	22,233.53	112,252.76	23,085.32	125,169.92	48.05%
101 56900	Other Social, Cultural And Recreational	292,900.00	0.00	134,500.00	0.00	158,400.00	54.08%
101 57100	Agricultural Extension Service	141,755.00	304.02	34,113.08	99,646.60	7,995.32	5.64%
101 57300	Forest Service	1,000.00	0.00	1,000.00	0.00	0.00	0.00%
101 57500	Soil Conservation	45,212.00	3,742.10	22,415.54	0.00	22,796.46	50.42%
101 57800	Storm Water Management	32,000.00	0.00	828.31	0.00	31,171.69	97.41%
101 58110	Tourism	70,712.00	0.00	30,344.58	0.00	40,367.42	57.09%
101 58120	Industrial Development	204,610.00	0.00	31,000.00	0.00	173,610.00	84.85%
101 58210	Public Transportation	0.00	0.00	0.00	0.00	0.00	0.00%
101 58300	Veterans' Services	19,833.00	1,816.54	9,238.66	0.00	10,594.34	53.42%
101 58600	Employee Benefits	991,993.00	168,903.26	512,458.18	165,614.25	313,920.57	31.65%
101 58900	Miscellaneous	233,404.00	0.00	31,421.98	0.00	201,982.02	86.54%
101 73300	Community Services	500.00	0.00	0.00	0.00	500.00	100.00%
101 91110	General Administration Projects	0.00	0.00	0.00	0.00	0.00	0.00%
101 91120	Administration Of Justice Projects	0.00	0.00	0.00	0.00	0.00	0.00%
101 91130	· ······	420,000.00	107,475.00	147,000.00	105,000.00	168,000.00	40.00%
101 91140	· · · · · · · · · · · · · · · · · · ·	0.00	0.00	0.00	0.00	0.00	0.00%
101 91150		0.00	0.00	0.00	0.00	0.00	0.00%
101 91190		0.00	0.00	0.00	0.00	0.00	0.00%
101 99100	Transfers Out	0.00	41,197.34	53,106.44	0.00	-53,106.44	0.00%

From: 2015 101 50000 000 00 000 0000 000	EXPENDITURE REPORT	Date: 1/4/2016
Thru: 2015 101 99999 999 99 999 9999 999	REPORT DATE: 12/31/2015	Time: 4:30 pm
Fnd Account/Description	Revised Month-to-Date Year-to-Date Budget Expenditures Expenditures Encumbrance \$ 18,289,783.00 \$ 1,500,134.12 \$ 8,178,168.58 \$ 891,323.8	

Sel: Year Fnd Accnt Obj Gp Sub Loc Pgm From: 2015 116 50000 000 000 000 000 Thru: 2015 116 99999 999 999 999 999	BLEN COUNTY SOLID WASTE EXPENDIT REPORT DA	Page: Date: Time:	1 1/4/2016 4:31 pm			
Fnd Account/Description	Revised Budget	Month-to-Date Expenditures	Year-to-Date Expenditures	Encumbrances	Available Funds	Avl Fnds %of Budg
116 55710 Sanitation Management	2,394,354.00	177,430.24	932,842.82	127,377.27	1,334,133.91	55.72%
	\$ 2,394,354.00	\$ 177,430.24	\$ 932,842.82	\$ 127,377.27	\$ 1,334,133.91	55.72%

HAN Sel: Year Fnd Accnt Obj Gp Sub Loc Pgm From: 2015 131 50000 000 00 000 0000 000 Thru: 2015 131 99999 999 99 999 9999 999	BLEN COUNTY / HIGHWA EXPENDIT REPORT DA	Page: Date: Time:	1/4/2016			
Fnd Account/Description	Revised Budget	Month-to-Date Expenditures	Year-to-Date Expenditures	Encumbrances	Available Funds	Avl Fnds %of Budg
131 61000 Administration	393,640.00	41,435.48	200,670.35	15,343.50	177,626.15	45.12%
131 62000 Highway And Bridge Maintenance	1,154,155.00	87,764.17	545,981.07	52,088.29	556,085.64	48.18%
131 63100 Operation And Maintenance Of Equipment	364,449.00	17,672.38	118,185.94	41,906.76	204,356.30	56.07%
131 66000 Employee Benefits	50,540.00	1,013.60	34,505.61	0.00	16,034.39	31.73%
131 68000 Capital Outlay	844,600.00	0.00	102,572.86	489,521.23	252,505.91	29.90%
	\$ 2,807,384.00	\$ 147,885.63 \$	1,001,915.83	\$ 598,859.78	1,206,608.39	42.98%

COMMISSION APPROVAL LISTING MONTHLY CHECKS

Page: 1 Date: 1/4/2016 Time: 4:18:59PM

ACCT	OBJ	NAME	DATE	Check Nbr	Description	Amount Paie
51100	435	Office Supplies	2015-12-10	1010252792	Evans Office Supply Co	82.94
51100	599	Other Charges	2015-12-03	1010252756	Verizon Wireless	49.62
51100		County Commission			Total: 2	132.5
51300	307	Communication	2015-12-03	1010252756	Verizon Wireless	74.4
51300	307	Communication	2015-12-10	1010252776	AT&T	92.1
51300	307	Communication	2015-12-10	1010252784	Century Link/Business Services	24.0
1300	320	Dues And Memberships	2015-12-22	1010252895	Morristown Area Chamber Of Commerce	e 140.0
1300	351	Rentals	2015-12-22	1010252883	Canon Solutions America, Inc	227.8
1300	351	Rentals	2015-12-30	1010252937	Pitney Bowes	816.0
1300	355	Travel	2015-12-03	1010252718	Brittain, William H	61.5
51300	355	Travel	2015-12-17	1010252852	Fuelman	22.6
51300	355	Travel	2015-12-22	1010252905	Suntrust Bankcard, NA	10.6
51300	435	Office Supplies	2015-12-10	1010252814	Office Depot	69.7
51300	435	Office Supplies	2015-12-30	1010252925	Evans Office Supply Co	97.5
51300	599	Other Charges	2015-12-10	1010252791	English Mountain Spring Water	15.0
51300	599	Other Charges	2015-12-17	1010252871	Rix Copies	19.5
51300	599	Other Charges	2015-12-22	1010252899	Morristown-Hamblen Hospital	198.0
51300	599	Other Charges	2015-12-22	1010252905	Suntrust Bankcard, NA	79.8
51300	599	Other Charges	2015-12-22	1010252917		98.6
51300		County Mayor/Executive			Total: 1	2,047.4
51400	331	Legal Services	2015-12-10	1010252783	Capps, Cantwell, Capps & Byrd	1,282.5
51400		County Attorney				1,282.5
51500	307	Communication	2015-12-10	1010252776	AT&T	17.8
51500	307	Communication	2015-12-10	1010252784	Century Link/Business Services	0.9
51500	332	Legal Notices, Recording And Court Costs	2015-12-17	1010252846	Citizen Tribune	522.8
51500	348	Postal Charges	2015-12-22	1010252914	United States Postal Service	50.0
51500	351	Rentals	2015-12-22	1010252883	Canon Solutions America, Inc	139.0
51500	351	Rentals	2015-12-30	1010252920	Canon Solutions America, Inc	139.0
51500	435	Office Supplies	2015-12-10	1010252791	English Mountain Spring Water	5.0
51500	435	Office Supplies	2015-12-10	1010252802	In Tab	69.7
51500	435	Office Supplies	2015-12-30	1010252925	Evans Office Supply Co	383.8
51500		Election Commission				9 1,328.4
51600	307	Communication	2015-12-10	1010252784	Century Link/Business Services	1.6
51600	435	Office Supplies	2015-12-03	1010252722		2,046.3
51600	709	Data Processing Equipment	2015-12-10	1010252782	, , , , , , , , , , , , , , , , , , ,	1,164.0
51600	709	Data Processing Equipment	2015-12-10	1010252792		, 195.0
51600		Register Of Deeds				
51720	307	0 Communication	2015-12-03	1010252756	Verizon Wireless	n to Committee Cover Page 49.6

COMMISSION APPROVAL LISTING MONTHLY CHECKS

Page: 2 Date: 1/4/2016 Time: 4:18:59PM

ACCT	OBJ	NAME	DATE	Check Nbr	Description	Am	ount Paid
51720	307	Communication	2015-12-10	1010252784	Century Link/Business Services		3.35
51720	320	Dues And Memberships	2015-12-17	1010252856	International Code Council Inc		135.00
51720	332	Legal Notices, Recording And Court Costs	2015-12-17	1010252846	Citizen Tribune		144.80
51720	338	Maintenance And Repair Services - Vehicles	2015-12-10	1010252790	Crescent Wash & Lube		8.50
51720	351	Rentals	2015-12-22	1010252883	Canon Solutions America, Inc		139.09
51720	425	Gasoline	2015-12-17	1010252852	Fuelman		73.17
51720	435	Office Supplies	2015-12-10	1010252792	Evans Office Supply Co		244.35
51720	435	Office Supplies	2015-12-30	1010252925	Evans Office Supply Co		81.99
51720	509	Refunds	2015-12-03	1010252732	JJK Partners, LLC		150.00
51720	503 524	In Service/Staff Development	2015-12-22	1010252905	Suntrust Bankcard, NA		459.87
		•					
51720		Planning			Total	; 11	1,489.74
51760	309	Contracts With Government Agencies	2015-12-17	1010252864	Morristown		16,041.68
51760		Geographical Information Systems			Total	: 1	16,041.68
54040			0045 40 00	4040050750			054 50
51810	307	Communication	2015-12-03	1010252756			251.58
51810	307	Communication	2015-12-10	1010252776	AT&T		773.39
51810	307	Communication	2015-12-10	1010252777			631.33
51810	307	Communication	2015-12-22	1010252906	Telecom Audit Group LLC		72.82
51810	335	Maintenance And Repair Service - Buildings	2015-12-03	1010252717	Bill Parker's Carpet Service		867.00
51810	335	Maintenance And Repair Service - Buildings	2015-12-03	1010252721	City Electric Supply		50.60
51810	335	Maintenance And Repair Service - Buildings	2015-12-03	1010252737	Lowe's		99.61
51810	335	Maintenance And Repair Service - Buildings	2015-12-10	1010252793	Fenco Supply Co		343.92
51810	335	Maintenance And Repair Service - Buildings	2015-12-10	1010252823	Sherwin Williams		300.37
51810	335	Maintenance And Repair Service - Buildings	2015-12-17	1010252862	Mathis Heating and Air		1,034.97
51810	335	Maintenance And Repair Service - Buildings	2015-12-17	1010252874	Town & Country Lock & Key		160.81
51810	335	Maintenance And Repair Service - Buildings	2015-12-22	1010252897	Morristown Tree Service		450.00
51810	335	Maintenance And Repair Service - Buildings	2015-12-22	1010252910	Town & Country Lock & Key		3,402.25
51810	335	Maintenance And Repair Service - Buildings	2015-12-30	1010252923	City Electric Supply		191.88
51810	338	Maintenance And Repair Services - Vehicles	2015-12-10	1010252790	Crescent Wash & Lube		64.93
51810	338	Maintenance And Repair Services - Vehicles	2015-12-17	1010252861	Master Tech Auto Repair		580.00
51810	399	Other Contracted Services	2015-12-10	1010252791	English Mountain Spring Water		18.00
51810	410	Custodial Supplies	2015-12-03	1010252733			1,881.49
51810	410	Custodial Supplies	2015-12-10	1010252798			190.85
51810	415	Electricity	2015-12-03	1010252740	Morristown Utilities		18,165.00
51810		Electricity	2015-12-22		Morristown Utilities		186.00
51810	415	Electricity	2015-12-30	1010252934			19,871.00
51810	425	Gasoline	2015-12-17	1010252852			217.30
51810	425	Natural Gas	2015-12-17	1010252838			2,172.59
51810	454	Uniforms	2015-12-10	1010252798	0,		429.05
51810	401				Total	: 25	52,406.74
0.010							
51910	351	Rentals	2015-12-22	1010252883	Canon Solutions America, Inc	eturn to Committee Cover Page	139.09
			8		i ke		•

COMMISSION APPROVAL LISTING MONTHLY CHECKS

Page: 3 Date: 1/4/2016 Time: 4:18:59PM

ACCT	OBJ	NAME	DATE	Check Nbr	Description			Amount Paid
51910	351	Rentals	2015-12-30	1010252920	Canon Solutions America, Inc		a(().	139.09
51910	435	Office Supplies	2015-12-10	1010252792	Evans Office Supply Co			123.75
51910	•••••	Preservation Of Records				Total:	3	401.93
52100	435	Office Supplies	2015-12-10	1010252792	Evans Office Supply Co			590.83
52100	435	Office Supplies	2015-12-17	1010252868				328.35
52100	435	Office Supplies	2015-12-30	1010252925	Evans Office Supply Co			286.93
52100		Accounting And Budgeting				Total:	3	1,206.11
52300	307	Communication	2015-12-10	1010252784	Century Link/Business Services	5		1.42
52300	349	Printing, Stationery And Forms	2015-12-10	1010252775	Acme Printing Company, Inc			155.00
52300	425	Gasoline	2015-12-17	1010252852				89.62
52300	435	Office Supplies	2015-12-10	1010252791	English Mountain Spring Water			15.00
52300		Property Assessor's Office				Total:	4	261.04
52310	351	Rentals	2015-12-22	1010252883	Canon Solutions America, Inc			108.58
52310	351	Rentals	2015-12-30		Canon Solutions America, Inc			108.58
52310		Reappraisal Program				Total:	2	217.16
52400	307	Communication	2015-12-10	1010252784	Century Link/Business Services	\$		0.30
52400	349	Printing, Stationery And Forms	2015-12-03	1010252727				10.00
52400	351	Rentals	2015-12-22	1010252883	Canon Solutions America, Inc			139.09
52400	351	Rentals	2015-12-30	1010252920	Canon Solutions America, Inc			139.09
52400	355	Travel	2015-12-22	1010252905	Suntrust Bankcard, NA			1,302.35
52400	435	Office Supplies	2015-12-30	1010252925	Evans Office Supply Co			587.56
52400		County Trustee's Office				Total:	6	2,178.39
52500	307	Communication	2015-12-03	1010252756	Verizon Wireless			48.21
52500	307	Communication	2015-12-10	1010252776	AT&T			35.64
52500	307	Communication	2015-12-10	1010252784	Century Link/Business Services	5		7.93
52500	320	Dues And Memberships	2015-12-30	1010252942	The University Of Tennessee			300.00
52500	435	Office Supplies	2015-12-10	1010252789	County Record Services			390.63
52500	435	Office Supplies	2015-12-10	1010252791	English Mountain Spring Water			20.00
52500	435	Office Supplies	2015-12-10	1010252816	Petty, Penny			47.94
52500	435	Office Supplies	2015-12-30	1010252919	Business Information Systems			700.00
52500	435	Office Supplies	2015-12-30	1010252925	Evans Office Supply Co			73.80
52500		County Clerk's Office				Total:	9	1,624.15
52600	307	Communication	2015-12-10	1010252778	Atkins, Jeff			50.00
52600	312	Contracts With Private Agencies	2015-12-22	1010252900	MUS Fibernet			153.90
52600	317	Data Processing Services	2015-12-22	1010252900	MUS Fibernet			325.85
52600	334	Maintenance Agreements	2015-12-30	1010252945	Tucker, Robert			3,600.00
52600	111	Data Processing Supplies	2015-12-03	1010252721	City Electric Supply			59.22

COMMISSION APPROVAL LISTING MONTHLY CHECKS

Page: 4 Date: 1/4/2016 Time: 4:18:59PM

ACCT	OBJ	NAME	DATE	Check Nbr	Description	Amount Paie
52600	411	Data Processing Supplies	2015-12-03	1010252737	Lowe's	73.92
52600	709	Data Processing Equipment	2015-12-22	1010252884	CDW Government, Inc	990.10
52600		Data Processing				5,252.99
52900	307	Communication	2015-12-03	1010252756	Verizon Wireless	35.3
52900	307	Communication	2015-12-10	1010252776	AT&T	225.82
52900	307	Communication	2015-12-10	1010252784	Century Link/Business Services	2.8
52900	330	Operating Lease Payments	2015-12-10	1010252811	MUS Fibernet	82.9
52900	330	Operating Lease Payments	2015-12-10	1010252831	Waste Industries/102 Tidiwaste	72.9
52900	330	Operating Lease Payments	2015-12-17	1010252843	CBL & Associates Properties, Inc	2,580.94
52900	335	Maintenance And Repair Service - Buildings	2015-12-03	1010252724	Fish Window Cleaning	10.0
52900	335	Maintenance And Repair Service - Buildings	2015-12-30	1010252926	Fish Window Cleaning	10.0
52900	351	Rentals	2015-12-03	1010252749	Thermocopy Of Tennessee	44.8
52900	351	Rentals	2015-12-10	1010252827	Thermocopy Of Tennessee	16.12
52900	351	Rentals	2015-12-30	1010252943	Thermocopy Of Tennessee	34.5
52900	435	Office Supplies	2015-12-10	1010252791	English Mountain Spring Water	13.0
52900	435	Office Supplies	2015-12-30	1010252919	Business Information Systems	700.0
52900		Other Finance				3,829.42
53100	194	Jury And Witness Expense	2015-12-03	1010252757	ARCHER, KENNETH	20.0
53100	194	Jury And Witness Expense	2015-12-03	1010252758	BECKETT, AARON J	20.0
53100	194	Jury And Witness Expense	2015-12-03	1010252759	BREWER, J B	20.0
53100	194	Jury And Witness Expense	2015-12-03	1010252760	BURGIN, GARY L	20.0
53100	194	Jury And Witness Expense	2015-12-03	1010252761	COLLINS, HEATHER D	20.0
53100	194	Jury And Witness Expense	2015-12-03	1010252762	DOKA, WILLIAM P	20.0
53100	194	Jury And Witness Expense	2015-12-03	1010252763	GILLIAM, BARBARA S	20.0
53100	194	Jury And Witness Expense	2015-12-03	1010252764	HATCHER, BRENDA M	20.0
53100	194	Jury And Witness Expense	2015-12-03	1010252765	HOFER, JANET S	20.0
53100	194	Jury And Witness Expense	2015-12-03	1010252766	KANIPE, MICHAEL L	20.0
53100	194	Jury And Witness Expense	2015-12-03	1010252767	KAPNICK, ANDREW C	20.0
53100	194	Jury And Witness Expense	2015-12-03	1010252768	KELLEY, HAROLD R	20.0
53100	194	Jury And Witness Expense	2015-12-03	1010252769	MCNABB, DONNETTE E	20.0
53100	194	Jury And Witness Expense	2015-12-03	1010252770	MOORE, SAM	25.0
53100	194	Jury And Witness Expense	2015-12-03	1010252771	OVERHOLT, CARL E	20.0
53100	194	Jury And Witness Expense	2015-12-03	1010252772	Saylor, Mary F	20.0
53100	194	Jury And Witness Expense	2015-12-03		SHARP, MARIANNE F	20.0
53100	194	Jury And Witness Expense	2015-12-03	1010252774		20.0
53100	307	Communication	2015-12-03	1010252756	Verizon Wireless	59.6
53100	307	Communication	2015-12-10	1010252776	AT&T	53.6
53100	307	Communication	2015-12-10	1010252784	Century Link/Business Services	17.1
53100	334	Maintenance Agreements	2015-12-17	1010252841	Business Info Systems, Inc	1,254.8
53100	334	Maintenance Agreements	2015-12-30	1010252939		139.0
53100	349	Printing, Stationery And Forms	2015-12-10	1010252819		320.0

COMMISSION APPROVAL LISTING MONTHLY CHECKS

ACCT	OBJ	NAME	DATE	Check Nbr	Description	Amount Paid
53100	349	Printing, Stationery And Forms	2015-12-17	1010252868	NELCO	19.98
53100	351	Rentals	2015-12-22	1010252883	Canon Solutions America, Inc	385.36
53100	351	Rentals	2015-12-30	1010252920	Canon Solutions America, Inc	524.45
53100	399	Other Contracted Services	2015-12-10	1010252825	Sliger, Dwayne	210.00
53100	399	Other Contracted Services	2015-12-17	1010252847	Comm Ctr for the Deaf & Hard of Hearing	238.92
53100	435	Office Supplies	2015-12-10	1010252792	Evans Office Supply Co	881.76
53100	435	Office Supplies	2015-12-10	1010252822	Schwaab Inc	110.74
53100	435	Office Supplies	2015-12-30	1010252925	Evans Office Supply Co	408.54
53100	435	Office Supplies	2015-12-30		Schwaab Inc	161.97
53100		Office Supplies Circuit Court				5,150.95
53300	307	Communication	2015-12-10	1010252776		17.82
53300	307	Communication	2015-12-10	1010252784	Century Link/Business Services	5.81
53300	320	Dues And Memberships	2015-12-03		TN Council Of Juvenile And Family Court Juc	125.00
53300	320	Dues And Memberships	2015-12-17	1010252853	Hamblen County Bar Association	125.00
53300	399	Other Contracted Services	2015-12-22	1010252883	Canon Solutions America, Inc	84.70
53300	399	Other Contracted Services	2015-12-30	1010252920	Canon Solutions America, Inc	84.70
53300	435	Office Supplies	2015-12-10	1010252791	English Mountain Spring Water	28.00
53300	435	Office Supplies	2015-12-30	1010252925	Evans Office Supply Co	96.96
53300	435	Office Supplies	2015-12-30	1010252938	Pocket Press, Inc	269.70
53300		General Sessions Court			Total: 9	837.69
53330	307	Communication	2015-12-03	1010252756	Verizon Wireless	198.48
53330	307	Communication	2015-12-10		AT&T	17.82
53330	320	Dues And Memberships	2015-12-17	1010252846	Citizen Tribune	154.95
53330	322	Evaluation And Testing	2015-12-10	1010252806	Medtox Laboratories Inc	19.38
53330	338	Maintenance And Repair Services - Vehicles	2015-12-10	1010252817		80.00
53330	351	Rentals	2015-12-22	1010252883	Canon Solutions America, Inc	139.09
53330	368	Drug Treatment	2015-12-17	1010252855	Helen Ross McNabb Center	210.00
53330	425	Gasoline	2015-12-17	1010252852		47.00
53330	435	Office Supplies	2015-12-10	1010252791	English Mountain Spring Water	18.00
53330		Drug Court			Total: 9	884.72
52400	007					
53400	307	Communication	2015-12-10	1010252776		17.82
53400	307	Communication	2015-12-10	1010252784	Century Link/Business Services	4.77
53400	349	Printing, Stationery And Forms	2015-12-17	1010252860	LexisNexis/Matthew Bender & Co	17.19
53400	351	Rentals	2015-12-22	1010252883	Canon Solutions America, Inc	188.00
53400	355	Travel	2015-12-17	1010252857	,	29.14
53400	355	Travel	2015-12-17	1010252858	Jones-Terry, Katherine E	232.65
53400	355	Travel	2015-12-30	1010252928	Green, Michele	28.77
53400 53400	435	Office Supplies	2015-12-10	1010252791	English Mountain Spring Water	10.00
	435	Office Supplies	2015-12-30	1010252925	Evans Office Supply Co	208.72

Return to Committee Cover Page

COMMISSION APPROVAL LISTING MONTHLY CHECKS

Page: 6 Date: 1/4/2016 Time: 4:18:59PM

ACCT	OBJ	NAME	DATE	Check Nbr	Description	Amount Paid
53400	•••••	Chancery Court				737.06
53500	307	Communication	2015-12-03	1010252756	Verizon Wireless	41.46
53500	307	Communication	2015-12-10	1010252784		2.61
53500	322	Evaluation And Testing	2015-12-03	1010252738	Medtox Laboratories Inc	912.06
53500	338	Maintenance And Repair Services - Vehicles	2015-12-03	1010252742	Porter's Tire Store	59.95
53500	351	Rentals	2015-12-22	1010252883	Canon Solutions America, Inc	139.09
53500	355	Travel	2015-12-03	1010252734	Kimbrough, Janice K	229.50
53500	355	Travel	2015-12-22	1010252911	Trent Doty, Cyndi	229.50
53500	399	Other Contracted Services	2015-12-22	1010252912	Trent, Chris	925.00
53500	422	Food Supplies	2015-12-10	1010252791	English Mountain Spring Water	25.00
53500	425	Gasoline	2015-12-17	1010252852	Fuelman	40.74
53500	435	Office Supplies	2015-12-30	1010252925	Evans Office Supply Co	79.60
53500		Juvenile Court				2,684.51
52020	504		2015-12-10			107 50
53920	524				Conflict Defense Solutions	197.50
53920		Courtroom Security	******		Total: 1	197.50
54110	307	Communication	2015-12-10	1010252776	AT&T	89.10
54110	307	Communication	2015-12-10	1010252784	Century Link/Business Services	60.65
54110	307	Communication	2015-12-10	1010252830	Verizon Wireless	1,020.64
54110	307	Communication	2015-12-17		Advanced Communications, Inc	308.75
54110	307	Communication	2015-12-17		Verizon Wireless	1,916.00
54110	320	Dues And Memberships	2015-12-03		IAATI - Southeast Chapter	40.00
54110	338	Maintenance And Repair Services - Vehicles	2015-12-03	1010252739	Morristown Ford	8.50
54110	338	Maintenance And Repair Services - Vehicles	2015-12-10	1010252790	Crescent Wash & Lube	623.86
54110	338	Maintenance And Repair Services - Vehicles	2015-12-10	1010252799	Gentry, Kevin M	34.99
54110	338	Maintenance And Repair Services - Vehicles	2015-12-10	1010252821	Royston Chrysler Dodge Jeep	1,726.50
54110	338	Maintenance And Repair Services - Vehicles	2015-12-10	1010252828	Tobin, Wade	90.00
54110	338	Maintenance And Repair Services - Vehicles	2015-12-17	1010252863	Merl's Marine Service	784.99
54110	338	Maintenance And Repair Services - Vehicles	2015-12-22	1010252889	Drinnon, Kenny	536.16
54110	338	Maintenance And Repair Services - Vehicles	2015-12-30	1010252924	Drinnon, Kenny	169.72
54110	338	Maintenance And Repair Services - Vehicles	2015-12-30	1010252947	Xtreme Towing & Automotive Collision Cente	1,014.00
54110	348	Postal Charges	2015-12-03	1010252755	United Parcel Service	53.29
54110	349	Printing, Stationery And Forms	2015-12-22	1010252877	Acme Printing Company, Inc	278.00
54110	351	Rentals	2015-12-22	1010252883	Canon Solutions America, Inc	229.27
54110	351	Rentals	2015-12-30	1010252920	Canon Solutions America, Inc	229.27
54110	353	Towing Services	2015-12-10	1010252824	Shortdawg Towing	1,039.50
54110	355	Travel	2015-12-03	1010252725	Gentry, Kevin M	280.50
54110	355	Travel	2015-12-03	1010252731	Ingram, Eddie	280.50
54110	355	Travel	2015-12-03	1010252744	Sauceman, George	10.00
54110	355	Travel	2015-12-10	1010252779	Barnes, Misty Michelle	76.50
54110	355	Travel	2015-12-10	1010252786	Collins, Statler Return to Committee	Cover Page 331.50
	1	15			Return to Committee	e Cover Page

COMMISSION APPROVAL LISTING MONTHLY CHECKS

Page: 7 Date: 1/4/2016 Time: 4:18:59PM

-								
ACCT	OBJ	NAME	DATE	Check Nbr	Description		×	Amount Paid
54110	355	Travel	2015-12-10	1010252803	Jarnagin, Esco Ray			- 147.50
54110	355	Travel	2015-12-10	1010252807	Mize, Wayne E			147.50
54110	355	Travel	2015-12-10	1010252815	Perez, Joscelyne K			76.50
54110	355	Travel	2015-12-17	1010252839	Barnes, Misty Michelle			88.50
54110	355	Travel	2015-12-17	1010252866	Mullins, Kenzie B			88.50
54110	355	Travel	2015-12-17	1010252872	Sabetta, Jonathan David			88.50
54110	355	Travel	2015-12-22	1010252905	Suntrust Bankcard, NA			1,564.95
54110	399	Other Contracted Services	2015-12-10	1010252829	Transunion Risk & Alternative			26.00
54110	425	Gasoline	2015-12-03	1010252746	Snowden, Trevor Lee			10.00
54110	425	Gasoline	2015-12-10	1010252797	Fuelman			6,742.33
54110	425	Gasoline	2015-12-17	1010252840	Bullington, Melissa A			12.50
54110	431	Law Enforcement Supplies	2015-12-17	1010252845	Chief Supply Corporation			502.45
54110	433	Lubricants	2015-12-03	1010252739	Morristown Ford			67.49
54110	433	Lubricants	2015-12-10	1010252790	Crescent Wash & Lube			352.88
54110	433	Lubricants	2015-12-10	1010252821	Royston Chrysler Dodge Jeep			208.50
54110	435	Office Supplies	2015-12-10	1010252792	Evans Office Supply Co			1,547.58
54110	435	Office Supplies	2015-12-22	1010252905	Suntrust Bankcard, NA			41.24
54110	435	Office Supplies	2015-12-22	1010252917				60.46
54110	435	Office Supplies	2015-12-30	1010252925	Evans Office Supply Co			169.90
54110	450	Tires And Tubes	2015-12-10	1010252817	Porter's Tire Store			75.95
54110	451	Uniforms	2015-12-30	1010252927	Gall's Inc			607.50
54110	499	Other Supplies And Materials	2015-12-10	1010252781	BK Graphics			258.50
54110	499	Other Supplies And Materials	2015-12-10	1010252805	Lynn Card Company			187.95
54110	499	Other Supplies And Materials	2015-12-10	1010252813	National Pen Company			225.00
54110	499	Other Supplies And Materials	2015-12-17	1010252867	National Pen Company			567.90
54110	499	Other Supplies And Materials	2015-12-22	1010252905	Suntrust Bankcard, NA			148.00
54110	599	Other Charges	2015-12-10	1010252791	English Mountain Spring Water			10.00
54110	599	Other Charges	2015-12-10	1010252795	Food City			381.89
54110	599	Other Charges	2015-12-22	1010252896	Morristown Signs, Inc			714.00
54110	599	Other Charges	2015-12-22	1010252904	Shred-It			13.56
54110	716	Law Enforcement Equipment	2015-12-03	1010252728	Greene Military & Police			66.00
54110	716	Law Enforcement Equipment	2015-12-30	1010252927	Gall's Inc			749.00
54110		Sheriff's Department				Total:	57	27,180.72
54210	335	Maintenance And Repair Service - Buildings	2015-12-03	1010252721	City Electric Supply			877.37
54210	335	Maintenance And Repair Service - Buildings	2015-12-03	1010252727	Lowe's			1,234.96
54210	335	Maintenance And Repair Service - Buildings	2015-12-00	1010252793	Fenco Supply Co			103.79
54210	335	Maintenance And Repair Service - Buildings	2015-12-10	1010252916	Waddell, Bill			155.00
54210	335	Maintenance And Repair Service - Buildings	2015-12-22	1010252936	Panther Steel Co			210.00
54210	336	Maintenance And Repair Service - Buildings Maintenance And Repair Services - Equipment	2015-12-03	1010252735	Large Equipment Inc			339.58
54210	336	Maintenance And Repair Services - Equipment	2015-12-03	1010252753	• • • •	20		10,350.00
54210	340	Medical And Dental Services	2015-12-03	1010252788	Tolliver Heating & Air Conditionir Correctional Risk Services Inc	ig .		1,431.86
54210	340	Medical And Dental Services	2015-12-10	1010252849	Correcthealth, LLC			39,467.41
01210	1	6	2010 12-11	1010202049		Retu	ırn to Committee C	over Page

COMMISSION APPROVAL LISTING MONTHLY CHECKS

Page: 8 Date: 1/4/2016 Time: 4:18:59PM

ACCT	OBJ	NAME	DATE	Check Nbr	Description			Amount Paid
54210	340	Medical And Dental Services	2015-12-17	1010252850	Correctional Risk Services Inc			3,729.14
54210	340	Medical And Dental Services	2015-12-22	1010252888	Correctional Risk Services Inc		2,493.32	
54210	351	Rentals	2015-12-22	1010252883	Canon Solutions America, Inc			184.30
54210	351	Rentals	2015-12-30	1010252920	Canon Solutions America, Inc			184.30
54210	410	Custodial Supplies	2015-12-03	1010252720	Chem Clean Systems LLC			489.92
54210	410	Custodial Supplies	2015-12-03	1010252733	Kelsan Inc			3,242.38
54210	410	Custodial Supplies	2015-12-10	1010252785	Chem Clean Systems LLC			319.94
54210	410	Custodial Supplies	2015-12-10	1010252831	Waste Industries/102 Tidiwaste			405.25
54210	410	Custodial Supplies	2015-12-17	1010252844	Chem Clean Systems LLC			259.96
54210	410	Custodial Supplies	2015-12-22	1010252887	Chem Clean Systems LLC			429.92
54210	410	Custodial Supplies	2015-12-30	1010252933	Kelsan Inc			2,752.87
54210	422	Food Supplies	2015-12-03	1010252743	Reinhart Foodservice LLC			23,062.92
54210	422	Food Supplies	2015-12-10	1010252794	Flowers Baking Company			2,215.80
54210	422	Food Supplies	2015-12-10	1010252818	Prairie Farm Dairy			1,429.76
54210	422	Food Supplies	2015-12-22	1010252882	Bob Barker Company, Inc			30.00
54210	435	Office Supplies	2015-12-10	1010252792	Evans Office Supply Co			39.27
54210	524	In Service/Staff Development	2015-12-10	1010252787	Conflict Defense Solutions			197.50
54210	524	In Service/Staff Development	2015-12-10	1010252796	Fox, Jason			480.00
54210	599	Other Charges	2015-12-22	1010252882			2,279.00	
54210	599	Other Charges	2015-12-22	1010252892	Healthstar Physicians, Inc			84.00
54210	710	Food Service Equipment	2015-12-03	1010252719				292.92
54210	716	Law Enforcement Equipment	2015-12-22	1010252882	Bob Barker Company, Inc			1,350.00
54210	790	Other Equipment	2015-12-22	1010252882	Bob Barker Company, Inc			950.00
54210		Jail			т	Total:	32	101,072.44
54250	307	Communication	2015-12-03	1010252756				70.72
54250	307	Communication	2015-12-03	1010252784				9.35
54250	425	Gasoline	2015-12-10	1010252852	J			145.96
54250	435	Office Supplies	2015-12-17		Evans Office Supply Co			131.57
54250		Work Release Program				Total:	4	357.60
04200	100212	Work Release i rogram				otal.	*	557.50
54410	307	Communication	2015-12-10	1010252780	Bell, Chris E			50.00
54410	338	Maintenance And Repair Services - Vehicles	2015-12-10	1010252790	Crescent Wash & Lube			68.97
54410	338	Maintenance And Repair Services - Vehicles	2015-12-17		Access Unlimited			130.00
54410	338	Maintenance And Repair Services - Vehicles	2015-12-17	1010252854	Hamblen County Clerk			6.50
54410	425	Gasoline	2015-12-17	1010252852	Fuelman			292.06
54410	435	Office Supplies	2015-12-10		Evans Office Supply Co			84.96
54410	435	Office Supplies	2015-12-30	1010252925				30.39
54410	599	Other Charges	2015-12-22	1010252905	Suntrust Bankcard, NA			414.65
54410	599	Other Charges	2015-12-30	1010252930	Hamblen County Clerk			11.00
54410	708	Communication Equipment	2015-12-22	1010252905	Suntrust Bankcard, NA			60.85
54410		Civil Defense				Total:	10	1,149.38

Return to Committee Cover Page

COMMISSION APPROVAL LISTING MONTHLY CHECKS

Page: 9 Date: 1/4/2016 Time: 4:18:59PM

ACCT	OBJ	NAME	DATE	Check Nbr	Description	Amount Paic
54490	790	Other Equipment	2015-12-10	1010252812	NAPA Auto Parts Of Morristown	133.00
54490	790	Other Equipment	2015-12-22	1010252905	Suntrust Bankcard, NA	315.45
54490		Other Emergency Management			Total: 2	448.45
54610	312	Contracts With Private Agencies	2015-12-03	1010252716	Baldy, Paul	80.00
54610	312	Contracts With Private Agencies	2015-12-03	1010252726	Giles, Todd E	120.00
54610	312	Contracts With Private Agencies	2015-12-03	1010252741	Peoples, Jimmy W	120.00
54610	312	Contracts With Private Agencies	2015-12-03	1010252747	Stetzer Funeral Home	150.00
54610	312	Contracts With Private Agencies	2015-12-03	1010252750	Thompson, Claude, JR	240.00
54610	312	Contracts With Private Agencies	2015-12-03	1010252751	Thompson, Tom C, MD	2,083.33
54610	312	Contracts With Private Agencies	2015-12-17	1010252835	AIT Laboratories	150.00
54610	312	Contracts With Private Agencies	2015-12-17	1010252836	Allen Funeral Home Inc	215.00
54610	312	Contracts With Private Agencies	2015-12-17	1010252859	Knox County Medical Examiner	4,725.00
54610	399	Other Contracted Services	2015-12-03	1010252723	Davis, Eddie	750.00
54610		County Coroner/Medical Examiner				8,633.33
55110	309	Contracts With Government Agencies	2015-12-10	1010252776	AT&T	190.35
55110	309	Contracts With Government Agencies	2015-12-10	1010252784	Century Link/Business Services	47.13
55110	309	Contracts With Government Agencies	2015-12-10	1010252792	Evans Office Supply Co	288.48
55110	309	Contracts With Government Agencies	2015-12-10	1010252820	Roberts Cleaning Company	1,699.00
55110	309	Contracts With Government Agencies	2015-12-17	1010252842	Canon Solutions America, Inc	17.43
55110	309	Contracts With Government Agencies	2015-12 - 17	1010252851	English Mountain Coffee	187.80
55110	309	Contracts With Government Agencies	2015-12-22	1010252881	Atmos Energy	57.02
55110	309	Contracts With Government Agencies	2015-12-22	1010252890	Ellison Sanitary Supply Co	126.82
55110	309	Contracts With Government Agencies	2015-12-22	1010252898	Morristown Utilities	1,218.00
55110	309	Contracts With Government Agencies	2015-12-30	1010252920	Canon Solutions America, Inc	18.74
55110	309	Contracts With Government Agencies	2015-12-30	1010252925	Evans Office Supply Co	169.99
55110	355	Travel	2015-12-03	1010252729	Hattaway, Shannon N	30.08
55110	355	Travel	2015-12-03	1010252745	Smith, Kim	149.46
55110	355	Travel	2015-12-03	1010252748	Testerman, Carla D	107.63
55110	399	Other Contracted Services	2015-12-22	1010252902		8,013.24
55110		Local Health Center			,	12,321.17
55120	316	Contributions	2015-12-10	1010252810	Morristown-Hamblen Humane Soc	11,125.00
55120		Rabies And Animal Control				11,125.00
55590	316	Contributions	2015-12-30	1010252931	Helen Ross McNabb Center	170.00
55590		Other Local Welfare Services				170.00
56700	307	Communication	2015-12-03	1010252756	Verizon Wireless	43.2
56700	307	Communication	2015-12-10	1010252811	MUS Fibernet	100.70
56700	336	Maintenance And Repair Services - Equipment	2015-12-10	1010252804	Lane Sales Power Equipment	35.03
30.00		Maintenance And Repair Services - Equipment	2015-12-22	1010252894	Jordan's Tractor & Lawn Mower Repair Return to Com	881.78

COMMISSION APPROVAL LISTING MONTHLY CHECKS

Page: 10 Date: 1/4/2016 Time: 4:18:59PM

ACCT	OBJ	NAME	DATE	Check Nbr	Description	Amount Paid
56700	338	Maintenance And Repair Services - Vehicles	2015-12-17	1010252869	Porter's Tire Store	13.22
56700	410	Custodial Supplies	2015-12-10	1010252831	Waste Industries/102 Tidiwaste	75.89
56700	412	Diesel Fuel	2015-12-17	1010252876	Voyager Fleet Systems Inc	76.00
56700	415	Electricity	2015-12-10	1010252809		167.00
56700	415	Electricity	2015-12-17	1010252837		22.56
56700	415	Electricity	2015-12-17	1010252865	Morristown Utilities	2,057.00
56700	425	Gasoline	2015-12-17	1010252876		175.70
56700	454	Water And Sewer	2015-12-10	1010252809	Morristown Utilities	1,273.00
56700	499	Other Supplies And Materials	2015-12-03	1010252737		46.55
56700	499	Other Supplies And Materials	2015-12-10	1010252808		30.00
56700	506	Liability Insurance	2015-12-17	1010252873	Strate Insurance Group	2,647.25
56700	513	Worker's Compensation Insurance	2015-12-10	1010252826	Strate Insurance Group	59.31
56700	513	Worker's Compensation Insurance	2015-12-17	1010252873	Strate Insurance Group	1,137.75
56700	599	Other Charges	2015-12-10	1010252791		16.00
56700	599	Other Charges	2015-12-22		TN Dept of Health, Div of Environmental Hea	120.00
56700	599	Other Charges	2015-12-30	1010252929	Greenville Turf & Tractor	4,099.00
56700		Parks And Fair Boards				13,076.95
57100	207	Communication	2015 12 10	4040050704		
57100	307 355		2015-12-10	1010252784	Century Link/Business Services	1.51
57100	355 355	Travel Travel	2015-12-03	1010252736	Long, Debra	59.22
57100		Office Supplies	2015-12-17	1010252852		6.79
57100	435		2015-12-10	1010252801	Hobbs, Elizabeth	34.99
	435	Office Supplies	2015-12-30		Evans Office Supply Co	201.51
57100		Agricultural Extension Service	••••••		Total: 5	304.02
58300	307	Communication	2015-12-10	1010252784	Century Link/Business Services	3.00
58300	435	Office Supplies	2015-12-30	1010252925	Evans Office Supply Co	416.46
58300		Veterans' Services				419.46
58600	210	Unemployment Compensation	2015-12-22	1010252000	TN Dept Of Labor & Workforce Development	702.20
58600	299	Other Fringe Benefits	2015-12-22	1010252803	Hamblen County Government	475.00
58600	506	Liability Insurance	2015-12-22	1010252873	Strate Insurance Group	128,886.00
58600	513	Worker's Compensation Insurance	2015-12-17	1010252826	Strate Insurance Group	1,998.41
58600	513	Worker's Compensation Insurance	2015-12-17	1010252873	Strate Insurance Group	
58600		•				36,728.25
50000		Employee Benefits			Total: 5	168,789.86
91130	707	Building Improvements	2015-12-03	1010252754	Trane Co	0.00
91130	707	Building Improvements	2015-12-17	1010252848	Cornerstone Institutional, LLC	0.00
91130	709	Data Processing Equipment	2015-12-17	1010252870	Professional and Technical Software Solution	105,000.00
91130		Public Safety Projects				105,000.00

Total of checks for General Fund #(101)

Return to Committee Cover Page

553,648.11

19

Fund: 116 Solid Waste/Sanitation Fund #(116)

COMMISSION APPROVAL LISTING MONTHLY CHECKS

Page: 1 Date: 1/4/2016 Time: 4:19:09PM

ACCT	OBJ	NAME	DATE	Check Nbr	Description	Amount Paid
55710	302	Advertising	2015-12-22	1160022502	Citizen Tribune	1,457.23
55710	312	Contracts With Private Agencies	2015-12-10	1160022486	S & B Recycling	3,420.00
55710	336	Maintenance And Repair Services - Equipment	2015-12-03	1160022479	NAPA Auto Parts Of Morristown	1,014.08
55710	336	Maintenance And Repair Services - Equipment	2015-12-03	1160022480	Safety-Kleen Systems, Inc	374.26
55710	336	Maintenance And Repair Services - Equipment	2015-12-10	1160022481	Bayne Machine Works	74.40
55710	336	Maintenance And Repair Services - Equipment	2015-12-10	1160022485	Premier Truck Group	1,749.10
55710	336	Maintenance And Repair Services - Equipment	2015-12-17	1160022492	D&J Hydraulic Service, Inc.	1,051.82
55710	336	Maintenance And Repair Services - Equipment	2015-12-17	1160022497	Triad Freightliner	6,491.85
55710	359	Disposal Fees	2015-12-10	1160022484	Hamblen County-Morristown Solid Waste	53,870.60
55710	412	Diesel Fuel	2015-12-17	1160022493	Fuelman	6,299.04
55710	425	Gasoline	2015-12-10	1160022482	BP	91.93
55710	425	Gasoline	2015-12-17	1160022493	Fuelman	233.69
55710	450	Tires And Tubes	2015-12-17	1160022494	Goforth Tire & Auto, Inc	3,250.85
55710	451	Uniforms	2015-12-17	1160022491	Cintas Corp., Loc. 207	757.03
55710	499	Other Supplies And Materials	2015-12-10	1160022487	Scott-Gross Co Inc	97.35
55710	499	Other Supplies And Materials	2015-12-10	1160022489	The Farmer's Daughter Catering	667.00
55710	499	Other Supplies And Materials	2015-12-22	1160022501	Big M Janitorial	1,019.57
55710	499	Other Supplies And Materials	2015-12-22	1160022506	Walmart Community BRC	125.09
55710	499	Other Supplies And Materials	2015-12-22	1160022507	Zee Medical, Inc	45.34
55710	506	Liability Insurance	2015-12-17	1160022496	Strate Insurance Group	13,865.00
55710	513	Worker's Compensation Insurance	2015-12-10	1160022488	Strate Insurance Group	741.28
55710	513	Worker's Compensation Insurance	2015-12-17	1160022496	Strate Insurance Group	15,559.00
55710	733	Solid Waste Equipment	2015-12-17	1160022495	Otto Environmental Systems LLC	723.75
55710		Sanitation Management				112,979.26
			Wile In	Total of	checks for Solid Waste/Sanitation Fund #(116) 112,979.26

Fund: 131 Highway/Public Works Fund (#131)

COMMISSION APPROVAL LISTING MONTHLY CHECKS

Page: 1 Date: 1/4/2016 Time: 4:19:24PM

	· · · · · · · · · · · · · · · · · · ·	,				
ACCT	OBJ	NAME	DATE	Check Nbr	Description	Amount Paid
61000	307	Communication	2015-12-03	1313040449	Comcast Cable	66.00
61000	307	Communication	2015-12-03	1313040455	Verizon Wireless	223.10
61000	307	Communication	2015-12-10	1313040456	AT&T	73.74
61000	307	Communication	2015-12-30	1313040484	Comcast Cable	66.00
61000	317	Data Processing Services	2015-12-03	1313040453		271.00
61000	331	Legal Services	2015-12-10	1313040458	Capps, Cantwell, Capps & Byrd	75.00
61000	415	Electricity	2015-12-03	1313040451	Holston Electric Cooperative	665.59
61000	435	Office Supplies	2015-12-10	1313040459	Evans Office Supply Co	266.72
61000	435	Office Supplies	2015-12-30	1313040485	Evans Office Supply Co	68.25
61000	435 506	Liability Insurance	2015-12-17	1313040473	Strate Insurance Group	13,488.50
61000	508 511	Vehicle And Equipment Insurance	2015-12-17	1313040473		7,010.00
61000			2015-12-10	1313040462		667.00
	599	Other Charges			5 5	
61000		Administration				22,940.90
62000	312	Contracts With Private Agencies	2015-12-10	1313040461	Lakeway Tree Service	3,000.00
62000	312	Contracts With Private Agencies	2015-12-22	1313040478	Highway Markings, Inc	1,248.00
62000	312	Contracts With Private Agencies	2015-12-22	1313040480		7,059.26
62000	351	Rentals	2015-12-10	1313040463		2,415.88
62000	404	Asphalt - Hot Mix	2015-12-17	1313040472	Newport Paving & Ready Mix	5,398.94
62000	404	Crushed Stone	2015-12-10	1313040464	Vulcan Materials Company	4,591.10
62000	409	Other Road Materials	2015-12-03	1313040452		198.13
62000 62000	430	Road Signs	2015-12-03	1313040450		323.40
62000	443 451	Uniforms	2015-12-17	1313040469	Cintas Corp., Loc. 207	386.46
62000 62000	451 467	Fencing	2015-12-22	1313040478		2,142.25
		0				
62000		Highway And Bridge Maintenance			Total. 10	20,700.42
63100	412	Diesel Fuel	2015-12-10	1313040457	BP	39.53
63100	412	Diesel Fuel	2015-12-17	1313040470	Fuelman	1,706.90
63100	416	Equipment Parts - Heavy	2015-12-03	1313040454	NAPA Auto Parts Of Morristown	634.51
63100	416	Equipment Parts - Heavy	2015-12-10	1313040465	Worldwide Equip/Volunteervolvo	1,429.79
63100	425	Gasoline	2015-12-10	1313040457		229.72
63100	425	Gasoline	2015-12-17	1313040470		694.72
63100	450	Tires And Tubes	2015-12-17	1313040471		3,028.80
63100	-00	Operation And Maintenance Of Equipment .				7,763.97
66000	299	Other Fringe Benefits	2015-12-22	1313040477	Hamblen County Government	75.00
66000	513	Worker's Compensation Insurance	2015-12-14		Berkley Net Underwriters	-617.00
66000	513	Worker's Compensation Insurance	2015-12-14	1313040467	,	617.00
66000	515	Liability Claims	2015-12-22	1313040482	Travelers	938.60
66000		Employee Benefits				1,013.60
-						F0 404 00
				Total o	of checks for Highway/Public Works Fund	1 (#131) 58,481.89

Return to Committee Cover Page

21

MEMORANDUM OF UNDERSTANDING

THIS MEMORANDUM OF UNDERSTANDING ("MOU") is made and entered into on January 22, 2016 (the "Effective Date"), by the Hamblen County Government (the "County") and the Global Micro-Clinic Project, d.b.a. Microclinic International, a California incorporated 501(c)(3) nonprofit corporation ("MCI"). The County and MCI shall be referred to herein individually as a "Party" and collectively referred to herein as the "Parties."

WHEREAS, MCI was awarded a grant from BlueCross BlueShield of Tennessee Health Foundation to partner with organizations in East Tennessee to offer the Microclinic Program to East Tennessee residents;

WHEREAS, MCI provided a training to health department in East Tennessee to become Microclinic Program facilitators who shall offer the Microclinic Program to their local communities;

WHEREAS, the County desires to have its health department staff trained as Microclinic Program facilitators and to offer the Microclinic Program to receive implementation grants from MCI; and

NOW, THEREFORE, in consideration of the above-stated premises as well as other good and valuable consideration, the receipt and sufficiency of which is hereby acknowledged, the Parties agree as follows:

I. DUTIES OF THE PARTIES:

- (a) Duties of MCI
 - a. Conducted a free two-day training for health department staff in East Tennessee on November 9th & 10th, 2015.
 - b. Provided free facilitator curriculum and participant workbooks sufficient for each facilitator to implement two programs of 25 participants each (or 50 participants total).
 - c. Provide \$2,000 for the two programs implemented (or \$1,000 per program) by each trained facilitator. For each program, \$300 shall be provided prior to the start of the program to assist the facilitator in recruiting at least 25 participants per program. The remainder \$700 shall be paid after the facilitator retains 20 participants in any session after recruitment is complete (Sessions 4-16).
- (b) Duties of the County
 - Require each trained facilitator to offer at least two 16-week Microclinic Programs to their communities before September 2016. Each program shall recruit at least 25 participants in Session 1-3 and retain at least 20 participants in Sessions 4-16.
 - b. Allocate all funds provided by MCI towards Microclinic Program expenses, including but not limited to staff time, program materials, healthy snacks, prizes, etc.

II. INTELLECTUAL PROPERTY: MCI has copyrighted content ("MCP Content") developed for the training of Microclinic Program ("MCP") facilitators in the area of chronic disease prevention and management. MCP Content includes, but is not limited to, the facilitator's curriculum, participant workbooks, training videos, recruitment and program management strategies, facilitation aids and tools, and other materials MCI has developed for the MCP. MCI grants the County permission to use the MCP Content for community educational purposes. Community educational purpose is defined as MCP facilitation to educate the communities served by the health departments. Licensee may not use the MCP Content except as expressly described in this agreement unless MCI provides prior consent.

III. COMMUNICATIONS: Each Party shall recognize the role of both Parties in the Project in all forms of communications, publications, or publicity regarding the projects under this MOU. Furthermore, each Party reserves the right to publish, present and make publicly available the results produced from the projects under this MOU.

IV. RELEASE AND COVENANT NOT TO SUE: County agrees not to sue MCI except for injuries or damages to persons or property resulting from willful acts or gross negligence of MCI.

V. TERM: This MOU shall commence on January 22, 2016 (the "Effective Date") and end on the first anniversary of the Effective Date. Commencing on the first anniversary of the Effective Date, and on each anniversary after, the term of this MOU shall be automatically extended for one year terms unless either party gives the other party not less than 15 days notice of the intention not to extend the MOU.

VI. TERMINATION: This Agreement may be terminated by mutual written agreement at any time or by 15 business days advance written notification by one Party to the other.

VII. ENTIRE AGREEMENT: This MOU is the entire agreement between the Parties with respect to the relationship contemplated by this MOU and supersedes any earlier agreement, written or oral, with respect to the subject matter of this MOU. This MOU may not be altered, modified, or amended except by written instrument signed by the parties hereto.

IN WITNESS WHEREOF, the Parties hereto have executed this MOU as of the Effective Date.

Name: Bill Brittain Title: Hamblen County Mayor

Name: Daniel Zoughbie Title: CEO, The Global Micro-Clinic Project

<u>Hamblen County, Tennessee</u> <u>Bid Tabulation - Servers</u>

Item(s) Being Bid:	Servers
Date Bids Opened:	1/4/2016
Finance Committee Review:	1/12/2016
Co. Commission Review:	1/21/2016

		Complete Bid Packet?	Exceptions	Payment	SERVER				SOFTWARE		ſ	TOTAL
Vendor	Vendor Address	If no, what is missing?	Taken?	Terms	Brand	Model	Item #	Price	Brand	Price		COST
CDW Government LLC	230 N. Milwaukee Avenue Vernon Hills, IL 60061	Yes	Yes	Net 30	Dell CTO PowerEdge	R730	2XE5-2620	\$ 6,733.59	As specified	\$ 614.64	\$	7,348.23
SOS Computers LLC, Technology Express	1700 Oak Hills Drive Kingston, TN 37763	Yes	No	Net 30	Dell PowerEdge	R730	n/a	\$ 7,499.00	As specified	Included	\$	7,499.00
JW Affinity IT	819 Pickens Industrial Drive Marietta, GA 30062	Yes	No	Net 30	Dell PowerEdge	R730	210ACXU	\$ 7,745.95	As specified	Included	\$	7,745.95
GovConnection, Inc.	732 Milford Road Merrimack, NH 03054	Yes	No	Net 30	Dell PowerEdge	R730	n/a	\$ 8,935.78	As specified	Included	\$	8,935.78
Longway Broadband Services	P.O. Box 20541 Knoxville, TN 37940	Yes	Yes	Co. Must Pay in Full Prior to Order	Dell PowerEdge	R730	TE3415- DELLCTO	\$ 5,555.99	As specified	\$ 775.99	\$	6,331.98
SHI International Corp.	290 Davidson Avenue Somerset, NJ 08873	<u>NOT Complete</u> No bid form submitted. Software not bid - only (1) license.	Yes	Net 30	Dell PowerEdge	R730	721253549	\$ 5,985.00	MS License Only	\$ 191.00	\$	6,176.00
CDI Computer Dealers, Inc.	130 South Town Centre Blvd. Markham, Ontario, L6G 1B8		Yes	Net 30	Dell **Refurbished**	R630	n/a	\$ 5,769.00	Not Bid	Not Bid	\$	5,769.00

Recommended Vendor:	CDW Government LLC
Bid Price:	\$7,348.23
Quantity to Purchase:	2
Total Purchase Price:	\$14,696.46



January 6, 2016

TO:	Michelle Woods
	Finance Director
FROM:	Karen Rich Rurchasing Manager

RE: Purchase of Guns from State of Tennessee Bid

During the FY 2015-2016 budget process, funds were appropriated for the Sheriff's Department to purchase new guns and gun accessories. The guns and related accessories are available for purchase off of the State of Tennessee bid from Craig's Firearm Supply, Inc. Per County Audit, the old weapons that the Sheriff's Department is currently using must be declared surplus before they can be traded in to the dealer for credit. County Audit also requires that the trade-in amount be appropriated into the budget. Following is a summary of the requested purchase:

Item	Quantity	Unit Cost	Total Cost
Glock 17 Gen4 w/ Accessories	75	\$ 409	\$ 30,675
Trade In: Glock 33 Gen2, 2 Mags/ea.	3	\$ -275	\$ -825
Trade In: Glock 32 Gen3, 3 Mags/ea.	56	\$ -252	\$ -14,112
Trade In: Glock 32 Gen4, 3 Mags/ea.	10	\$ -275	\$ -2,750
Total Purchase Price			\$ 12,988

The following actions are requested to facilitate the purchase:

- 1. Declare the weapons to be traded in surplus pending the purchase of new weapons from the State of Tennessee bid (Quantity: 69);
- 2. Appropriate the amount being credited from the trade-in of surplus weapons (\$17,687) into the appropriate revenue and expense accounts.

Items are normally declared surplus in the Public Services Committee. To simplify the facilitation of this transaction, it is requested that the Finance Committee declare the weapons surplus in this instance.

Thank you.

:kdr



OFFICE OF THE MAYOR

2016

Hamblen County Commission

#101

Month JANUARY

Fund

DEPT:

Year

SHERIFF'S DEPARTMENT

Account Number	Description	Increase	Increase
	APPROPRIATIONS:		
	SHERIFF'S DEPARTMENT		
44130.000	Sale of Materials and Supplies	17,687	
54110.716	Law Enforcement Equipment		17,68

Brief Descriptions of i	<u>ssue:</u>				*
To record trade in val	ue of guns that wi	ll be used to purcha	se new Glock 17 guns	•	
		0			

Signature: <u>Sulli Hannoul</u> Title: <u>Executión asistant</u> 1-6-16 Date:

For Finance Department Only: Reviewed by:	
Budget Amendment:	

Date: _____



Hamblen County Commission

#101

Month JANUARY Year

Fund

DEPT:

JUVENILE COURT

Account Number	Description	Increase	Decreas
	FUND BALANCE:		
34165.000	Reserved For Automation - Juvenile Court		60
	APPROPRIATIONS:		
	JUVENILE COURT		
53500.709	Data Processing Equipment	600	
		3	

2016

Brief Descriptions of issue:	15
To appropriate additional monies to purchase a Dell computer that will be recordings.	e used for Juvenile Court
no un la l	
Signature: Manallat	For Finance Department Only: Reviewed by:
Title: Acuit Quit Clerk	Budget Amendment:
Date: 1-6-15	Date:



Hamblen County Commission

Month JANUARY Year 2016

#101

Fund

DEPT:

LOCAL HEALTH CENTER

Account Number	Description	Increase	Increase
12000 4110 1 (411001	APPROPRIATIONS:		
	LOCAL HEALTH CENTER		
48140.000	Contracted Services	2,000	
55110.310	Contracts with Other Public Agencies		2,000

Brief Descriptions of issue:	
To record appropriations for grant received from Microclinic International.	

Signature: _____

Title : _____

Date: _____

For Finance Department Only: Reviewed by: _____

Budget Amendment:

Date:



OFFICE OF THE MAYOR

Hamblen County Commission

Month DECEMBER Year 2015

#116

Fund

DEPT:

SANITATION MANAGEMENT

Description	Increase	Decreas
FUND BALANCE:		
Committed for Public Health and Welfare		14,61
APPROPRIATIONS:		
SANITATION MANAGEMENT		
Laborers	12,525	
Social Security	777	
State Retirement	1,133	
Employer Medicare	182	
	FUND BALANCE: Committed for Public Health and Welfare APPROPRIATIONS: SANITATION MANAGEMENT Laborers Social Security State Retirement	FUND BALANCE: Image: Committee of Public Health and Welfare Committee for Public Health and Welfare Image: Committee of Public Health and Welfare APPROPRIATIONS: Image: Committee of Public Health and Welfare SANITATION MANAGEMENT Image: Committee of Public Health and Welfare Laborers 12,525 Social Security 777 State Retirement 1,133

Brief Descriptions of issue:	
Fo appropriate additional monies for the wage increase approved by	County Commission on
November 19, 2015 for the Sanitation workers.	
	h.
B. Atto	For Finance Department Only:
Signature:	Reviewed by:
Title: HAMBLEN G, ROAD SUPT.	Budget Amendment:
Date: $12 - 15 - 15$	Date:

Return to Committee Cover Page

L														
December	2015													
Permit	Date	Applicant	Туре	Address	Construction	Permit	SW	Plumbing	Mech.	Gas	Total	Tax Map	Group	Parcel
14-419	12/1/15	Durigon	house	1118 Elijah Martin Road 37891	\$70,000.00	\$2,106.00	\$100.00	\$75.00	\$15.00		\$2,296.00	020		034.09
14-420	12/2/15	Kielar	garage	125 Beck Lane 37711	\$38,000.00	\$400.00					\$400.00	021		002.00
14-421	12/3/15	Fox	SWMH	6028 Old Russellville Pike 37860	\$52,000.00	\$100.00					\$100.00	0191	С	014.01
14-422	12/7/15	Anderson	garage	3310 Boatmans Mtn Rd 37814	\$1,200.00	\$240.00					\$240.00	016		019.03
14-423	12/11/15	Whitmill	remodel	775 S. Bellwood Road 37814	\$25,000.00	\$400.00		\$25.00			\$425.00	048		061.03
14-424	12/17/15	Effinger	addition	7248 W. A J Hwy 37877	\$2,000.00	\$52.80					\$52.80	054		015.01
14-425	12/18/15	Carlyle	house	5136 Cameron Road 37814	\$220,000.00	\$1,105.60	\$100.00	\$95.00	\$20.00		\$1,320.60	039		057.07
14-426	12/22/15	Tooker	garage	5604 Long Creek Road 37813	\$7,000.00	\$216.00					\$216.00	062		021.05
14-427	12/28/15	Baxley	storage building	2761 Cherokee Drive 37814	\$2,000.00	\$100.00					\$100.00	024		081.00
	Total	8		Total:	\$417,200.00	\$4,720.40	\$200.00	\$195.00	\$35.00	\$0.00	\$5,150.40			
Running	Total	98			\$5,143,029.00	\$41,553.10	\$1,900.00	\$1,725.00	\$365.00	\$70.00	\$45,613.10			
												ETHRA	Monthly	YTD
					Total No.	Amount		Total				HOMES	0	0
				Copies and Miscellaneous		\$0.00		\$0.00	December					
				Re-Zoning Request		\$75.00		\$0.00	Grand					
				Variance Request	1	\$50.00		\$50.00	Total:		\$5,600.40			
				Plat Approval	2	\$150.00		\$300.00						
			3 lots or more	Land Disturbance/Development	1	\$100.00		\$100.00	2014-2015					
				Use on Review/Site Plan Review		\$50.00		\$0.00	Running					
				Refunds				\$0.00						
				Total Collected				\$450.00	Total:	1	\$47,863.10			
				Running Total Collected				\$2,250.00						

LAW OFFICES CAPPS, CANTWELL, CAPPS & BYRD P.O. Box 1897 1004 WEST FIRST NORTH STREET

MORRISTOWN, TENNESSEE 37816-1897



PAUL R. CAPPS (1922-2003)

CHRISTOPHER P. CAPPS DAVID S. BYRD TELEPHONE: (423) 586-3083 FACSIMILE: (423) 586-0513 WEBSITE: cccblaw.com E-MAIL: info@cccblaw.com

December 31, 2015

Mr. Bill Brittain, County Mayor Hamblen County Courthouse 511 West Second North Street Morristown, TN 37814

RE: INVOICES FOR LEGAL SERVICES RENDERED ON BEHALF OF HAMBLEN COUNTY, TENNESSEE - DECEMBER, 2015

Dear Bill:

Please find enclosed three (3) invoices representing legal services rendered on behalf of Hamblen County, Tennessee during the month of December, 2015.

As usual, one invoice covers our General/Miscellaneous File, one invoice covers a separate County department and one invoice covers pending litigation.

Please review these invoices, and if you have any questions, please do not hesitate to contact me.

With best regards, I remain,

Very truly yours,

istopher P. Copplalg

Christopher P. Capps

CPC/alg

Enclosures Causersiamy greeridocuments/Public folders/documents/Hamblen county/letters/2015/BRITTAIN,BILL(INVOICE)-12-31-15.DOCX

CAPPS, CANTWELL, CAPPS & BYRD

ATTORNEYS AT LAW

1004 WEST FIRST NORTH STREET MORRISTOWN, TN 37814 Phone: 423-586-3083 Fax: 423-586-0513

DATE: DECEMBER 31, 2015

INVOICE

TO:

FOR:

HAMBLEN COUNTY, TENNESSEE

HAMBLEN COUNTY, TENNESSEE – GENERAL/MISCELLANEOUS LEGAL SERVICES RENDERED (DECEMBER, 2015)

DESCRIPTION		AMOUNT
See attached invoice		
		î.
	TOTAL	\$660.00
LEN COL		
Heceived II JAN - 4 2016		
(王 Received) 1AN - 4 2016		
TAY OB'S OFF		

Make all checks payable to Capps, Cantwell, Capps & Byrd and REMIT TO: P.O. Box 1897, Morristown, TN 37816-1897. Payment is due within 30 days. Any accounts which remain unpaid after 30 day shall bear interest at the rate of 1 ½% per month.

Thank you for your business!

RE: HAMBLEN COUNTY, TENNESSEE - GENERAL/MISCELLANEOUS LEGAL SERVICES RENDERED – DECEMBER, 2015

		Hrs.
12/03/15	E-mail from Cindy Dibb re: 12/7 committee meeting	0.05
12/07/15	Committee meeting	0.60
12/08/15	E-mail from Michael Cogan re: Susan Carson; e-mail from Michelle Mun Coffey	nm re: 0.20
12/09/15	E-mail from Jennifer Schmidt re: <u>Cloak</u>	0.10
12/14/15	E-mails from and to Bill Brittain re: open records request; e-mail to Bill E and Eddie Ingram re: Southern Software	Brittain 0.30
12/15-16/15	Worked on open records question	0.50
12/17/15	Phone conference with Anne Butterworth re: open records question	0.50
12/21/15	E-mails from and to Bill Brittain re: MOU, review proposal; meeting with Brittain re: solid waste issue; talked with Eddie Ingram re: Southern Softw	h Bill ware 1.30
12/29/15	Call to Bill Brittain re: MOU; e-mail from Cindy Dibb re: MOU; e-mail fro Dibb re: 1/12 committee meeting	om Cindy 0.20
12/30/15	E-mail from and to Bill Brittain re: MOU: worked on MOU language; ca e-mail from Bill re: MicroClinic	all to Bill; 0.65

Legal Services Rendered (4.4 x \$150 =)

\$660.00 **TOTAL: \$660.00**

C:\Users\Amy GreenDocuments\Public Folders\Documents\Invoices\HamblenCo.15\December\General.docx

CAPPS, CANTWELL, CAPPS & BYRD

ATTORNEYS AT LAW

TO:

1004 WEST FIRST NORTH STREET MORRISTOWN, TN 37814 Phone: 423-586-3083 Fax: 423-586-0513

FOR:

HAMBLEN COUNTY ROAD DEPARTMENT

LEGAL SERVICES RENDERED (DECEMBER, 2015)

DESCRIPTION	AMOUNT
See attached invoice	
TOTAL	\$342.50

Make all checks payable to Capps, Cantwell, Capps & Byrd and REMIT TO: P.O. Box 1897, Morristown, TN 37816-1897. Payment is due within 30 days. Any accounts which remain unpaid after 30 day shall bear interest at the rate of 1 ½% per month.

Thank you for your business!



DATE: DECEMBER 31, 2015

RE: HAMBLEN COUNTY ROAD DEPARTMENT LEGAL SERVICES RENDERED - DECEMBER, 2015

12/04/15 Met with Barry Poole and Graham; prepared Deed of Easement

12/23/15 Phone conference with Barry Poole; phone conference with Gaston Cline; text to Barry

Legal services rendered (1.45 hrs. x \$150)		\$217.50
Deed of Easement		+125.00
	TOTAL:	\$342.50

C:\Users\Amy GreetDocumentsPublic FoldersDocuments\Invoices\HamblenCo.15\December\Road docx

CAPPS, CANTWELL, CAPPS & BYRD

ATTORNEYS AT LAW

1004 WEST FIRST NORTH STREET MORRISTOWN, TN 37814 Phone: 423-586-3083 Fax: 423-586-0513

Thank you for your business!

Payment is due within 30 days. Any accounts which remain unpaid after 30 day shall bear interest at the rate of 1 1/2% per month.

Make all checks payable to Capps, Cantwell, Capps & Byrd and REMIT TO: P.O. Box 1897, Morristown, TN 37816-1897.

TO:

HAMBLEN COUNTY, TENNESSEE

ESCO JARNAGIN VS. BILL BRITTAIN LEGAL SERVICES RENDERED (DECEMBER, 2015)

DESCRIPTION	AMOUNT
See attached invoice	
TOTAL	\$277.50

FOR:



DATE: DECEMBER 31, 2015

RE: ESCO R. JARNAGIN VS. BILL BRITTAIN (SALARY SUIT) LEGAL SERVICES RENDERED (DECEMBER, 2015)

		<u>Hrs.</u>
12/01/15	E-mail from Kevin Dean	0.10
12/02/15	E-mail from Greg Brown	0.10
12/04/15	Phone conference with Jeff Thompson; phone conference with Bill Brittain from Carolyn Parsons, Kevin Dean and Greg Brown re: teleconference	; e-mails 0.65
12/07/15	E-mails from Carolyn Parsons and Kevin Dean; e-mail to parties; conferent with Chancellor and attorneys	nce call 0.40
12/15/15	Received, reviewed invoice from Greg Brown; e-mail from Greg Brown	0.15
12/16/15	E-mail from Greg Brown	0.10
12/21/15	E-mails from Greg Brown and Bill Brittain re: discovery	0.05
12/22/15	E-mail from Bill Brittain re: discovery	0.10
12/30/15	E-mails to and from Greg Brown re: discovery; e-mail to Kevin Dean re: d	liscovery 0.15
12/31/15	E-mails from and to Kevin Dean re: discovery	0.05
Legal	Services Rendered (1.85 x \$150 =) \$277.5 TOTAL: \$277.5	

 $C: \label{eq:listic} C: \lab$

01/02/2015 01:27 4232891262 EDDIE DAVIS PAGE MONTHLY AUTOPSIES PENDING REPORT Hamblen County Coroner P.O. Box 1479 Morristown, Tennessee 37816-1479 Phone (423): Office/Home; 581-6229 Fax; 289-1262 Cell; 312-6322 Email: coroner@musfiber.com

January 1, 2016

Knox County Medical Examiner ATTN: Darinka Mileusnic-Polchan, M.D., M.E. Fax number: 865-215-8001

In an effort to keep all files current, the following Hamblen County Coroner/Medical Examiner's cases have not been closed pending receipt of the final autopsy report from you as of December 31, 2015. If your records do not match as listed below, please notify me as soon as possible.

<u>#</u>	<u>CASE#</u>	DATE ORDE	ERED NAME	<u>s, age</u>
1.	15331	10-06-15	Master	Alec Hubbard, 5 Months
2.	15382	11-16-15	Mrs.	Loron Mortensen, 46
з.	15383	11-17-15	Mrs.	Martha Fowler, 79
4.	15386	11-20-15	Mrs.	Mary Blasko, 72
5.	15402	12-02-15	Ms.	Jennifer Castrejon,35
6.	15407	12-06-15	Mr.	Brian Gerasimos, 51
7.	15418	12-12-15	Mr.	James Moser, 74

If I may provide any additional information or assistance please feel free to contact me at any time.

Sincerely Eddie R. Davis

Hamblen County Coroner

CC: Hamblen County Mayor & County Commission Hamblen County Medical Examiner



PAGE 02/06 EDDIE DAVIS 01/02/2016 01:27 4232891262 MONTHLY REPORT Hamblen County Coroner P.O. Box 1479 Morristown, Tennessee 37816-1479 Phones (423) Home 581-6229 Fax 289-1262 Cell 301-6322 January 1, 2016 Hamblen County Commission C/O Mr. Bill Brittain, County Mayor Hamblen County Court House Morristown, Tennessee 37814 Dear Commissioners: The following Coroner calls were investigated by me during the month of December along with being on call 24/7/365, recording/maintaining statistics, prepare reports, training, assisting, directing and reviewing each call, and the work of all Deputy Coroners and, serving as liaison between Medical Examiner and Pathologist; collecting, preparing and shipping toxicology specimens and reviewing/approving all cremation requests. NAME, AGE, HOME ADDRESS *1 CALL# CASE# DATE Betty Norton, 77, Knoxville, TN 1. 15403 12-03-15 Mrs. 2. 15405 12-04-15 Mrs. Iva Gibson, 85, 1141 Mountain Vista Drive John Owens, 89, 1000 Lakeshore Road 3. 15409 12-08-15 Mr. 4. 15411 12-09-15 Mr. George Shepard, 92, 6012 Old Russellville Pike 5. 15414 12-10-15 Mrs. Charlotte Neighbors, 95, 336 Beach Street 6. 15419 12-13-15 Mr. Mr. Roy Vanyo, 69, Newport, TN 7. 15422 12-13-15 Mr. Isaac Wilson, 94, 5818 North Second Street Shield Cross, 77, 752 Barbara Drive 9. 15423 12-14-15 Mr. Ella Cutshaw, 74, 593 Wanda Drive 10. 15425 12-15-15 Mrs. Mary Roberts, 78, 3414 Old Kentucky Road 11. 15426 12-16-15 Mrs. 12. 15427 12-17-15 Mrs. Mary Matney, 63, 918 Scenic Drive 13. 15428 12-18-15 Ms. June Johnson, 75, 1318 Hugh Drive 14. 15433 12-26-15 Mr. David Seals, 67, 523 Cain Avenue 15. 15434 12-27-15 Ms. Marsha Irwin, 64, 1294 Witt Road

If I may <u>ever</u> provide any additional information or assistance, please feel free to <u>contact me at any time</u> on my cell phone 423-312-6322.

Eddie R. Davis Hamblen County Coroner CC: Hamblen County Medical Examiner

- * Indicates Autopsy Performed
- *1 All home addresses are Hamblen County unless otherwise stated. & Toxicology Samples Collected by Coroner's Office and sent to:

AIT Laboratories, Indianapolis, IN

PAGE 03/06 EDDIE DAVIS 01/02/2016 01:27 4232891262 MONTHLY REPORT Hamblen County Deputy Coroner 7763 Melanie Circle Talbott, Tennessee 37877 Phone: 423-586-6310 January 1, 2015 Hamblen County Commission C/O Mr. Bill Brittain, County Mayor Hamblen County Court House Morristown, Tennessee 37814 Dear Commissioners: The following Coroner calls were answered by me during the month of December. CALL# CASE# DATE NAME, AGE, HOME ADDRESS *1 15404 12-03-15 Mrs. Kathryn Gardner, 56, 6701 Hunter Road 1. James Alvis, 69, 540 Redwood Street 2. 15408 12-07-15 Mr. 3. &15412 12-10-15 Ms. Kennathalee Jones, 55, 884 Fletcher Road 4. &15417 12-12-15 Mr. Doyle McDaniel, 46, 420 Hedrick Street James Moser, 74, 3304 West Andrew Johnson Highway 5. *15418 12-12-15 Mr. Lora Harshbarger, 56, 1806 Wagonwheel Drive 15420 12-14-15 Ms. 6. 7. 15421 12-15-15 Mrs. Norma Coffey, 62, Bean Station, TN Sharon Thurman, 67, 933 West Second North Street 15424 12-17-15 Ms. 8. 9. 15430 12-21-15 Mrs. Angelia Black, 40, Newport, TN 10. 15439 12-29-15 Mr. Adam Weigel, 39, 596 Marie Street 11. 15440 12-30-15 Mr. Michael Roach, 68, Bean Station, TN I certify that I attended to the cases listed above. I request the allocated fees of \$40.00 per call: 11 Calls X \$40. = \$440.00 Sincerely, SIGNATURE ON FILE Jimmy Peoples Deputy Coroner erd/jp CC: Hamblen County Medical Examiner × Indicates Autopsy Preformed *1 All home addresses are Hamblen County unless otherwise stated. & Toxicology Samples Sent to AIT Laboratories, Indianapolis, IN

41

EDDIE DAVIS PAGE 04/05 01/02/2016 01:27 4232891262 MONTHLY REPORT Hamblen County Deputy Coroner 1943 Warrensburg Road Whiteburg, Tennessee 37891 Phone: 423-736-3961 January 1, 2015 Hamblen County Commission C/O Mr. Bill Brittain, County Mayor Hamblen County Court House Morristown, Tennessee 37814 Dear Commissioners: The following Coroner calls were answered by me during the month ϕf December. NAME, AGE, HOME ADDRESS *1 CALL# CASE# DATE Brian Gerasimos, 51 2129 Frank Hodge Road *15407 12-06-15 Mr. 1. James Cross, 69, 888 Fulton Road 15413 12-10-15 Mr. 2. Isaac Kenner, 87, Rogersville, TN 15429 12-21-15 Mr. 3. Willie Hicks, 63, 213 East Third North Street 15435 12-27-15 Mr. 4. Randal Diamond, 58, 3451 Wendy Street 5. 15436 12-27-15 Mr. 6. 15438 12-29-15 Mr. Oakie Hatfield, 76, 1032 Carmichael Street I certify that I attended to the cases listed above. I request the allocated fees of \$40.00 per call: 6 Calls X \$40. = \$240.00Sincerely, SIGNATURE OF FILE Paul Baldy Deputy Coroner erd/wbl CC: Hamblen County Medical Examiner * Indicates Autopsy Preformed *1 All home addresses are Hamblen County unless otherwise stated. & Toxicology Samples Gathered and Sent to AIT Laboratories, Indianapolis, IN

PAGE 05/06 EDDIE DAVIS 01/02/2016 01:27 4232891262 MONTHLY REPORT Hamblen County Deputy Coroner 1925 Deer Ridge Drive Morristown, Tennessee 37813 Phone: 423-586-2524 January 1, 2016 Hamblen County Commission C/O Mr. Bill Brittain, County Mayor Hamblen County Court House Morristown, Tennessee 37814 Dear Commissioners: The following Coroner calls were answered by me during the month of December. CALL# CASE# DATE NAME, AGE, HOME ADDRESS *1 1. *15402 12-02-15 Jennifer Castrejon, 35, 3208 Holiday Drive Ms. 2. 15406 12-04-15 Mr. Hubert Tart, Jr, 87, 2121 Walters Drive 3. 15410 12-08-15 Mr. Stephen Vermilyea, 61, 1870 Dover Road 4. 15416 12-11-15 Mr. William Gideon, 65, 3428 Boatman Mountain Road Lena Hillman, 66, 5001 Stuffle Road 5. 15431 12-24-15 Mrs. 6. 15432 12-25-15 Ms. Reba Dodson, 53, Church Hill, TN Gene Bullington, 71, 6921 East Andrew Johnson HY 7. 15437 12-28-15 Mr. I certify that I attended to the cases listed above. I request the allocated fees of \$40.00 per call: 7 Calls X \$40. = \$280.00Sincerely, SIGNATURE ON FILE Todd Giles Deputy Coroner erd/jp CC: Hamblen County Medical Examiner Indicates Autopsy Preformed * *1 All home addresses are Hamblen County unless otherwise stated. Toxicology Samples Sent to AIT Laboratories, Indianapolis, IN &

43

01/02/2016 01:27 4232891262 EDDIE DAVIS PAGE 06/06 MONTHLY REPORT Hamblen County Deputy Coroner Post Office Box 577 Russellville, Tennessee 37860-0577 Phone: 423-585-7117 January 1, 2016 Hamblen County Commission C/O Mr. Bill Brittain, County Mayor Hamblen County Court House Morristown, Tennessee 37814 Dear Commissioners: The following Coroner calls were answered by me during the month of December. CALL# CASE# DATE NAME, AGE, HOME ADDRESS *1 15415 12-11-15 Mr. Jack Moore, 53, 300 West Croxdale Road 1. I certify that I attended to the cases listed above. I request the allocated fees of \$40.00 per call: 1 Calls X \$40. = \$40.00 Sincerely, SIGNATURE ON FILE J.R. Thompson, Jr. Deputy Coroner erd/wbl CC: Hamblen County Medical Examiner * Indicates Autopsy Preformed *1 All home addresses are Hamblen County unless otherwise stated. & Toxicology Samples Gathered and Sent to AIT Laboratories, Indianapolis, IN

44

Return to Committee Cover Page



January 6, 2016

TO:	Michelle Woods
	Finance Director

FROM: Karen Rich Purchasing Manager

RE: Purchase of Vehicles from State of Tennessee Bid

During the FY 2015-2016 budget process, funds were appropriated for the Sheriff's Department to purchase seven (7) vehicles in accordance with the Hamblen County Government Fleet Management Plan. The Sheriff's Department desires to only purchase six (6) vehicles this fiscal year and use the remaining funds to purchase ammunition for training purposes. The six (6) new vehicles will include one (1) police pursuit sedan and five (5) police pursuit trucks, which will be purchased from the State of Tennessee bid.

This memo is for informational purposes and will be placed in the January 2016 Finance Committee packets as an item of information to be presented to the County Commission for approval on the January 2016 Consent Calendar.

Thank you.

:kdr

511 West Second North Street • Morristown, TN 37814 • office. 423.586.1931 • fax. 423.586.4699 www.HamblenCountyTN.gov • email. bbrittain@co.hamblen.tn.us

45



Report of Budget amendments approved by County Mayor during the month of December

Month DECEMBER Year 2015

Fund #101 DEPT: COUNTY CLERK'S OFFICE

Account Number	Description	Increase	Decrease
	COUNTY CLERK'S OFFICE		
52500.508	Premiums on Corporate Surety Bonds	235	
52500.355	Travel		23
		235	

Brief Descriptions of issue:	
No New Monies	
To reclassify appropriations for the County Clerk's (Penny Petty) bond effectiv	e 11.19.15 through 8.31.16.
Requesting Department	
and Sold	
Signature Signature	
Title: (ount, Clerk	
12/12/16	
Date:	
Approval by County Mayor	
B.O. Kultain	
Signature:	For Finance Department Only:
Title: County MAyor	Reviewed by: mw
17-17-15	Budget Amendment 101-016
Date:	



Report of Budget amendments approved by County Mayor during the month of December

Month DECEMBER Year 2015

Account Number	Description	Increase	Decrease
	DRUG COURT		
53330.320	Dues and Memberships	155	
53330.463	Testing		15
	đ		

Brief Descriptions of issue:	
No New Monies.	
To reclassify appropriations for the Citizen Tribune subscriptio	n

Requesting	Department
Signature:	Daiban Hrt
Title :	Director
Date:	12/7/2015
Approval b	y County Mayor
Signature:	-Bill Buttaen
Title :	County Mayoe
Date:	12-7-2015

	For Finance Department Only:
50	Reviewed by: <u>mw</u>

Budget Amendment 101-013



Report of Budget amendments approved by County Mayor during the month of December

Month DECEMBER Year 2015

#101 DEPT: EMPLOYEE BENEFITS Fund Increase Decrease Description Account Number EMPLOYEE BENEFITS 5,943 58600.517 Surcharge 5,943 58600.515 Liability Claims 5 941 5,943

Brief Descriptions of issue:	
No New Monies.	
To reclassify appropriations for the Transitional Reinsurance contribution.	

Requesting	Department
------------	------------

Signature:	Michelle Wood
Title :	Finance Director
Date:	12.2.2015
Approval b	y County Mayor
Signature:	Bill Buttain
Title :	County Mayor :
Date:	12-2-2015

For Finance I	Department Only:
Reviewed by:	Mw Mw
Budget Amen	idment 101-012



Report of Budget amendments approved by County Mayor during the month of December

Month DECEMBER Year 2015

Fund #101

DEPT: PROPERTY ASSESSOR'S OFFICE

Account Number	Description	Increase	Decrease
	PROPERTY ASSESSOR'S OFFICE		
52300.508	Premiums on Corporate Surety Bonds	105	
52300.317	Data Processing Services		10

Brief Descriptions of issue: No New Monies.	= 3
No New Monies.	
To reclassify appropriations for the Property Assessor's bond	(Keith Ely) for 09.01.15 through 8.31.16.
3	

Requesting	Department P DA
Signature:	Je Kettle Chy
Title :	Assessor of Property
Date:	12-17-15
Approval by	County Mayor
Signature:	Dell Bullton
Title :	County Mayor
Date:	12-17-15

For Finance D	epartment Only:
Reviewed by:	mw
Budget Amen	dment 101-015



Report of Budget amendments approved by County Mayor during the month of December

Month DECEMBER Year 2015

Fund #101 DEPT: PARKS AND FAIR BOARDS

Account Number	Description	Increase	Decrease
	PARKS AND FAIR BOARDS		
56700.399	Other Contracted Services	2,450	
56700.791	Other Construction		2,450
		2,450	2

Brief Descriptions of issue:	
To reclassify appropriations for security services at Cherokee Park for December 1, 201	5 through June 30, 2016.
Requesting Department	
Signature:	
Title:faith_///gr	
Date: $12/12/15^{-1}$	
Approval by County Mayor	
Signature:	For Finance Department Only:
Title:	Reviewed by: <u>MCC</u> Budget Amendment <u>101-017</u>
Date: $12/12/2015$	Budget Amendment

34



Report of Budget amendments approved by County Mayor during the month of December

Month DECEMBER Year 2015

Account Number	Description	Increase	Decrease
	VETERANS' SERVICES		
58300.435	Office Supplies	250	
58300.355	Travel		25
		_	

Brief Descriptions of issue:	
No New Monies.	
To reclassify appropriations for additional office supplies.	

Requesting	Department
Signature:	M. S. Wme
Title :	CVSO
Date:	12-9-15
Approval by	County Mayor
Signature:	Bill Duttain
Title :	County Mayor
Date:	12-9-2015

For Finance	Depart	ment Only:	
For Finance Reviewed by	m	\mathcal{O}_{-}	
Budget Ame	ndmen	101-01	4



Report of Budget amendments approved by County Mayor during the month of December

Month DECE	MBER Year 2015		
Fund	DEPT: SANITATION MANAGEMEN	т	
Account Numb	er Description	Increase	Decrease
	SANITATION MANAGEMENT		
55710.513	Worker's Compensation Insurance	1,000	
55710.515	Liability Claims		1,000
-			
		1,000	1,000

rief Descriptions of issue:	
rief Descriptions of issue: o New Monies.	
o reclassify appropriations for worker's compensation insurance.	

Requesting Deparquent Signature: SUPT. Co. KOAD Title : 3 12-Date: Approval by County Mayor

Signature: Title : 70 2 Date:

For Finance D	epartment Only:
Reviewed by:	mw
Budget Ameno	iment 116-00



Report of Budget amendments approved by County Mayor during the month of December

Month DECEMBER Year 2015

 Fund
 #131
 DEPT: ADMINISTRATION

 Account Number
 Description
 Increase
 Decrease

 ADMINISTRATION
 1
 1
 1

 61000.508
 Premiums on Corporate Surety Bonds
 210
 210

 61000.599
 Other Charges
 210
 210

 1
 1
 1
 1
 1

 1
 1
 1
 1
 1

 1
 1
 1
 1
 1

 1
 1
 1
 1
 1

 1
 1
 1
 1
 1

 1
 1
 1
 1
 1

 1
 1
 1
 1
 1

 1
 1
 1
 1
 1

 1
 1
 1
 1
 1

 1
 1
 1
 1
 1
 1

 1
 1
 1
 1
 1
 1

 1
 1
 1
 1
 1
 1

 1
 1
 1
 1
 1
 1

 1
 1
 <td

<u>Brief Descriptions of issue:</u> No New Monies.	
To reclassify appropriations for	the Road Superintendant's (Barry Poole) bond effective 09.01.15 through 8.31.16.

Requesting	Department Ca
Signature:	Houry D. Toole
Title :	HAMBLEN CO. ROAD SUPT.
Date:	12-21-15
Approval by	County Mayor
Signature:	Jell Buttaen
Title :	County Mayor
Date:	12-21-15

For Finance Department Only:	
Reviewed by: MW	
Budget Amendment	

į,



Report of Budget amendments approved by County Mayor during the month of December

Month DECEMBER Year 2015

Fund #131 DEPT: EMPLOYEE BENEFITS

Account Number	Description	Increase	Decrease
	EMPLOYEE BENEFITS		
66000,515	Liability Claims	1,500	
66000.513	Worker's Compensation Insurance		1,500
	1		
		1,500	1,5

Brief Descriptions of issue:		
To reclassify appropriations due to an	increase in liability claims.	
		(T

Requesting	Department CA
Signature:	Harry J. Tort
Title :	HAMBLEN CO. ROAD SUPT.
Date:	12-21-15
Approval by	County Mayor
Signature:	Bill Duttaen
Title :	County Mayor
Date:	12-21-15'

For Finance Department Only:	
Reviewed by:	
Budget Amendment	

Hamblen County Government **PUBLIC SERVICES COMMITTEE**

Tuesday, January 12, 2016 Immediately Following Adjournment of Finance Committee Hamblen County Courthouse – 3rd Floor Large Courtroom

AGENDA

- 1. Call to Order Chairman Howard Shipley
- 2. Visitors Wishing to Address the Committee Chairman Howard Shipley (Visitors will be allotted 5 minutes to speak)
- 3. Old Business Chairman Howard Shipley a. None
- 4. New Business Chairman Howard Shipley
 - a. RFQ Real Estate Agent Services County Mayor Bill Brittain
 - b. Mall Office Lease County Mayor Bill Brittain
 - c. Items to Surplus
 - i. EMA 2004 Ford Explorer VIN#1FMZU72K74UB86858
 - d. Approval of Hamblen County Road List Road Superintendent Barry Poole
 - e. Rezoning Resolutions Planning and Zoning Dept. Manager Tina Whitaker
 - Resolution 16-01 to amend the zoning map of Hamblen County Tennessee, by rezoning District 05, Tax Map 050A, Group B, Control Map 049D, Parcel 021.00, Pine Brooke Road, Morristown, TN 37813 from R-1 to A-1
 - Resolution 16-02 to amend the zoning map of Hamblen County Tennessee, by rezoning District 04, Tax Map 051, Parcels 029.00, Pt. of 023.00 and Pt. of 028.00, 2258 Springvale Road, Morristown, TN 37813 from A-1 to C-1

5. Items of Interest (No Action Necessary) – Chairman Howard Shipley a. Comcast – Letter regarding Price Changes

6. Adjournment - Chairman Howard Shipley

TENNESSEE Hamblen County PUBLIC SERVICES COMMITTEE

Howard Shipley Chairman

Tim Goins Vice-Chairman

Rick Eldridge Ex-Officio

Larry Carter Member

Hubert Davis Member

Randy DeBord Member

Stancil Ford Member

Joe Huntsman, Sr. Member

> John Smyth Member

Johnny Walker Member Hamblen County Government Request for Qualifications/Proposals

REAL ESTATE AGENT SERVICES

Office of the Hamblen County Mayor

Attn: Karen Rich, Purchasing Manager 511 West Second North Street Morristown, Tennessee 37814 Office: (423) 586-1931 Fax: (423) 585-4699 Email: <u>krich@co.hamblen.tn.us</u>

February 1, 2016

Hamblen County Government

REAL ESTATE AGENT SERVICES

	Page(s)
Introduction	3
Vendor Information	4
General Instructions	5
Timeline and Important Dates	7
Specification Compliance	8
Project Overview	9
Scope of Services/Description of Project	10
Statement of Qualifications	11
Communication with Hamblen County during RFQ/RFP Process	12
Selection Criteria	13
Proposal Award	13
Conflict of Interest Statement	14

REAL ESTATE AGENT SERVICES Responses due February 29, 2016

INTRODUCTION

Hamblen County Government is requesting qualifications for licensed real estate agents to provide specified professional services for anticipated real estate transactions in connection with the Hamblen County Jail and Criminal Justice Center Project and office space leases.

Submission of proposal must be clearly marked on the front of the SEALED qualifications/ proposal package:

"REAL ESTATE AGENT SERVICES"

Sealed Qualifications/Proposals must be delivered to the Hamblen County Mayor's Office, 511 West Second North Street, Morristown, Tennessee 37814 via the following methods:

- U.S. Postal Service
- Private Carrier Service, (i.e., FedEx, UPS)
- In Person

Sealed Qualifications/Proposals must be received in the Hamblen County Mayor's Office by no later than 2 p.m. on February 29, 2016. Late proposals will not be considered.

The Request for Qualifications/Proposals must be submitted as follows:

- (1) original, unbound document signed in BLUE ink
- (1) exact copy of the original document submitted via electronic media (i.e., compact disk, flash drive). The electronic media copy must be saved as one complete document in Adobe PDF format.

Please review the following documents carefully. Proposers will have an opportunity to submit questions regarding this Request for Qualifications/Proposals. Questions must be submitted via email to <u>krich@co.hamblen.tn.us</u> no later than February 12, 2016. Responses to the questions will be posted to the Hamblen County Government webpage at <u>http://www.hamblencountytn.gov</u>, Bids/RFPs Section, by 4 p.m. on February 19, 2016.

Each page included in this Request for Qualifications/Proposals must be completed in its entirety. The Proposer shall initial the completion of each page in the space provided.

REAL ESTATE AGENT SERVICES Proposals Due By: February 29, 2016 at 2:00 p.m.

VENDOR INFORMATION

Company Name:	
Contact Person:	
Contact Person Title:	
Federal Tax ID #:	
Street Address:	
Street Address:	
City, State, Zip	
Telephone Number:	
Fax Number:	
Email of Contact Person:	
Authorized Signature (blue ink):	
Date of Signature:	

GENERAL INSTRUCTIONS

1. All proposals shall be submitted sealed, plainly marked **"REAL ESTATE AGENT SERVICES"** to the Hamblen County Mayor's Office at the following:

Hamblen County Mayor's Office Attn: Karen Rich, Purchasing Manager 511 West Second North Street Morristown, TN 37814

- Prospective proposers will have an opportunity to submit questions regarding this Request for Qualifications/Proposals. Questions must be submitted via email to <u>krich@co.hamblen.tn.us</u> no later than February 12, 2016. Responses to the questions will be posted to the Hamblen County Government webpage at <u>http://www.hamblencountytn.gov</u>, RFQ/RFPs Section, by 4 p.m. on February 19, 2016.
- 3. Proposals and amendments thereto, if received by the Hamblen County Mayor's Office after the date and time specified for opening, will not be considered. It will be the responsibility of the Proposer to see that the Proposer's proposal is received by the Hamblen County Mayor's Office by the specified time and date. There will be no exceptions. Date of postmark will not be considered. Telephone, facsimile, electronic, and verbal proposals will not be accepted. Prices or changes shown on the outside of an envelope or package will not be acceptable.
- 4. Hamblen County reserves the right to: award by item, groups of items, or total proposal; to reject any and/or all proposals in whole or in part, and to waive any informality if it is determined to be in the best interest of Hamblen County.
- 5. All proposals must be signed by an authorized, responsible officer or employee having the authority to enter into contracts. Obligations assumed by such signature must be fulfilled.
- 6. If you choose to not respond to this Request for Qualifications/Proposals, advise Hamblen County of your intent and state the reason. Failure to do so may risk removal of your name from our mailing list.
- 7. Direct contact with County Departments other than authorized Hamblen County Mayor's Office representatives on the subject of this RFQ/RFP is expressly forbidden except with the foreknowledge and permission of the Hamblen County Mayor's Office.
- 8. Non-Discrimination During the performance of this contract, the contractor agrees as follows: he/she will not discriminate against any employees or applicants for employment because of race religion, color, sex, national origin, age disability or any other basis prohibited by state law relating to discrimination in employment, except where one or more of these are a bona fide occupational qualification reasonably necessary to the normal operations of the contractor. The contractor agrees to post in conspicuous places available to employees and applicants for employment, notices

GENERAL INSTRUCTIONS, continued

setting forth the provisions of this non-discrimination clause. During the performance of this contract, the contactor agrees to provide a drug free workplace.

- 9. Proposers have the right to request withdrawal of their proposals from consideration due to error by giving notice not later than two (2) days after proposals are publically opened.
- 10. The original, unbound proposal, which has been signed in BLUE INK, shall be considered the official copy of the RFQ/RFP by Hamblen County.
- 11. In the event that it becomes necessary to revise any part of this RFQ/RFP, written addenda will be issued. Any and all addenda will be numbered in sequence, dated as of the date of issue, and sent via fax or email to all prospective proposers. The proposer shall acknowledge receipt of each addendum by signing in the space provided on the issued addendum and by submitting all addenda with their proposal.
- 12. One (1) original, unbound hard copy and one (1) electronic version (formatted according to previously mentioned standards) are due no later than the date indicated as the closing date of this RFQ/RFP.

TIMELINE AND IMPORTANT DATES (subject to change)

Event	Date	Time (if applicable)
Release RFQ/RFP	February 1, 2016	4 p.m.
RFQ/RFP Question Deadline	February 12, 2016	4 p.m.
Posting of Responses to RFQ/RFP Questions	February 19, 2016	4 p.m.
Deadline for RFQ/RFP to be submitted to Hamblen County Mayor's Office	February 29, 2016	2 p.m.
Recommendation to Hamblen County Legislative Body Finance Committee	March 14, 2016	11:30 a.m.
Award by Hamblen County Legislative Body	March 24, 2016	5:00 p.m.
Contract Start Date	April 1, 2016	

SPECIFICATION COMPLIANCE

Proposers shall note in the space provided below any exceptions or deviations in any way from the minimum standards of any section of this RFQ/RFP. Proposals should provide complete detail of exceptions or deviations.

Proposal Exceptions

Item	Description of Exception		

By signing below, proposer acknowledges any submittal to be in full compliance with all aspects of each section of this RFQ/RFP not noted above. The undersigned hereby declares that no person or party other than the undersigned has any interest whatsoever in this proposal, that it is without any connection or collusion with any person or persons making or having made any proposal for the same work and without any previous understanding with such person or persons as to relative prices, obviating competition, and that it is made in good faith.

Company

Representative Name/Title

Signature (blue ink)

REAL ESTATE AGENT SERVICES Proposals Due By: February 29, 2016

PROJECT OVERVIEW

Hamblen County Government is requesting qualifications for licensed real estate agents to provide specified professional services for anticipated real estate transactions in connection with the Hamblen County Jail and Criminal Justice Center Project and possibly the leasing of other office space off the Courthouse and Justice Center complexes. The proposed scope of services is described herein.

Project Overview:

- 1. Hamblen County is located in eastern Tennessee, east of Knox County. The cities/towns of Morristown, Alpha, Russellville, Talbott, and Whitesburg are located within Hamblen County. According to the 2010 U.S. Census, 62,544 citizens reside within the county.
- 2. The original Hamblen County Jail and Justice Center was constructed in 1979 and was expanded in 2005 and 2008.
- 3. The facility does not currently meet the needs of the justice system and the County Commission is considering options to provide adequate jail, courtroom and office spaces needed for the criminal justice system.
- 4. One of the decisions the County Commission must make is whether to expand the existing facility on adjacent property that the County owns and does NOT own, or purchase property elsewhere in the County to build a jail/justice center facility.
- 5. Hamblen County owns several pieces of property surrounding the Justice Center but NOT all the adjacent properties. The County does NOT own any property outside of the Justice Center campus that is considered large enough to support a new jail/justice center.
- 6. Hamblen County also has a need for more office and storage space within the Courthouse and Justice Center complexes that could possibly lead to the purchase of adjacent properties or the leasing of space.
- 7. Hamblen County is also currently looking to relocate its satellite office in the College Square Mall. The County is currently in negotiations with the mall owner, CBL & Associates, about leasing another space in the mall; therefore, relocating the mall office may not be part the projects covered by this contract.

SCOPE OF SERVICES/DESCRIPTION OF PROJECT

Hamblen County Government is seeking professional real estate broker services needed to purchase and/or lease property that would meet the needs of its criminal justice system, and possibly lease space for other county departments. The proposed scope of services includes:

- 1. Assist the County Mayor and the County Commission with the search for prospective sites for the location/expansion of a jail/justice center.
- 2. Assist the County Mayor and the County Commission with the negotiation for the purchase of property for the expansion of the existing justice center and/or a new jail/justice center complex.
- 3. Assist the County Mayor with the negotiation for the lease of commercial property to supply additional office/storage space for county government.
- 4. The term of the contract will be two (2) years beginning April 1, 2016.
- 5. The County and successful firm awarded the contract will enter into a mutual contract and this RFQ/RFP will become part of the contract. Include the company's sample contract with your proposal for Hamblen County's consideration. The County reserves the right to negotiate terms and conditions of any contract with the proposed vendor.

STATEMENT OF QUALIFICATIONS

Please provide in your response to this RFQ the following information. For ease of review, submit your qualifications in the following form and order and please limit it to no more than twenty (20) pages:

- 1. Submit a copy of your real estate broker's license and the other certifications you have earned.
 - a. The successful proposer must hold a real estate broker's license from the State of Tennessee.
 - b. Other designations and certifications that are not required but preferred:
 - i. Certified Commercial Investment Member (CCIM)
 - ii. Certified Commercial Real Estate Advisor (CCREA)
- 2. The proposal must include an organizational chart <u>identifying the team that will be</u> <u>assigned to the project</u> and outlining the individual and/or group experience and abilities of that specific team. Submit resumes of key personnel that will be assigned to the project.
- 3. List the location of your primary office.
- 4. List the professional organizations of which you are a member.
- 5. List the percentage of your business over the past five (5) years that involved commercial property.
- 6. Describe your methodology used to determine whether a property meets the needs of your client and how the purchase/lease amount is negotiated.
- 7. Provide the names, addresses and contact information for at least five (5) clients you have represented during the past five (5) years.
- 8. Explain how your fee for services would be calculated and who would be responsible for paying it.
- 9. A signed and notarized copy of the Conflict of Interest Statement must be submitted with your proposal.
- 10. Include the company's sample contract with your proposal for Hamblen County's consideration
- 11. Proposer must be willing to provide a Certificate of Insurance with Hamblen County named as additional insured.

COMMUNICATION WITH HAMBLEN COUNTY DURING QUALIFICATION/PROPOSAL PROCESS

All sealed qualification proposals shall be in writing and submitted to:

Hamblen County Mayor's Office Attn: Karen Rich, Purchasing Manager 511 West Second North Street Morristown, TN 37814 Email: <u>krich@co.hamblen.tn.us</u>

Scope of work/services, specifications and requirements for this program may be reviewed at: <u>www.hamblencountytn.gov</u> or by contacting Purchasing Manager, Karen Rich at <u>krich@co.hamblen.tn.us</u> or phone 423-586-1931.

SELECTION CRITERIA

Item	Point Value
Statement of Qualifications	30 points maximum
Professional Certifications	
Experience with Commercial Real Estate	
Company Methodology	30 points maximum
• Demonstrate how the proposer meets the needs of its clients	
List of Completed Projects	30 points maximum
• A summary of the firms' relevant experience during the past five (5)	
years.	
Client Reference Feedback	
Presentation	10 points maximum
• Qualified proposers may be invited to make formal presentations to	
the County Commission. Scoring will be based on presentation and	
information provided to the team.	
TOTAL Points Available	100

PROPOSAL AWARD

Proposals will be received until 2 p.m. February 29, 2016. The proposals will then be given to the Hamblen County Commission's Building and Grounds Committee. This committee will evaluate the responses and make a recommendation to the full county commission for consideration for the contract award.

OFFICE OF THE HAMBLEN COUNTY MAYOR COMPANY/CONTRACTOR AFFIDAVIT FORM

Conflict of Interest Statement

THE AFFIANT STATES TO HAMBLEN COUNTY, TENNESSEE:

I (WE) HEREBY CERTIFY THAT IF THE CONTRACT IS AWARDED TO OUR FIRM THAT NO MEMBER OR MEMBERS OF THE GOVERNING BODY, ELECTED OFFICIAL OR OFFICIALS, EMPLOYEE OR EMPLOYEES OF SAID HAMBLEN COUNTY, TENNESSEE, OR ANY PERSON REPRESENTING OR PURPORTING TO REPRESENT HAMBLEN COUNTY, TENNESSEE, OR ANY FAMILY MEMBER INCLUDING SPOUSE, PARENTS, CHILDREN OF SAID GROUP, HAS RECEIVED OR HAS BEEN PROMISED, DIRECTLY, OR INDIRECTLY, ANY FINANCIAL BENEFIT, BY WAY OF FEE, COMMISSION, FINDER'S FEES OR ANY OTHER FINANCIAL BENEFIT ON ACCOUNT OF THE ACT OF AWARDING AND/OR EXECUTING THE CONTRACT.

THE UNDERSIGNED HEREBY CERTIFIES THAT HE/SHE HAS FULL AUTHORITY TO BIND THE COMPANY AND THAT HE/SHE HAS PERSONALLY REVIEWED THE INFORMATION CONTAINED IN THIS REQUEST FOR PROPOSAL (RFQ/RFP), INCLUDING ALL ATTACHMENTS, ENCLOSURES, APPENDICES, ETC AND DO HEREBY ATTEST TO THE ACCURACY OF ALL INFORMATION CONTAINED IN THIS RFQ/RFP, INCLUDING ALL ATTACHMENTS, ENCLOSURES, EXHIBITS, ETC.

THE UNDERSIGNED ACKNOWLEDGES THAT ANY MISREPRESENTATION WILL RESULT IN IMMEDIATE DISQUALIFICATION FROM ANY CONTRACT CONSIDERATION.

THE UNDERSIGNED FURTHER RECOGNIZES THAT THE HAMBLEN COUNTY COMMISSION HAS THE RIGHT TO MAKE THE CONTRACT AWARD FOR ANY REASON CONSIDERED IN THE BEST INTEREST OF HAMBLEN COUNTY.

This certification shall be included with the RFQ/RFP. Failure of this properly executed document to be included with the bid shall render the bid as incomplete and void.

COMPANY NAME

NAME (PRINT) _____ PHONE _____

TITLE FAX

DATE SIGNATURE

(TO BE COMPLETED BY NOTARY)

STATE OF:

COUNTY OF:

Before me personally appeared ______, with whom I am personally acquainted (or proved to me on the basis of satisfactory evidence), and who acknowledged that such person executed the foregoing for the purposes therein contained.

Witness my hand and seal at office this day of _____, 20

_____Notary Public



Morristown-Hamblen Emergency Management Agency Hamblen County Courthouse 511 West Second North Street Morristown, Tennessee 37814 (423) 581-6225 cbell@co.hamblen.tn.us

MEMORANDUM

TO:	Michelle Woods, County Finance Director
FROM:	Chris Bell, Director
DATE:	1 December 2015
RE:	Surplus 2004 Ford Explorer
CC:	Bill Brittain

Morristown-Hamblen Emergency Management Agency has a 2004 Ford Explorer, VIN# 1FMZU72K74UB86858, that EMA needs to surplus. Please confirm that the VIN# we provided matches the number on the title in the County Mayor's Office. The vehicle has some mechanical issues that make the repairing of such issues a larger expense than the current value of the Explorer.

I ask that the County Commission surplus the 2004 Ford Explorer from the EMA asset list.

			LENGTH	SURFACE	SURFACE	
ROAD	BEGINNING	ENDING	MI	TYPE	WIDTH	CLASS
ACADEMY DR.	COUNTRY ROAD	MOUNTAIN LAUREL	0.31	ASP	24	1
ACORN DR.	SEVEN OAKS DR.	SUSSEX LN.	0.09	ASP	24	1
AILSHIE RD.	WITT ROAD	WATKINS CHAPEL ROAD	0.35	ASP	20	2
ALEXANDER RD.	CHUCKY RIVER RD.	DEAD END	0.52	ASP	18	2
ALISHA AVE.	BRIGHTS PIKE	CUL-DE-SAC	0.40	ASP	24	1
ALLEN RD.	WINDY COVE LN.	LAKESHORE RD.	0.09	ASP	22	2
ALPHA DR.	COLLINSON FORD RD.	DEAD END	0.27	BST	22	2
AMANDA AVE.	ELLAREE DRIVE	DEAD END	0.05	ASP	20	2
AMY DR.	BUELL STREET	DEARING ROAD	0.43	ASP	16	3
ANDERSON BEND RD.	THREE SPRINGS RD.	MULLINS ROAD	2.83	ASP	20	2
ANDREW CIR.	ANDREW JOHNSON HWY.	GLENN DRIVE	0.47	ASP	22	2
ANNE CIR.	GRAZELAND DRIVE	DEAD END	0.12	ASP	22	2
APOSTLE RD.	CENTRAL CHURCH ROAD	KIDWELLS RIDGE ROAD	0.64	ASP	24	1
APPLETREE CIR.	ORCHARD GROVE	CUL-DE-SAC	0.30	ASP	24	1
ARC DR.	MILBURN STREET	GRAY STREET	0.07	ASP	16	3
ARCHER CIR.	BROOKS DRIVE	ANDREW JOHNSON HWY	0.23	ASP	20	2
ARDEN LN.	DEAD END	ST HWY 160	0.61	ASP	16	3
ARROW DR.	INDIAN TRAIL	TOMAHAWK HILL	0.34	ASP	16	2
ARTHUR DR.	CANTER DRIVE	DEAD END	0.05	ASP	12	3
ARVIN RD.	CEDAR CREEK ROAD	DEAD END	0.11	ASP	12	3
ASHFORD DR.	DANBURY DRIVE	BROCKLAND DRIVE	0.32	ASP	24	1
ASHLEY CT.	SCARLET DRIVE	CUL-DE-SAC	0.09	ASP	24	1
AUDREY LN.	SHIRLEY LANE	DEAD END	0.07	ASP	22	2
AUTUMN LN.	STUFFEL ROAD	DEAD END	0.13	ASP	24	1
AVERY LN.	MAYES ROAD	DEAD END	0.06	ASP	24	1
AZALEA CT.	WISTERIA DRIVE	DEAD END	0.14	ASP	24	1
BALCH ST.	CHAPMAN STREET	SOUTH CUMBERLAND	0.22	ASP	24	1
BARBARA DR.	BRITTON DRIVE	DEAD END	0.74	ASP	24	1
BARDING DR.	FISH HATCHERY ROAD	DEAD END	0.45	ASP	24	1
BARNARD DR.	OLD RUSSELLVILLE PIKE	HIGHWAY 11-E	0.04	ASP	14	3
BAYBERRY DR.	WINDFIELD DR.	CUL-DE-SAC	0.04	ASP	24	1
BEACON LIGHT RD.	WARRENSBURG ROAD	SILVER CITY ROAD	2.09	ASP	22	2
BEACON RD.	GREENBRIAR ROAD	JEFFERSON COUNTY LINE	0.92	ASP	20	2
BEAR SPRINGS RD.	ACADEMY DRIVE	DEAD END	0.18	ASP	24	1
BEATRICE DR.	OLD KENTUCKY ROAD	DEAD END	0.06	ASP	12	3
BEAVER RD.	LAMPKIN ROAD	FALCON ROAD	0.26	ASP	17	3
BECK LN.	ANDREW JOHNSON HWY.	DEAD END	0.14	ASP	19	2
DECK LIN.						

			LENGTH	SURFACE	SURFACE	
ROAD	BEGINNING	ENDING	МІ	TYPE	WIDTH	CLASS
BEECHWOOD CIR.	RAVENWOOD DRIVE	COTTON WOOD LANE	0.28	ASP	24	1
BELLWOOD RD. N.	ANDREW JOHNSON HWY	DEAD END	0.25	ASP	20	2
BELLWOOD RD. S.	ANDREW JOHNSON HWY	MAPLE VALLEY ROAD	1.25	ASP	20	2
BENJAMIN BLVD.	BRENTWOOD DRIVE	BRENTWOOD DRIVE	0.27	ASP	24	4
BENT CREEK RD.	SILVER CITY ROAD	COUNTY LINE	2.27	BST	14	3
BENT VIEW LN.	STONEHENGE	CUL-DE-SAC	0.07	ASP	24	1
BENTON RD.	ANDREW JOHNSON HWY	WALL ST.	0.06	ASP	24	1
BERNIE CIR.	BUELL STREET	BUELL STREET	0.50	ASP	18	2
BERTIE CIR.	OLD FORD RD.	DEAD END	0.04	ASP	22	2
BETH DR.	JARRELL ROAD	DEAD END	0.40	ASP	24	1
BETHEL RD.	ST HWY 160	FISH HATCHERY ROAD	1.00	ASP	20	2
BETHESDA RD.	ANDREW JOHNSON HWY	OLD KENTUCKY ROAD	0.82	ASP	17	3
BETSY LN.	VENNIE CIRCLE	FORD ROAD	0.11	ASP	22	2
BIG ELM DR.	ESSEX LANE	SEVEN OAKS DRIVE	0.15	ASP	24	1
BIG ORANGE DR.	WIN VUE DRIVE	CUL-DE-SAC	0.65	BST	24	1
BIG WOODS DR.	HERRON DR.	CUL-DE-SAC	0.17	ASP	18	2
BILL CIR.	TINA CIRCLE	DEAD END	0.09	ASP	18	2
BIRCHWOOD CIR.	GREEN HILL DRIVE	CUL-DE-SAC	0.13	ASP	22	2
BLACKBERRY LN.	BRANDY DRIVE	CUL-DE-SAC	0.10	ASP	26	1
BLUE RIDGE DR.	CLEAR VIEW ROAD	DEAD END	0.38	ASP	22	2
BLUEBIRD CIR.	INMAN BEND	INMAN BEND	0.59	ASP	24	1
BOARDWALK CIR.	OLD KENTUCKY	OLD KENTUCKY	0.82	ASP	24	1
BOAT DOCK RD.	CEDAR HILL ROAD	DEAD END	0.46	ASP	20	2
BOAT LAUNCH RD.	BRIGHTS PIKE	CUL-DE-SAC	0.28	ASP	18	2
BOATMANS MTN. RD.	NOES CHAPEL	MACEDONIA	3.38	ASP	20	2
BOATMANS RIDGE RD.	BOATMAN MTN. RD.	DEAD END	0.74	ASP	16	3
BOB WHITE TRAIL	FALL CREEK DOCK	DEAD END	0.11	ASP	12	4
BOBBIE CT.	DAN DRIVE	CUL-DE-SAC	0.03	ASP	24	1
BOHANAN RD.	TALEY ROAD	DEAD END	0.19	ASP	12	4
BOND CIR.	JULIAN AVENUE	CUL-DE-SAC	0.05	ASP	22	2
BONNEVILLE DR.	LECONTE STREET	CUL-DE-SAC	0.30	ASP	26	1
BONNIE LN.	ENKA HWY	CUL-DE-SAC	0.18	ASP	20	2
BOUNDS DR.	ALPHA VALLEY HOME ROAD	REGGIE DRIVE	0.04	ASP	20	2
BOW TRAIL	LAKESHORE RD.	CUL-DE-SAC	0.18	ASP	20	2
BRAD DR.	LAKE DRIVE	CUL-DE-SAC	0.06	ASP	24	1
BRADY DR.	ANDREW JOHNSON	FOX DRIVE	0.36	ASP	18	2
BRANDI DR.	ALISHA AVENUE	CUL-DE-SAC	0.17	ASP	24	1
BREEDING PIKE RD.	MAPLE VALLEY	DEAD END	0.45	BST	16	3
-				-	-	-

			LENGTH	SURFACE	SURFACE	
ROAD	BEGINNING	ENDING	МІ	TYPE	WIDTH	CLASS
BRENTWOOD DR.	COTTONWOOD DRIVE	E. BRENTWOOD DRIVE	0.63	ASP	24	1
BRENTWOOD DR. E.	BRENTWOOD DRIVE	MURRELL ROAD	0.61	ASP	24	1
BRIAR CT.	CLAUDETTE DRIVE	WOODWARD DRIVE	0.13	ASP	24	1
BRIARWOOD DR.	GREENBRIAR ROAD	CUL-DE-SAC	0.30	ASP	22	2
BRIGHTON LN.	CARROLL ROAD	DEAD END	0.11	ASP	26	1
BRIGHT'S PIKE RD.	CHEROKEE PARK	FALL CREEK DOCK	5.63	ASP	24	1
BRIMER RD.	VINEYARD ROAD	DEAD END	0.37	ASP	16	3
BRITT LN.	SHIELDS FERRY	DEAD END	0.65	ASP	24	1
BRITTON DR.	ANDREW JOHNSON HWY.	HUNTER ROAD	0.74	ASP	20	2
BROCK LN.	VALLEY HOME ROAD	DEAD END	0.21	BST	24	1
BROCKLAND DR.	DOVER ROAD	STAPLETON ROAD	1.14	ASP	26	1
BROCKWOOD DR.	DOVER ROAD	BROCKLAND DRIVE	0.40	ASP	26	1
BROGAN RD.	ALPHA VALLEY HOME	DEAD END	0.19	ASP	18	2
BROOKDELL DR.	MULLINS	CUL-DE-SAC	0.21	ASP	24	1
BROOKS DR.	ANDREW JOHNSON HWY	DEAD END	0.14	ASP	20	2
BROOKSIDE DR.	SULPHUR SPRINGS	CUL-DE-SAC	0.22	ASP	24	1
BROOKVIEW DR.	MILLSTONE DRIVE	CUL-DE-SAC	0.04	ASP	24	1
BROUGHTON CT.	WELLINGTON BLVD.	CUL-DE-SAC	0.07	ASP	24	1
BROWNING WAY	REMMINGTON DRIVE	PHILLIP LANE	0.31	ASP	24	1
BROYLES LN.	CALVIN ROAD	CALVIN ROAD	0.24	BST	20	2
BRUCE ST.	STANDIFER LANE	KIDWELLS RIDGE	0.06	ASP	18	2
BUCKINGHAM DR.	MARY STREET	LEOLA STREET	0.12	ASP	24	1
BUELL CHAPEL RD.	ST. PAUL ROAD	SPENCER HALE	1.47	BST	20	2
BUELL ST.	BERNIE CIRCLE	DEARING ROAD	1.09	ASP	18	2
BUGGY RD.	BOATMANS RIDGE	DEAD END	0.13	ASP	14	3
BULLARD DR.	PANTHER CREEK	PINEWOOD CIRCLE	0.21	ASP	24	1
BURKE LN.	BRITTON DRIVE	DEAD END	0.11	ASP	18	2
BURL LANE	OLD KENTUCKY	DEAD END	0.25	ASP	15	3
BUTLER ST.	ENGLISH STREET	DEAD END	0.06	ASP	22	2
BUTTERFLY CT.	HUMMINGBIRD LN.	CUL-DE-SAC	0.20	ASP	24	1
BUXTON DR.	LANGDON ROAD	DEAD END	0.04	ASP	18	2
BYRD RD.	CEDAR CREEK ROAD	WINCHESTER AVENUE	2.01	ASP	16	3
BYRON DR.	MELANIE CIRCLE	CUL-DE-SAC	0.13	ASP	24	1
CAIN MILL RD.	THREE SPRINGS	THREE SPRINGS	1.57	ASP	20	2
CALVIN RD.	HELTON-GABY ROAD	BROYLES LANE	0.19	ASP	20	2
CAMBRIDGE CIR.	THOMPSIE DRIVE	HARVEY DRIVE	0.33	ASP	24	1
CAMDEN LN.	WARRENSBURG RD.	DEAD END	0.43	ASP	15	3
CANDEN LN.						

			LENGTH	SURFACE	SURFACE	
ROAD	BEGINNING	ENDING	МІ	TYPE	WIDTH	CLASS
CANARY LN.	MEADOW RUN DRIVE	MEADOW RUN DRIVE	0.25	ASP	24	1
CANEY FORK RD.	ANDREW JOHNSON	COUNTY LINE	0.64	BST	20	2
CANNERY RD.	WALL STREET	ANDREW JOHNSON	0.41	ASP	15	3
CANNON CIR.	SCENIC LAKE CIRCLE	CUL-DE-SAC	0.04	ASP	25	1
CANTER DR.	HELTON LANE	ARTHUR DRIVE	0.27	ASP	20	2
CANTERBURY DR.	MAPLE LEAF DRIVE	SEVEN OAKS DRIVE	0.25	ASP	24	1
CANTER-KING RD.	SPRINGVALE	ST. RT. 160	0.94	ASP	20	2
CARL DR.	STEADMAN ROAD	CARLANNA DRIVE	0.08	BST	10	4
CARLANNA DR.	ANDREW JOHNSON	DEAD END	0.23	BST	18	2
CARLYLE AVE.	CEDAR CREEK ROAD	CUL-DE-SAC	0.25	ASP	24	1
CARMEL DR.	SEALS LANE	BIG WOODS DRIVE	0.15	ASP	20	2
CARNATION DR.	WISTERIA DRIVE	CUL-DE-SAC	0.22	ASP	24	1
CARROLL RD.	DOVER	ANDREW JOHNSON	2.37	ASP	19	2
CASIO ST.	ROSA CIRCLE	OLD KENTUCKY ROAD	0.13	ASP	20	2
CASTAIN DR.	SOUTH CUMBERLAND	DEAD END	0.33	ASP	21	2
CATAWBA LN.	SEVEN OAKS DRIVE	CUL-DE-SAC	0.15	ASP	24	1
CATRON LN.	W. ECONOMY	DEAD END	0.40	ASP	15	3
CAUGHORN DR.	NICHOLSON ROAD	ANDREW JOHNSON	0.08	BST	18	2
CEDAR COVE DR.	COPPER RIDGE ROAD	CUL-DE-SAC	0.23	ASP	24	1
CEDAR CREEK CHURCH RD.	BRIGHT'S PIKE	DEAN END	0.80	ASP	14	3
CEDAR CREEK RD.	ANDREW JOHNSON	CUL-DE-SAC	2.34	ASP	23	2
CEDAR GROVE RD.	SIMPSON ROAD	COUNTY LINE	0.15	ASP	24	1
CEDAR HILL RD.	PANTHER CREEK	LAKESHORE RD.	1.89	ASP	24	1
CEDAR TRACE LN.	PINE BARREN DRIVE	CUL-DE-SAC	0.09	ASP	24	1
CEDARWOOD LN.	RAVENWOOD DRIVE	CUL-DE-SAC	0.08	ASP	24	1
CELESTE AVE.	RIDGEMONT DRIVE	CUL-DE-SAC	0.20	ASP	26	1
CENTRAL CHURCH RD.	ANDREW JOHNSON	JOE STEPHENS ROAD	1.37	ASP	22	2
CHAN LN.	GRAY ST.	RODDY DRIVE	0.04	ASP	24	1
CHAPMAN ST.	BALCH STREET	DEAD END	0.19	ASP	22	2
CHARLENE DR.	BETH DRIVE	CUL-DE-SAC	0.19	ASP	24	1
CHARLESTON CT.	WESTOVER PLACE	CUL-DE-SAC	0.07	ASP	24	1
CHARLIE'S DR.	NICHOLSON ROAD	ANDREW JOHNSON	0.14	ASP	22	2
CHEROKEE DR.	MCBRIDE ROAD	COLE ROAD	3.28	ASP	23	2
CHERRY BLOSSOM LN.	CHERRY BROOK LANE	CUL-DE-SAC	0.19	ASP	24	1
CHERRYBROOK LN.	PRATT ROAD	DEAD END	0.19	ASP	24	1
CHESTNUT OAK DR.		SEVEN OAKS DRIVE	0.49	ASP	24	1
	SEVEN OAKS DRIVE		0.43	701	27	
CHICKASAW DR.	ACADEMY DRIVE	DEAD END	0.49	ASP	24	1

			LENGTH	SURFACE	SURFACE	
ROAD	BEGINNING	ENDING	MI	TYPE	WIDTH	CLASS
CHRISTIAN VALLEY RD.	HARBIN CIRCLE	DEAD END	0.22	ASP	14	3
CHRISTINE LN.	KAY DRIVE	CUL-DE-SAC	0.18	ASP	24	1
CHUCKY RIVER RD.	ST. RT. 160	FISH HATCHERY ROAD	4.00	ASP	22	2
CIRCLE DR.	OLD WITT ROAD	OLD WITT ROAD	0.29	BST	18	2
CIRCLE DR. N.	CIRCLE DRIVE	COVE ROAD	0.08	ASP	16	3
CIRCLE POINT DR.	WINDY COVE LANE	WINDY COVE LANE	0.70	ASP	24	1
CITRUS LN.	RAMBLING ROAD	DEAD END	0.07	ASP	24	1
CLAUDE COLLINS RD.	SUPLUR SPRINGS ROAD	DEAD END	0.55	ASP	20	2
CLAUDETTE DR.	GREENBRIAR ROAD	BRIARWOOD	0.32	ASP	23	2
CLEARVIEW RD.	CENTRAL CHURCH	MCBRIDE	0.87	ASP	22	2
CLINT CIR.	ROE JUNCTION ROAD	DEAD END	0.15	ASP	20	2
CLOVER LN.	LANIER DRIVE	LAVERN DRIVE	0.14	ASP	20	2
CLYDE THOMAS RD.	SPRINGVALE ROAD	HALE ROAD	2.56	ASP	22	2
COBBLE LN.	ST. PAUL	DEAD END	0.09	ASP	24	1
CODY RD.	CEDAR HILL ROAD	ALLEN ROAD	0.13	ASP	14	3
COFFEY RD.	SULPHUR SPRINGS	DEAE END	0.68	ASP	12	3
COFFEY RD. N.	SULPHUR SPRINGS ROAD	DEAD END	0.09	ASP	12	3
COLGATE DR.	BRITTON DRIVE	WESTGATE CIRCLE	0.12	ASP	22	2
COLLINSON FORD RD.	HIAWATHA	GOLDEN DR.	0.74	ASP	22	2
CONRAD DR.	BOATMANS MTN. ROAD	CHEROKEE DRIVE	0.61	ASP	18	2
COOPER DR.	ST RT 160	DEAD END	0.13	BST	14	3
COPELAND DR.	GREEN HILL DRIVE	JAYBIRD ROAD	0.17	ASP	22	2
COPPER RIDGE RD.	WISTERIA DRIVE	REEDS CHAPEL	2.73	ASP	22	2
CORBIN DR.	REEDS CHAPEL	OLD KENTUCKY	0.66	ASP	20	2
COTTON TAIL LN.	SILVER FOX	SILVER FOX	0.34	ASP	24	1
COTTON WOOD LN.	PANTHER CREEK	RAVENWOOD DRIVE	0.35	ASP	24	1
COUNTRY RD.	FOX DRIVE	RODDY DRIVE	0.38	ASP	22	2
COUNTY LINE RD.	STAGECOACH ROAD	COUNTY LINE	0.68	ASP	16	3
COURTNEY RD.	WARRENSBURG	MOUNTAIN VALLEY	1.53	ASP	18	2
COVE EDGE TRAIL	TURNER'S LANDING RD.	CUL-DE-SAC	0.31	ASP	24	1
COVINGTON DR.	KIDWELLS CHURCH ROAD	KIDWELLS CHURCH ROAD	0.30	ASP	16	3
COWAN LN.	CAMERON ROAD	KIDWELL RIDGE	0.41	BST	14	3
CREECHWOOD DR.	DOVER ROAD	DEAD END	0.18	BST	26	1
CREEK VIEW LN.	AUTUMN LANE	CUL-DE-SAC	0.09	ASP	24	1
CREEKSIDE CIR.	MILLSTONE DRIVE	CUL-DE-SAC	0.06	ASP	24	1
CREST AVE. S.	BARBARA DRIVE	SHAVER DRIVE	0.15	ASP	24	1
CREST VIEW CIR.	CRESTWAY DRIVE	DEAD END	0.06	ASP	24	1
CREST WAY DR.	CAMERON ROAD	WINDCREST DRIVE	0.29	ASP	24	1
	-			-		

			LENGTH	SURFACE	SURFACE	
ROAD	BEGINNING	ENDING	МІ	TYPE	WIDTH	CLASS
CRIGGER RD.	WHITE OAK GROVE	DEAD END	0.32	BST	16	3
CROSS CREEK DR.	GREENBRIAR DRIVE	GREENBRIAR DRIVE	0.55	ASP	24	1
CROSS DR.	HELTON-GABY	SPOUT SPRINGS ROAD	0.26	ASP	22	2
CROSSWINDS DR.	FOWLER DR.	CUL-DE-SAC	0.22	ASP	24	1
CROXDALE RD. E.	CROXDALE RD. W.	DEAD END	0.20	ASP	14	2
CROXDALE RD. W.	SOUTH CUMBERLAND	ST. RT. 160	0.81	ASP	13	4
CUSTER DR.	BETHESDA ROAD	DEAD END	0.11	ASP	16	4
D. SHORT DR.	SHIELDS FERRY	CROSS DRIVE	0.19	ASP	14	3
DALTON FORD RD.	HWY 25-E	REEDS CHAPEL	0.66	ASP	15	3
DAMASCUS CIR.	POPLAR SPRINGS	POPLAR SPRINGS	0.27	ASP	22	2
DAN DR.	COPPER RIDGE	CUL-DE-SAC	0.65	ASP	24	1
DANBURY DR.	DOVER ROAD	BROCKWOOD DRIVE	0.54	ASP	26	1
DANDELION CIR.	WENDY CIRCLE	CUL-DE-SAC	0.21	ASP	24	1
DARNELL RD.	MCBRIDE ROAD	DEAD END	0.16	ASP	11	4
DAVID ST. JOHN RD.	WILSON-HALVE ROAD	DEAD END	0.10	ASP	10	4
DEANNA CT.	REEDS CHAPEL	CHRIS CIRCLE	0.12	ASP	18	2
DEARING RD.	STATE ROUTE 160	COUNTY LINE	1.37	ASP	20	2
DEENA CIR.	GRAND DRIVE	CUL-DE-SAC	0.26	ASP	26	1
DEER RIDGE DR.	QUAIL HOLLOW	CUL-DE-SAC	0.20	ASP	24	1
DEERFIELD DR.	McCLANAHAN ROAD	CUL-DE-SAC	0.14	ASP	16	3
DEHART DR.	VINEYARD ROAD	WITT ACRES CIRCLE	0.29	ASP	20	2
DELEONARDO DR.	FERNWOOD CHURCH	DEAD END	0.30	BST	14	3
DENEEN LN.	STACY AVENUE	NORTHBROOK DRIVE	0.28	ASP	24	1
DENNISON DR.	HWY 11-E	DEAD END	0.15	ASP	22	2
DENTON DR.	CEDAR CREEK	CUL-DE-SAC	0.16	ASP	24	1
DEPEW CIR.	GRAND DRIVE	CUL-DE-SAC	0.08	ASP	24	1
DEPOT ST.	HWY 11-E	OLD RUSSELLVILLE PIKE	0.07	ASP	22	2
DEWBERRY DR.	FOXGLOVE LANE	MEADOWLAND DRIVE	0.14	ASP	24	1
DODSON FERRY RD.	LUTHER PROFFIT	THREE SPRINGS	0.45	ASP	14	3
DOGWOOD LN.	RONALD DRIVE	COUNTY LINE	0.52	ASP	20	2
DOVE ST.	INMAN BEND	CUL-DE-SAC	0.21	ASP	24	1
DOVER RD.	MORRIS BLVD.	FISH HATCHERY ROAD	3.11	ASP	22	2
DREW DR.	SPENCER HALE	CUL-DE-SAC	0.21	ASP	12	4
DUGGAN RD.	SOUTH CUMBERLAND	ROBLEE ROAD	0.01	ASP	22	2
DUNN ST.	JULIAN AVENUE	CUL-DE-SAC	0.05	ASP	22	2
DURHAM DR.	SPENCER HALE	DEAD END	0.06	ASP	16	3
		DEAD END	0.00		22	2
DYLAN LN.	MAPLE VALLEY	DEAD END	0.08	ASP	22	2

			LENGTH	SURFACE	SURFACE	
ROAD	BEGINNING	ENDING	МІ	TYPE	WIDTH	CLASS
EAGLE'S NEST DR.	GEORGE BYRD	CUL-DE-SAC	0.35	ASP	24	1
EAGLE'S VIEW CT.	EAGLE'S NEST	CUL-DE-SAC	0.10	ASP	24	1
EARLY BIRD HILL	BREEDING PIKE	DEAD END	0.42	BST	22	2
EARLY RD.	COURTNEY	DEAD END	0.34	BST	10	4
EAST BRANCH DR.	SOUTH POINTE DRIVE	CUL-DE-SAC	0.04	ASP	24	1
EAST HAMPTON BLVD.	JONES FRANKLIN	STAPLETON RD.	0.03	ASP	24	1
EAST WINDS LANE	BEACON LIGHT ROAD	HEATH WINDS CT.	0.08	ASP	24	1
ECONOMY RD. S.	MORRIS BLVD.	DEAD END	0.20	ASP	16	1
EDDIE PRICE BLVD.	STATE ROUTE 160	DEADEND	0.06	ASP	24	1
ELGERLOTTE LN.	NORTH CUMBERLAND	DEAD END	0.25	ASP	12	4
ELGIN DR.	REED'S CHAPEL	ROSA CIRCLE	0.69	ASP	18	2
ELIJAH MARTIN RD.	BEACON LIGHT	SILVER CITY	1.32	ASP	20	2
ELK DR.	ARC DR.	DEAD END	0.06	ASP	20	2
ELLAREE DR.	RIVER VIEW DRIVE	AMANDA AVENUE	0.11	ASP	20	2
ELLENCLIFF CIR.	BRIARWOOD DRIVE	CUL-DE-SAC	0.06	ASP	16	3
ELLER RD.	MAPLE VALLEY	DEAD END	0.52	ASP	20	2
ELLIS ST.	JULIAN AVENUE	DEAD END	0.03	ASP	20	2
ELM WAY CIR.	HILL DRIVE	CUL-DE-SAC	0.42	ASP	24	1
ELWOOD DR.	JAYBIRD ROAD	DEAD END	0.05	ASP	18	2
EMERALD AVE.	APOSTLE LANE	LAURA DRIVE	0.47	ASP	26	1
ENGLISH ST.	BUTLER STREET	DEAD END	0.07	ASP	22	2
ERIC DR.	LITTLE MOUNTAIN ROAD	CUL-DE-SAC	0.27	ASP	24	1
ESSEX LN.	SEVEN OAKS DRIVE	CHESTNUT OAK DRIVE	0.25	ASP	24	1
EVERETT RD.	SUGAR HOLLOW S.	DEAD END	0.27	BST	14	3
EVOLENE CIR.	LOWE DRIVE	DEAD END	0.21	ASP	22	2
EWING RD.	FISH HATCHERY ROAD	DEAD END	0.50	BST	16	3
FAIRFAX CIR.	LAWSON ROAD	CUL-DE-SAC	0.06	ASP	24	1
FALCON RD.	ELGIN DRIVE	HINKLE DRIVE	0.31	ASP	21	2
FALL CREEK DOCK RD.	BRIGHT'S PIKE	DEAD END	0.75	ASP	23	2
FALL CREEK RD.	BRIGHT'S PIKE	THREE SPRINGS	1.12	ASP	23	2
FARM RD.	ST. RT. #160	DEAD END	0.23	ASP	24	
FAWN LN.	COPPER RIDGE	BRIGHT'S PIKE	0.24	ASP	14	3
FERN CIR.	BETSY LANE	CUL-DE-SAC	0.22	ASP	21	2
FERNWOOD CHURCH RD.	SULPHUR SPRINGS	McCLANAHAN	1.66	ASP	22	2
FERNWOOD RD.	FERNWOOD CHURCH ROAD	DEAD END	0.14	BST	16	3
FIELD STONE DR.	SAVANNAH DRIVE	LEEANN DRIVE	0.13	ASP	24	1
FIRST ST. N.	THREE SPRINGS	2ND STREET NORTH	0.10	ASP	15	3
FISH HATCHERY RD.	JOE HALL RD.	COUNTY LINE	3.61	ASP	24	1

			LENGTH	SURFACE	SURFACE	
ROAD	BEGINNING	ENDING	MI	TYPE	WIDTH	CLASS
FISHER RD.	DALTON FORD	DEAD END	0.17	ASP	12	4
FISHERMAN DR.	BOAT DOCK ROAD	DEAD END	0.26	ASP	20	2
FISHING ROD LN.	CUL-DE-SAC	CUL-DE-SAC	0.14	ASP	24	1
FLEDGLING LN.	POINTE DRIVE	CUL-DE-SAC	0.05	ASP	24	1
FLETCHER RD.	JULIAN AVENUE	DEAD END	0.07	ASP	22	2
FLOYD HALL DR.	CHEROKEE PARK ROAD	HAMBLEN BOAT DOCK	0.76	ASP	23	2
FOWLER DR.	HARBOR DRIVE	CUL-DE-SAC	0.56	ASP	24	1
FOX DR.	BRADY DRIVE	WOODS DRIVE	0.59	ASP	18	2
FOX TROTT LN.	COTTON TAIL LANE	CUL-DE-SAC	0.12	ASP	24	1
FOXCREEK CT.	CROSSWINDS DR.	CUL-DE-SAC	0.04	ASP	24	1
FOXGLOVE LN.	MEADOW LAND DRIVE	CUL-DE-SAC	0.34	ASP	24	1
FRANK BROOKS RD.	NORTH 3RD STREET	DEAD END	0.15	ASP	18	2
FRANK HODGE RD.	CEDAR HILL ROAD	KEETOOWAH TRAIL	0.92	ASP	18	2
FRANK RD.	JAYBIRD ROAD	FRED ROAD	0.11	ASP	17	3
FRED MARSHALL RD.	FISH HATCHERY	BENT CREEK	1.41	ASP	18	2
FRED RD.	JAYBIRD ROAD	FRANK ROAD	0.12	ASP	16	3
FULLER DR.	CIRCLE DRIVE	CUL-DE-SAC	0.25	ASP	16	3
GABY CIR.	BROYLES LANE	BROYLES LANE	0.26	ASP	20	2
GALA CT.	WINESAP WAY	CUL-DE-SAC	0.10	ASP	24	1
GARY ST.	RUTHENA CIRCLE	DEAD END	0.14	ASP	24	1
GENTRY RD.	GREENBRIAR	PRATT ROAD	0.48	ASP	20	2
GEORGE BYRD RD.	DOVER ROAD	CUL-DE-SAC	0.39	ASP	14	3
GEORGE ELLIS RD.	CANTER DRIVE	DEAD END	0.12	ASP	20	2
GIDEON RD.	N. 2ND STREET	DEAD END	0.04	ASP	14	3
GILLIAM CIR.	COUNTY LINE	DEAD END	0.24	ASP	22	2
GLEN DEL DR.	CEDAR CREEK ROAD	MARY STREET	0.06	ASP	24	1
GLENN DR.	ANDREW CIRCLE	LAKESHORE ROAD	0.28	ASP	22	2
GOLDEN DR.	COLLINSON FORD	NIGHTINGALE	0.43	ASP	24	
GOVERNOR CIR.	PLEASANT VIEW	DEAD END	0.15	ASP	20	2
GRANBY DR.	BROCKLAND DRIVE	BROCKWOOD DRIVE	0.08	ASP	26	1
GRAND DR.	APOSTLE ROAD	EMERALD AVENUE	0.22	ASP	50	1
GRANDVIEW TRACE	LECONTE STREET	CUL-DE-SAC	0.08	ASP	26	1
GRAVES LN.	11-E	DEAD END	0.15	ASP	18	2
GRAY ST.	MILBURN STREET	ARC DRIVE	0.26	ASP	24	1
GRAZELAND DR.	ANNE CIRCLE	OLD FORD ROAD	0.30	ASP	22	2
GREELY HAUN RD.	FISH HATCHERY	DEAD END	0.03	BST	11	4
GREEN HILL DR.	LAWSON DRIVE	COPELAND DRIVE	0.22	ASP	22	1
GREENBRIAR RD.	11-E	COUNTY LINE	3.21	ASP	22	2
GREENBRIAR RD.	11-E	COUNTY LINE	3.21	ASP	22	2

			LENGTH	SURFACE	SURFACE	
ROAD	BEGINNING	ENDING	МІ	TYPE	WIDTH	CLASS
GREENBROOK DR.	THREE SPRINGS	CUL-DE-SAC	0.17	ASP	24	1
GREENE RD.	OLD KENTUCKY	JAYBIRD ROAD	0.50	ASP	16	3
GREGG RD.	INMAN BEND ROAD	JOE STEPHENS ROAD	1.01	ASP	14	3
GRETCHEN DR.	E. ECONOMY ROAD	THOMAS R. JAMES DRIVE	0.08	ASP	20	2
GRIGSBY RD.	ENKA HWY.	DEAD END	0.54	BST	12	4
GROVE DALE DR.	CENTRAL CHURCH	DEAD END	0.22	ASP	12	4
GROVE ST.	GULF STREET	DEAD END	0.05	ASP	20	2
GUINN RD.	PRATT ROAD	DEAD END	0.26	ASP	14	3
GULF ST.	11-E	GROVE STREET	0.10	ASP	20	2
GULLEY LN.	MOUNTAIN ROAD	DEAD END	0.33	ASP	10	4
GUY COLLINS RD.	OLD WITT ROAD	DEAD END	0.24	ASP	18	2
HALIFAX CIR.	CARROLL ROAD	CARROLL ROAD	0.81	ASP	26	1
HAMBLEN DOCK RD.	FLOYD HALL DRIVE	DEAD END	0.35	ASP	23	2
HAMPSHIRE LN.	CARROLL ROAD	PEMBROOK DRIVE	0.06	ASP	24	1
HARBIN CIR.	CHRISTIAN VALLEY ROAD	D. SHORT DRIVE	0.23	ASP	14	3
HARBOR DR.	BRIGHT'S PIKE	CUL-DE-SAC	0.80	ASP	26	1
HARBOR VIEW DR.	SOLOMON RIDGEWAY	CUL-DE-SAC	0.80	ASP	24	1
HARDY RD.	WHITE OAK CHURCH	COUNTY LINE	0.64	ASP	22	2
HARLEY RD.	VALLEY HOME ROAD	DEAD END	0.70	ASP	18	2
HARMONY CIR.	LAKESHORE ROAD	CUL-DE-SAC	0.24	ASP	24	1
HARRIS RD.	SPARKS LANE	STUBBLEFIELD STREET	0.09	BST	12	4
HARVEY DR.	11-E	GLEN DEL DRIVE	0.66	ASP	24	1
HAYDEN COURT	LAKE MEADOW LANE	CUL-DE-SAC	0.07	ASP	24	1
HAYES RD.	HARVEY DRIVE	VAUGHN ROAD	0.27	ASP	16	3
HAZELWOOD CIR.	PINE BARREN	CUL-DE-SAC	0.21	ASP	20	1
HEATH WINDS CT.	EAST WINDS LANE	CUL-DE-SAC	0.29	ASP	24	1
HEATHCLIFF RD.	MAYES RD.	HINDLEY RD.	0.50	ASP	24	1
HELTON LN.	WILSON HALE ROAD	DEAD END	0.22	ASP	24	1
HELTON-GABY RD.	BRITT LANE	SPOUT SPRINGS	0.61	ASP	20	2
HENRIETTA DR.	WANDA TERRACE	DEAD END	0.17	ASP	21	2
HERBERT HARVILLE DR.	ST. RT. #160	DEAD END	0.12	ASP	24	1
HERRON DR.	RURITAN DRIVE	CUL-DE-SAC	0.30	ASP	18	2
HERSHEY DR.	S.R. 344	CUL-DE-SAC	0.29	ASP	24	1
HIAWATHA RD.	PANTHER SPRINGS	CEDAR HILL	1.07	ASP	24	1
HIBISCUS DR.	N. BELLWOOD ROAD	DEAD END	0.11	ASP	14	3
HICKORY SHADOW DR.	SHADOW WOOD LANE	CUL-DE-SAC	0.26	ASP	24	1
HICKORY VIEW DR.	SHADOW WOOD LANE	CUL-DE-SAC	0.60	ASP	24	1
HIGH OAK DR.	MARTINDALE DRIVE	DEAD END	0.05	ASP	24	1

			LENGTH	SURFACE	SURFACE	
ROAD	BEGINNING	ENDING	МІ	TYPE	WIDTH	CLASS
HIGHVIEW DR.	LEVANT DRIVE	DEAD END	0.13	ASP	18	2
HILL TRAIL DR.	SPOUT SPRINGS	LAKEWOOD DRIVE	0.75	ASP	20	2
HILLSIDE CIR.	CHICKASAW DRIVE	DEAD END	0.04	ASP	24	1
HINDLEY RD.	HEATHCLIFF RD.	CUL-DE-SAC	0.24	ASP	24	1
HINKLE DR.	OLD KENTUCKY	FALCON ROAD	0.30	ASP	15	3
HITE RD.	N. BELLWOOD ROAD	DEAD END	0.04	ASP	12	4
HOLDER DR.	MCBRIDE ROAD	JELLICORSE ROAD	0.19	ASP	18	2
HOLDWAY ST.	PENDLETON AVENUE	RIPPETOE AVENUE	0.39	ASP	24	1
HOLLY TREE LN.	MURRELL ROAD	DEAD END	0.30	ASP	24	1
HOLSTON CREST DR.	OLD FORD ROAD	CUL-DE-SAC	0.14	ASP	24	1
HOLT'S CHURCH RD.	CHEROKEE DRIVE	DEAD END	0.24	ASP	18	2
HONEYSUCKLE LN.	WILDERNESS DRIVE	CUL-DE-SAC	0.12	ASP	24	1
HOOVER DR.	LAKE DRIVE	CUL-DE-SAC	0.08	ASP	24	1
HORNER DR.	REED'S CHAPEL ROAD	LILA STREET	0.30	ASP	24	1
HOSKINS RD.	JERRY DRIVE	WHIPPOORWILL DRIVE	0.22	ASP	22	2
HOWARD-ALLEN RD.	WITT ROAD	COUNTY LINE	0.50	ASP	17	3
HULLS MILL RD.	GREENBRIAR ROAD	COUNTY LINE	0.46	ASP	22	2
HUMMINGBIRD LN.	WARRENSBURG RD.	CUL-DE-SAC	0.16	ASP	24	1
HUNTER RD.	COUNTY LINE	CITY LIMITS	0.80	ASP	22	2
HYATT LN.	STAGECOACH ROAD	DEAD END	0.26	ASP	16	3
IDA MOYERS RD.	LAKEWAY ROAD	DEAD END	0.20	ASP	12	4
INDIAN TRAIL	LONGS FERRY ROAD	TANASI TRAIL	0.39	ASP	15	3
INMAN BEND RD.	KIDWELL CHURCH ROAD	KIDWELL RIDGE ROAD	1.63	ASP	22	2
IRONWOOD DR.	BUELL STREET	DEAD END	0.34	ASP	13	4
IRVIN CHAPEL RD.	CANNERY ROAD	SILVER CITY ROAD	0.15	ASP	15	3
ISAAC AVE.	KIDWELL RIDGE ROAD	CUL-DE-SAC	0.48	ASP	24	1
IVANHOE RD.	OLD KENTUCKY	DEAD END	0.17	ASP	19	1
JACOBS RD.	SPENCER HALE	BY PASS 32	1.02	ASP	22	2
JACQULIN ST.	HORNER DRIVE	CUL-DE-SAC	0.04	ASP	24	1
JAMES CLINE RD.	PANTHER CREEK ROAD	DEAD END	0.29	ASP	16	3
JANEWAY HOLLOW RD.	WHITE HORN CREEK ROAD	DEAD END	0.43	ASP	11	4
JARRELL RD.	SHINBONE ROAD	LITTLE MOUNTAIN ROAD	0.69	ASP	20	2
JARRELL-RAY RD.	WHETSEL ROAD	MOUNTAIN VALLEY ROAD	1.40	ASP	18	2
JAYBIRD RD.	OLD KENTUCKY ROAD	CITY LIMITS	1.52	ASP	22	2
JELLICORSE RD.	MCBRIDE ROAD	DEAD END	1.03	BST	15	3
JENNY LN.	FOX DRIVE	DEAD END	0.11	ASP	18	2
JERRY DR.	DOGWOOD LANE	COUNTY LINE	0.24	ASP	24	1
JESSICA DR.	HOLLY TREE LANE	CUL-DE-SAC	0.11	ASP	24	1

			LENGTH	SURFACE	SURFACE	
ROAD	BEGINNING	ENDING	МІ	TYPE	WIDTH	CLASS
JESSIE LN.	BEACON LIGHT	CUL-DE-SAC	0.14	ASP	24	1
JOANNE CIR.	CORBIN DRIVE	NORTON DRIVE	0.08	ASP	24	1
JOE STEPHENS RD.	KIDWELLS RIDGE	DEAD END	1.43	ASP	18	2
JOHN HENRY RD.	SILVER CITY	E. SUN STREET	0.11	BST	12	4
JOLLEY CT.	HARBOR DRIVE	CUL-DE-SAC	0.07	ASP	24	1
JONATHAN DR.	DAN DRIVE	CUL-DE-SAC	0.35	ASP	24	1
JONES-FRANKLIN RD.	CITY LIMITS	STAPLETON ROAD	0.15	ASP	24	1
JULIAN AVE.	KIDWELL RIDGE ROAD	DEAD END	0.42	ASP	22	2
JUNCTION LN.	SULPHUR SPRINGS	DEAD END	0.11	ASP	18	2
JUNIPER LN.	WINDFIELD DR.	CUL-DE-SAC	0.08	ASP	24	1
KALEY DR.	FRANK HODGE ROAD	CUL-DE-SAC	0.45	ASP	24	1
KATHRYN CIR.	GREENBRIAR	DEAD END	0.09	ASP	24	1
KATIE LN.	SHANDEE LANE	CUL-DE-SAC	0.10	ASP	24	1
KAY DR.	BETH DRIVE	CHRISTINE LANE	0.32	ASP	24	1
KEETOOWAH TR.	FRANK HODGE ROAD	CUL-DE-SAC	0.17	ASP	24	1
KEITH LN.	DEARING ROAD	CUL-DE-SAC	0.32	ASP	22	2
KELLER RD.	LEEPERS FERRY	RIVER ROAD	0.31	ASP	12	0
KEN LN.	LAKESHORE ROAD	NAVAHO TRAIL	0.22	ASP	18	2
KIDWELLS CHURCH RD.	LAKEWAY ROAD	DEAD END	0.52	ASP	24	1
KIDWELLS RIDGE RD.	KIDWELLS CHURCH ROAD	11-E	3.82	ASP	24	1
KIMBERLY DR.	KIDWELL RIDGE ROAD	NINA CIRCLE	0.38	ASP	24	1
KINGSWOOD DR.	FISH HATCHERY	LINDA STREET	0.47	ASP	20	2
KINNEY ST.	N. MOORE ROAD	DEAD END	0.05	ASP	17	2
KNOLLGATE CT.	BRITTON LANE	CUL-DE-SAC	0.25	ASP	24	1
LADREW LN.	COUNTY LINE	CUL-DE-SAC	0.22	ASP	14	3
LAKE DR.	BRIGHT'S PIKE	DEAD END	0.51	ASP	20	2
LAKE FOREST DR.	OLD KENTUCKY	CUL-DE-SAC	0.23	ASP	24	1
LAKE FRONT DR.	LAKEMONT CIRCLE	CUL-DE-SAC	0.08	ASP	22	2
LAKE MEADOW LN.	SOLOMON RIDGEWAY	HARBOR VIEW DR.	0.14	ASP	24	1
LAKE PARK CIR.	HIAWATHA DRIVE	HIAWATHA DRIVE	0.80	ASP	24	1
LAKE POINT DR.	TIMBERCREST DRIVE	CUL-DE-SAC	0.30	ASP	24	1
LAKEMONT CIR.	BRIGHT'S PIKE	BRIGHT'S PIKE	0.63	ASP	24	1
LAKESHORE RD.	CEDAR HILL ROAD	11-E	2.28	ASP	24	1
LAKEWAY RD.	CHEROKEE DRIVE	KIDWELLS CHURCH	2.01	ASP	25	1
LAKEWOOD DR.	HILL TRAIL DRIVE	HILL TRAIL DRIVE	0.50	ASP	20	2
LAKINS DR.	SOUTHERN TERRACE	DEAD END	0.11	ASP	24	- 1
LAMPKIN DR.	COPPER RIDGE	HINKLE DRIVE	0.24	ASP	18	2
LANE ST.	SLOAT CIRCLE	STUBBLEFIELD	0.17	BST	18	2
LANE ST.	SEOAT CIRCLE	OTOBBLETTEED	0.17	031	10	2

			LENGTH	SURFACE	SURFACE	
ROAD	BEGINNING	ENDING	МІ	TYPE	WIDTH	CLASS
LANGDON RD.	ST. PAUL ROAD	BUXTON ROAD	0.18	ASP	18	2
LANIER DR.	HUNTER ROAD	CUL-DE-SAC	0.31	ASP	18	2
LARCH CIR.	CANTERBURY DRIVE	CUL-DE-SAC	0.05	ASP	24	1
LAURA DR.	EMERALD AVENUE	CUL-DE-SAC	0.12	ASP	22	2
LAVERN CIR.	LANIER DRIVE	LANIER DRIVE	0.40	ASP	20	2
LAWSON RD.	COPPER RIDGE	JAYBIRD ROAD	0.57	ASP	18	2
LEADVALE RD.	POWER ROAD	COUNTY LINE	0.56	ASP	17	2
LEBANON CHURCH RD.	GREENBRIAR ROAD	ALLEN ROAD	1.60	ASP	24	1
LECONTE ST.	CELESTE AVE.	RIDGEMONT DR.	0.30	ASP	26	1
LEDEAN DR.	JOE STEPHENS ROAD	JOE STEPHENS ROAD	0.49	ASP	24	1
LEE RIDGE RD	KIDWELLS CHURCH RD.	CUL-DE-SAC	0.21		24	1
LEEANN DR.	SAVANNAH DRIVE	CUL-DE-SAC	0.17	ASP	24	1
LEEPERS FERRY RD.	OLD WHITE PINE	COUNTY LINE	3.95	ASP	20	2
LEEWOOD DR.	RAVENWOOD DRIVE	CUL-DE-SAC	0.04	ASP	24	1
LEIA DR.	HENRIETTA	OLD KENTUCKY ROAD	0.24	ASP	21	2
LEOLA ST.	MAXINE STREET	THOMPSIE DRIVE	0.16	ASP	24	1
LESLIE DR.	LEIA DRIVE	CUL-DE-SAC	0.33	ASP	22	2
LEVANT DR.	RARITAN DRIVE	DEAD END	0.13	ASP	22	2
LIBBY LN.	ALPHA VALLEY HOME ROAD	DEAD END	0.10	ASP	20	2
LILA ST.	HORNER DRIVE	DEAD END	0.05	ASP	24	1
LILAC ST.	BRUCE STREET	DEAD END	0.05	ASP	15	3
LILLY LN.	WISTERIA DRIVE	CUL-DE-SAC	0.10	ASP	24	1
LINDA ST.	EAGLE TRAIL	KINGSWOOD DRIVE	0.10	ASP	20	2
LINE ST.	MILBURN STREET	DEAD END	0.05	ASP	18	2
LINWOOD LN.	LAKE DRIVE	CUL-DE-SAC	0.07	ASP	22	2
LITTLE MOUNTAIN RD.	WARRENSBURG ROAD	SILVER CITY ROAD	2.62	ASP	20	2
LITZ DR.	MAYES ROAD	DEAD END	0.07	ASP	24	1
LOCKLEY CT.	EAST HAMPTON BLVD.	CUL-DE-SAC	0.17	ASP	24	1
LOCUST GROVE COURT	TURLEY MILL ROAD	CUL-DE-SAC	0.15	ASP	24	1
LON CIR.	RARITAN DRIVE	DEAD END	0.15	ASP	17	3
LONESOME OAK LN.	BROWNING WAY	WINCHESTER AVENUE	0.24	ASP	24	1
LONG CREEK RD.	LEEPERS FERRY	SPENCER HALE	1.19	ASP	23	2
LONGS FERRY RD.	MACEDONIA ROAD	INDIAN TRAIL	0.46	ASP	21	2
LONGSTREET RD.	SOUTH FORK CIRCLE	DEAD END	0.02	ASP	16	3
LONNIE CIR.	FISH HATCHERY	DEAD END	0.30	ASP	18	2
LORI LN.	FERN CIRCLE	OLD FORD ROAD	0.09	ASP	20	2
LOWE DR.	CEDAR HILL ROAD	FRANK HODGE ROAD	1.37	ASP	23	2
LOWLAND PK.	ST. RT. 160	SPRINGVALE ROAD	0.54	ASP	24	1
					-	

ROADBEGINNINGENDINGLUDLOW CT.WELLINGTON BLVD.CUL-DE-SACLUTHER PROFFITT RD.OLD RUSSELLVILLE PIKEVAUGHN ROADLYMAN RD.BRIGHT'S PIKEDEAD END	MI 0.04 0.09	TYPE ASP	WIDTH 24	CLASS
LUTHER PROFFITT RD. OLD RUSSELLVILLE PIKE VAUGHN ROAD			24	
	0.09		24	1
LYMAN RD. BRIGHT'S PIKE DEAD END		ASP	16	3
	0.24	ASP	11	4
LYNNDALE LN. OLD WHITE PINE ROAD DEAD END	0.12	ASP	24	1
MACEDONIA RD. CHEROKEE DRIVE LONGS FERRY ROAD	2.45	ASP	20	2
MACON DR. NAOMI DRIVE LEDEAN DRIVE	0.06	ASP	24	1
MAE COLLINS RD. SULPHUR SPRINGS DEAD END	0.36	ASP	18	2
MAJESTIC MAGNOLIA LN. MURRELL ROAD CUL-DE-SAC	0.25	ASP	24	1
MANLEY COURT CIR. E. 11-E CUL-DE-SAC	0.15	ASP	22	2
MANLEY COURT CIR. S. MANLEY COURT CIR. E. MANLEY COURT CIR.	W. 0.15	ASP	22	2
MANLEY COURT CIR. W. 11-E DEAD END	0.16	ASP	22	
MAPLE LEAF DR. SEVEN OAKS DRIVE CUL-DE-SAC	0.17	ASP	24	2
MAPLE VALLEY RD. VALLEY HOME ROAD AIR PARK BLVD.	2.76	ASP	22	2
MARIA CT. MT. VISTA DRIVE CUL-DE-SAC	0.09	ASP	24	1
MARIE ST. ARCHER CIRCLE YOUNG AVENUE	0.40	ASP	24	1
MARK LN. LAKE DRIVE CUL-DE-SAC	0.09	ASP	24	1
MARTHA'S VINEYARD KIDWELL'S RIDGE RPAD SUNSET STRIP	0.10	ASP	20	2
MARTINDALE DR. OLD KENTUCKY HIGH OAK DRIVE	0.22	ASP	24	1
MARTY DR. KIDWELLS RIDGE DEAD END	0.04	ASP	24	1
MARY ST. GLEN-DEL DRIVE THOMPSIE DRIVE	0.13	ASP	24	1
MAXEY RD. LONG CREEK ROAD DEAD END	0.24	ASP	14	3
MAXINE ST. MARY STREET HARVEY DRIVE	0.26	ASP	24	1
MAXWELL TER. BARBARA DRIVE SHAVER DRIVE	0.08	ASP	24	1
MAY RD. HUNTER ROAD COUNTY LINE	0.34	ASP	20	2
MAYES RD. STATE HWY. 160 CUL-DE-SAC	0.42	ASP	24	1
MAYFAIR ST. BARBARA DRIVE SHAVER DRIVE	0.15	ASP	24	1
MAYO DR. BROCKLAND DRIVE BROCKWOOD DRIVE	0.06	ASP	26	1
MCANALLY CIR. OLD FORD ROAD CUL-DE-SAC	0.12	ASP	24	1
MCBRIDE RD. W. ECONOMY ROAD CHEROKEE DRIVE	2.86	ASP	23	2
MCCLANAHAN RD. FERNWOOD CHURCH COUNTY LINE	0.93	ASP	22	2
MCCLISTER RD. SPRINGVALE ROAD OLD LOWLAND ROAD	2.13	ASP	22	2
MCFADDEN DR. 11-E OLD RUSSELLVILLE P	1KE 0.09	ASP	13	2
MCGINNIS RD. PANTHER CREEK CAMERON ROAD	0.54	ASP	24	1
MCINTOSH LN. WINESAP WAY CUL-DE-SAC	0.15	ASP	24	1
MEADOW DR. CARLANNA DRIVE DEAD END	0.36	ASP	14	3
MEADOW LANE CIR. LOWLAND PIKE LOWLAND PIKE	0.31	ASP	22	2
MEADOW RUN DR. JAYBIRD ROAD CUL-DE-SAC	0.59	ASP	21	2
MEADOW SPRINGS CT. MULLINS CUL-DE-SAC	0.23	ASP	24	1

			LENGTH	SURFACE	SURFACE	<u>:</u>		
ROAD	BEGINNING	ENDING	МІ	TYPE	WIDTH	CLASS		
MEADOWLAND DR.	KIDWELL RIDGE ROAD	CUL-DE-SAC	0.47	ASP	24	1		
MEEK ST.	ARCHER CIRCLE	YOUNG AVENUE	0.40	ASP	24	1		
MELANIE CIR.	W. PIERCE DRIVE	BYRON DRIVE	0.52	ASP	24	1		
MIDRIDGE DR.	TOM TREECE ROAD	CUL-DE-SAC	0.19	ASP	24	1		
MIKE DR.	HALIFAX CIRCLE	HALIFAX CIRCLE	0.17	ASP	26	1		
MILBURN ST.	CITY LIMITS	DEAD END	0.12	ASP	18	2		
MILL RUN RD.	CANEY FORK ROAD	COUNTY LINE	0.11	ASP	15	3		
MILL WHEEL RD.	PAPERMILL DRIVE	DEAD END	0.13	ASP	13	4		
MILLRACE RD.	PANTHER CREEK ROAD	CUL-DE-SAC	0.21	ASP	24	1		
MILLSTONE DR.	CREEKSIDE DRIVE	BROOKVIEW DRIVE	0.33	ASP	24	1		
MILTON RIDGE COURT	LEE RIDGE RD.	CUL-DE-SAC	0.05	ASP	24	1		
MIMOSA DR.	BOATMANS MOUNTAIN ROAD	DEAD END	0.48	ASP	15	3		
MINERAL HILLS RD.	HARLEY ROAD	DEAD END	0.16	ASP	14	3		
MISTY DR.	THREE SPRINGS ROAD	DEAD END	0.12	ASP	14	3		
MISTY HILL LN.	LAKEWAY ROAD	DEAD END	0.56	ASP	24	1		
MISTY WOOD DR.	SULPHUR SPRINGS	CUL-DE-SAC	0.07	ASP	24	1		
MOORE RD.	STAGECOACH ROAD	N. MOORE ROAD	0.79	ASP	20	2		
MOORE RD. N.	MOORE ROAD	NORTH STREET	0.31	ASP	18	2		
MORELOCK RD.	REEDS CHAPEL	CITY LIMITS	0.68	ASP	24	1		
MORGAN RD.	CLAUDE COLLINS ROAD	CITY LIMITS	0.30	ASP	18	2		
MOUNTAIN LAUREL RD.	PANTHER CREEK	CUL-DE-SAC	0.34	ASP	24	1		
MOUNTAIN RD.	MOUNTAIN ROAD	COUNTY LINE	2.62	ASP	18	2		
MOUNTAIN VALLEY RD.	SILVER CITY ROAD	COUNTY LINE	3.05	ASP	23	2		
MOYER LN.	CAMERON ROAD	WINDCREST DRIVE	0.14	ASP	24	1		
MT. VISTA DR.	WARRENSBURG ROAD	CUL-DE-SAC	0.23	ASP	24	1		
MULLINS RD.	ST. CLAIR ROAD	THREE SPRINGS	2.35	ASP	22	2		
MURRELL RD.	PANTHER DRIVE	CAMERON ROAD	0.90	ASP	23	2		
MUSICK RD.	STUFFEL ROAD	DEAD END	0.31	ASP	11	4		
MUSSER RD.	CARROLL ROAD	THOMPSON CREEK ROAD	1.53	ASP	22	2		
MYERS RD.	CEDAR CREEK ROAD	DEAD END	0.29	ASP	3	3		
NAOMI DR.	DEER RIDGE DRIVE	CUL-DE-SAC	0.37	ASP	24	1		
NATHAN DR.	SPENCER HALE	DEAD END	0.14	ASP	14	3		
NAVAHO TRL.	11-E	KEN LANE	0.37	ASP	20	2		
NEBLETT RD.	OLD WITT ROAD	DEAD END	0.13	ASP	17	3		
NEEDMORE RD.	ST. CLAIR ROAD	THREE SPRINGS ROAD	1.50	ASP	22	2		
NEIL CIR.	PORTRUM DRIVE	CUL-DE-SAC	0.07	ASP	24	1		
NELSON SCHOOL RD.	ALPHA VALLEY HOME ROAD	VALLEY HOME ROAD	1.28	ASP	18	2		

			LENGTH	SURFACE	SURFACE	
ROAD	BEGINNING	ENDING	МІ	TYPE	WIDTH	CLASS
NEUHOFF RD.	ENKA HWY.	DEAD END	0.42	ASP	20	2
NEW POPLAR RIDGE RD.	OLD POPLAR RIDGE ROAD	CUL-DE-SAC	0.04	ASP	24	1
NEWBERRY ST.	GREENBRIAR ROAD	CLAUDETTE ROAD	0.08	ASP	24	2
NICELY AVE.	OLD RUSSELLVILLE PIKE	DODSON FERRY ROAD	0.13	ASP	18	2
NICHOLSON RD.	OLD RUSSELLVILLE PIKE	OLD RUSSELLVILLE PIKE	0.32	ASP	17	3
NIGHTINGALE ST.	GOLDEN DRIVE	COLLINSON FORD	0.19	ASP	24	1
NOES CHAPEL RD.	BRITT LANE	BOATMAN'S MOUNTAIN	1.25	ASP	24	1
NOLEN RD.	HOLT'S CHURCH ROAD	DEAD END	0.10	ASP	12	4
NORLAND DR.	DANBURY DRIVE	ASHFORD DRIVE	0.06	ASP	24	1
NORTH ST.	N. MOORE ROAD	DEAD END	0.07	ASP	18	2
NORTHBROOK DR.	NOES CHAPEL ROAD	DENEEN LANE	0.29	ASP	24	1
NORTHVIEW DR.	SPOUT SPRINGS	DENEEN LANE	0.37	ASP	24	1
NORTHWIND DR.	BRIGHT'S PIKE	BRIGHT'S PIKE	0.25	ASP	24	1
NORTON DR.	CORBIN DRIVE	JOANNE CIRCLE	0.39	ASP	24	1
OAK DALE LN.	BRIGHT'S PIKE	PAPERMILL ROAD	0.16	ASP	15	3
OAK TRACE DR.	STANSBERRY	CUL-DE-SAC	0.22	ASP	24	1
OAKCREST DR.	LAKE DRIVE	CUL-DE-SAC	0.10	ASP	22	2
O'DONOGHUE RD.	ENKA HWY.	DEAD END	0.21	BST	10	4
OLD CEDAR LN.	LAKESHORE ROAD	CUL-DE-SAC	0.20	ASP	18	2
OLD FORD RD.	BRIGHT'S PIKE	GRAZELAND DRIVE	0.72	ASP	22	2
OLD HIGHWAY 160	ENKA HWY.	COUNTY LINE	0.35	ASP	10	4
OLD HOLLOW RD.	SULPHUR SPRINGS	DEAD END	0.15	BST	14	3
OLD KENTUCKY RD.	BRIGHT'S PIKE ROAD	CEDAR CREEK ROAD	3.35	ASP	24	1
OLD LOWLAND RD.	ST. PAUL ROAD ST. RT. #160	ST. PAUL ROAD DEAD END	0.61	ASP	20	2
OLD OAK LN.	CENTRAL CHURCH	DEAD END	0.50	ASP	16	3
OLD POPLAR RIDGE RD.	11-E	NEW POPLAR RIDGE ROAD	0.50	ASP	20	2
OLD RUSSELLVILLE PK.	11-E	11-E	0.50	ASP	20	2
OLD STAGE RD.	BRADY ROAD	CITY LIMITS	0.32	ASP	16	3
OLD WHITE PINE RD.	DAVY CROCKETT PKWY.	CONTY LINE	2.11	ASP	22	2
OLD WITT RD.	SOUTH CUMBERLAND	DAVY CROCKETT PKWY.	1.80	ASP	22	2
ORCHARD GROVE LN.	INMAN BEND	APPLETREE CIRCLE	0.11	ASP	24	1
ORIOLE CT.	CANARY LANE	CUL-DE-SAC	0.09	ASP	24	1
OSPREY DR.	NIGHTINGALE STREET	DEAD END	0.12	ASP	24	1
OUTLOOK TRAIL	TURNER'S LANDING RD.	CUL-DE-SAC	0.37	ASP	24	1
OVERVIEW DR.	DEENA CIRCLE	EMERALD AVENUE	0.08	ASP	26	1
OXFORD CIR.	HARVEY DRIVE	CUL-DE-SAC	0.10	ASP	24	1
PANTHER CREEK RD.	CEDAR HILL ROAD	RAUN RD.	1.31	ASP	24	1
FANTIER GREEK RD.	GEDAK HILL KOAD	RAUN RD.	1.51	AGE	24	1

			LENGTH	SURFACE	SURFACE	
ROAD	BEGINNING	ENDING	МІ	TYPE	WIDTH	CLASS
PAPER MILL DR.	BRIGHT'S PIKE	DEAD END	0.18	ASP	15	3
PARK PLACE DR.	OLD KENTUCKY RD.	CUL-DE-SAC	0.17	ASP	24	1
PARK VIEW DR.	PEACE DRIVE	CUL-DE-SAC	0.53	ASP	22	2
PARKWAY CHURCH RD.	OLD KENTUCKY	DEAD END	0.17	ASP	20	2
PARKWAY DR.	OLD KENTUCKY	CUSTER DRIVE	0.28	ASP	22	2
PARRISH CIR.	JAYBIRD ROAD	JAYBIRD ROAD	0.22	ASP	22	2
PATTERSON DR.	FRANK HODGE ROAD	CUL-DE-SAC	0.12	ASP	12	4
PEACE DR.	LAKE DRIVE	COPPER RIDGE ROAD	1.03	ASP	22	2
PEARL DR.	PARKWAY DRIVE	DEAD END	0.05	ASP	22	2
PEMBROOK DR.	WINDSOR ROAD	BRIGHTON LANE	0.36	ASP	22	1
PENDLETON AVE.	HOLDWAY STREET	SYKES ROAD	0.25	ASP	22	2
PHILLIP LN.	ALISHA AVE.	CUL-DE-SAC	0.19	ASP	24	1
PHYLLIS	GLENN DRIVE	ANDREW CIRCLE	0.32	ASP	22	2
PIERCE DR. W.	BYRON DRIVE	LEBANON CHURCH ROAD	0.48	ASP	24	1
PILGRAM RD.	NOES CHAPEL ROAD	DEAD END	0.18	ASP	12	4
PIN OAK DR.	SEVEN OAKS DRIVE	CUL-DE-SAC	0.27	ASP	24	1
PINE BARREN DR.	MOUNTAIN LAUREL	CUL-DE-SAC	0.27	ASP	24	1
PINE BROOKE RD.	SULPHUR SPRINGS ROAD	SOUTH CUMBERLAND	1.22	ASP	24	1
PINEWOOD CIR.	BULLARD DRIVE	BULLARD DRIVE	1.12	ASP	24	1
PINKNEY CIR.	THOMASON LANE	DEAD END	0.08	ASP	20	2
PLANTATION DR.	BRIGHT'S PIKE	BRIGHT'S PIKE	0.66	ASP	24	1
PLEAS SENTER RD.	LEBANON CHURCH ROAD	DEAD END	0.13	ASP	22	2
PLEASANT RIDGE RD.	ALPHA VALLEY HOME	COUNTY LINE	0.47	ASP	20	2
PLEASANT VIEW DR.	PRATT ROAD	ALLEN ROAD	0.51	ASP	24	1
PLUM CT.	CHERRYBROOK	DEAD END	0.08	ASP	24	1
POINTE DR.	RINES ROAD	CUL-DE-SAC	0.46	ASP	24	4
PONDER DR.	GREENBRIAR ROAD	COUNTY LINE	0.18	ASP	24	1
POPLAR SPRINGS RD.	CEDAR HILL ROAD	CUL-DE-SAC	0.39	ASP	20	2
PORTRUM DR.	SUSONG DRIVE	CUL-DE-SAC	0.12	ASP	24	1
POTTER RD.	SUBLETT ROAD	DEAD END	0.21	BST	10	4
POWERS RD.	LEEPERS FERRY	COUNTY LINE	0.54	ASP	24	1
PRATT RD.	LAKESHORE ROAD	CEDAR HILL ROAD	1.44	ASP	22	2
PRESIDENT CIR.	PLEASANT VIEW DRIVE	CUL-DE-SAC	0.08		22	2
PRIMROSE CIR.	GREENBRIAR ROAD	CUL-DE-SAC	0.06	ASP	24	1
PRISCILLA ST.	KIDWELL RIDGE ROAD	TERRI STREET	0.20	ASP	18	2
PRYOR'S PASSING	LONNIE CIRCLE	CUL-DE-SAC	0.19	ASP	24	1
PULLEN RD.	STAGECOACH ROAD	WARRENSBURG ROAD	1.25	ASP	19	2
I OLLEN ND.	STACLOOACHINOAD		1.20	AOI	15	<u> </u>

			LENGTH	SURFACE	SURFACE	
ROAD	BEGINNING	ENDING	MI	TYPE	WIDTH	CLASS
QUENTIN CIR.	CORBIN DRIVE	CUL-DE-SAC	0.08	ASP	24	1
RAINBOW CIR.	RODDY DRIVE	DEAD END	0.17	ASP	26	1
RALPH RAY RD.	MOUNTAIN VALEY	STAGECOACH	1.40	ASP	20	2
RAMBLIN RD.	WENDY CIRCLE	CITRUS LANE	0.34	ASP	24	1
RAMONA CIRCLE	RUTHENA CIRCLE	CUL-DE-SC	0.20	ASP	24	1
RANDOLPH DR.	ENGLISH STREET	CUL-DE-SAC	0.34	ASP	20	2
RARITAN DR.	FISH HATCHERY	DEAD END	0.25	ASP	18	2
RAUN RD.	PANTHER CREEK	PANTHER CREEK	0.15	ASP	12	4
RAVEN RD.	OLD KENTUCKY	CUL-DE-SAC	0.25	ASP	20	2
RAVENWOOD DR.	COTTONWOOD LANE	WOODWAY DRIVE	0.68	ASP	24	1
REBECCA LN.	SHAVER DRIVE	BARBARA DRIVE	0.20	ASP	24	1
RED BIRD ST.	INMAN BEND	CUL-DE-SAC	0.20	ASP	24	1
RED BUD DR.	COTTONWOOD LANE	RED OAK DRIVE	0.10	ASP	24	1
RED DR.	PARK PLACE DR.	CUL-DE-SAC	0.04	ASP	24	1
RED FOX AVE.	SULPHUR SPRINGS	SYKES ROAD	0.19	ASP	24	1
RED OAK DR.	PINEWOOD CIRCLE	BRENTWOOD DRIVE	0.26	ASP	26	1
REEDS CHAPEL RD.	DAVID CROCKETT PARKWAY	JAYBIRD	1.99	ASP	22	2
REGGIE DR.	BOUNDS DRIVE	DEAD END	0.10	ASP	22	2
REMMINGTON DR.	LONESOME OAK	CUL-DE-SAC	0.34	ASP	24	1
RENO DR.	JENNY LANE	DEAD END	0.09	ASP	17	3
REX DR.	KEN LANE	LAKESHORE ROAD	0.14	ASP	22	2
REYNOLDS RD.	TOM TREECE ROAD	DEAD END	0.32	ASP	13	4
RHETT CIR.	SCARLETT DRIVE	SCARLETT DRIVE	0.25	ASP	14	1
RIDGEMONT DR.	CHRISTMAS DRIVE	LECONTE	0.35	ASP	26	1
RINES RD.	POINTE DRIVE	LEBANON CHURCH	0.30	ASP	18	2
RIPPETOE AVE.	HOLDWAY STREET	SYKES ROAD	0.30	ASP	22	2
RITA CIR.	WILDERNESS	CUL-DE-SAC	0.26	ASP	22	2
RIVER PATH	SPENCER HALE RD.	FISHING ROD LN.	0.49	ASP	24	1
RIVER RD.	SPENCER HALE	COUNTY LINE	1.44	ASP	22	2
RIVER VIEW DR.	BEECHHURST AVENUE	ST. PAUL ROAD	0.38	ASP	20	2
ROBERT WATKINS RD.	TARR ROAD	COUNTY LINE	0.21	ASP	20	2
ROBIN CIR.	ROBINSON CREEK ROAD	ROBINSON CREEK ROAD	0.86	ASP	18	2
ROBINSON CREEK RD.	SPRINGVALE ROAD	FISH HATCHERY ROAD	1.11	ASP	20	2
ROBLEE RD.	SOUTH CUMBERLAND	DUGGAN ROAD	0.05	ASP	24	-
ROCK CHURCH RD.	LORINO PARK ROAD	CARROLL ROAD	0.13	ASP	16	3
ROCKY TOP DR.	DAMASCUS CIRCLE	DEAD END	0.07	ASP	18	2
RODDY DR.	COUNTRY ROAD	DEAD END	0.85	ASP	24	1
ROE JUNCTION RD.	VALLEY HOME ROAD	SULPHUR SPRINGS	0.67	ASP	22	2
NOE SONOTION ND.			0.07	701	~~	2

ROAD	BEGINNING	ENDING	LENGTH MI	SURFACE TYPE	SURFACE WIDTH	CLASS
RONALD DR.	GREENBRIAR ROAD	JERRY DRIVE	0.64	ASP	24	1
ROOSEVELT DR.	NELSON SCHOOL ROAD	DEAD END	0.17	ASP	18	2
ROSA CIR.	ELGIN DRIVE	ELGIN DRIVE	0.40	ASP	21	2
ROTHERFIELD CT.	WELLINGTON BLVD.	CUL-DE-SAC	0.05	ASP	24	1
ROUSE RD.	OLD WHITE PINE	SPENCER HALE	1.12	ASP	22	2
ROY POTTER RD.	N. 2ND STREET	DODSON FERRY ROAD	0.13	ASP	16	3
ROY ROGERS RD.	SLOAT CIRCLE	SPARKS LANE	0.08	BST	14	3
RUSTIC CIR.	PINE BARREN ROAD	CUL-DE-SAC	0.06	ASP	24	1
RUTHENA CIR.	MUSSER ROAD	CUL-DE-SAC	0.72	ASP	24	1
RYDER LN.	S. ECONOMY ROAD	THOMAS R. JAMES DRIVE	0.14	ASP	24	1
SAGEWOOD DR.	SEQUOYAH DRIVE	SEQUOYAH DRIVE	0.41	ASP	24	1
SALEM AVE.	NORTH 2ND STREET	DODSON FERRY ROAD	0.14	ASP	14	3
SALINA'S LN.	MAPLE VALLEY ROAD	SAN FRANCISCO DRIVE	0.25	BST	17	3
SAM ADAMS RD.	WHITE OAK GROVE ROAD	DEAD END	0.29	BST	16	3
SAM KING LN.	ENKA HIGHWAY	DEAD END	0.12	ASP	12	4
SAN FRANCISCO DR.	SALINA'S DRIVE	SALINA'S DRIVE	0.30	BST	18	2
SANDERS AVE.	OLD POPLAR RIDGE ROAD	MARIE STREET	0.17	ASP	24	1
SANDERS AVE. W.	MARIE STREET	KEN LANE	0.08	ASP	18	2
SANORIA LN.	JAYBIRD ROAD	DEAD END	0.11	ASP	14	3
SARAH WAY	CHRISTINE LANE	CUL-DE-SAC	0.05	ASP	24	1
SAVANNAH DR.	LEEANN DRIVE	SLOP CREEK ROAD	0.34	ASP	24	1
SAWYERS RD.	PINE BROOKE ROAD	DEAD END	0.25	ASP	17	3
SCARLETT DR.	KIDWELL RIDGE ROAD	DEAD END	0.65	ASP	24	1
SCARLETT OAK DR.	STANSBERRY	CUL-DE-SAC	0.24	ASP		1
SCENIC LAKE CIR.	COPPER RIDGE ROAD	COPPER RIDGE ROAD	0.62	ASP	25	1
SCOTTIE CIR.	LOWE DRIVE	LOWE DRIVE	0.17	ASP	18	2
SEAGLE LN.	FISH HATCHERY ROAD	CUL-DE-SAC	0.19	ASP	12	4
SEAL-BROOKS RD.	SHIELDS FERRY ROAD	DEAD END	0.15	ASP	16	3
SEALS LN.	HERRON ROAD	RARITAN ROAD	0.08	ASP	18	2
SECOND ST. N.	LUTHER PROFFIT ROAD	THREE SPRINGS ROAD	0.52	ASP	15	3
SENATOR CIR.	PLEASANT VIEW DRIVE	DEAD END	0.06		22	2
SEQUOYAH DR.	OLD WITT ROAD	SOUTH CUMBERLAND STREET	0.68	ASP	24	1
SEVEN OAKS DR.	ESSEX LANE	PANTHER CREEK ROAD	1.38	ASP	24	1
SEVILLE RD.	DUGGAN DRIVE	CUL-DE-SAC	0.24	ASP	24	4
SHADOW LN.	SAN FRANCISCO DRIVE	DEAD END	0.06		18	2
SHADOW WOOD LN.	HICKORY SHADOW DRIVE	HICKORY VIEW DRIVE	0.36	ASP	24	1
SHADOWLAND WAY	SHADOW WOOD LANE	CUL-DE-SAC	0.06	ASP	24	1

ROAD BEGINNING ENDING NU TYPE WOTH CLASS SHADOWODD STOREHENGE CULDE-SAC 0.07 ASP 24 1 SHADV GROVE RD. WOOD DALE ROAD DEAD END 0.03 ASP 20 2 SHANDK RD. JAYBIRD ROAD DEAD END 0.27 ASP 14 3 SHANNONS LITTLE KINN. JAYBIRD ROAD DEAD END 0.25 ASP 16 2 SHARON CIR. LOWE DRIVE LOWE DRIVE 0.66 ASP 24 1 SHELLA CT. BARBARA DRIVE CULDE-SAC 0.13 ASP 24 1 SHIRLEY LN. CASTAIN DRIVE DEAD END 0.35 ASP 24 1 SILVER ROX TRAL COTTON TALLANE CHEROKEE DRIVE 0.08 ASP 24 1 SHIRLEY LN. CASTAIN DRIVE DEAD END 0.08 ASP 24 1 SILVER ROX TRALL COTTON TALLANE CULDE-SAC 0.17 ASP 24				LENGTH	SURFACE	SURFACE	
SHADV GROVE RD. WOOD DALE ROAD DEAD END 0.03 ASP 20 2 SHANDEE LN. ISAAC AVENUE CUL-DE-SAC 0.26 ASP 24 1 SHANDON SLITLE MTN. JAYBIRD ROAD DEAD END 0.27 ASP 14 3 SHANDON SLITLE MTN. JAYBIRD ROAD JAYBIRD ROAD 0.26 ASP 18 2 SHAVER DR. LOWE DRIVE LOWE DRIVE 0.25 ASP 18 2 SHAVER DR. LOWE DRIVE BARBARA DRIVE 0.46 ASP 24 1 SHIELDS FERRY RD. SPOUT SPRINGS ROAD DEAD END 0.35 ASP 24 1 SHIRLEY LN. CASTAN DRIVE CHEROKEE DRIVE 0.06 ASP 21 2 SIGMON ST. CONRAD DRIVE CHEROKEE DRIVE 0.06 ASP 24 1 SILVER KOX TRAIL COTTO TAIL LANE CULNOS NFORD ROAD 0.35 ASP 24 1 SILVER KYL N WARRENSBURG ROAD CULNESAC 0.13	ROAD	BEGINNING	ENDING	МІ	TYPE	WIDTH	CLASS
SHANDEE LN. ISAAC AVENUE CUL-DE-SAC 0.26 ASP 24 1 SHANNON RD. JAYBIRD ROAD DEAD END 0.27 ASP 14 3 SHANNON RD. JAYBIRD ROAD JAYBIRD ROAD 0.86 ASP 14 3 SHARON CIR. LOWE DRIVE LOWE DRIVE 0.25 ASP 18 2 SHARON CIR. 11-E BARBARA DRIVE 0.66 ASP 24 1 SHELLO T. BARBARA DRIVE CUL-DE-SAC 0.13 ASP 24 1 SHIELDS FERRY RD. SPOUT SPRINGS ROAD DEAD END 0.36 ASP 21 2 SILVER SKY LN. CASTAND DRIVE CHEROKEE DRIVE 0.06 ASP 24 1 SILVER SKY LN. WARRENSBURG ROAD CUL-DE-SAC 0.17 ASP 24 1 SILVER SKY LN. WARRENSBURG ROAD DEAD END 0.38 BST 16 3 SILVER SKY LN. WARRENSBURG ROAD CUL-DE-SAC 0.17 ASP </td <td>SHADOWWOOD</td> <td>STONEHENGE</td> <td>CUL-DE-SAC</td> <td>0.07</td> <td>ASP</td> <td>24</td> <td>1</td>	SHADOWWOOD	STONEHENGE	CUL-DE-SAC	0.07	ASP	24	1
SHANNON RDJAYBIRD ROADDEAD0.27ASP1.43SHANNON'S LITTLE MTN.JAYBIRD ROADJAYBIRD ROAD0.85ASP173SHARON CIR.LOWE DRIVELOWE DRIVE0.26ASP182SHAVER DR.11-EBARBARA DRIVE0.26ASP241SHEILA CT.BARBARA DRIVEOLUDE-SAC0.13ASP241SHIELDS FERRY RD.SPOUT SPRINGS ROADDEAD END0.36ASP232SHINEDNE RRO.SILVER FOR VADDOTT YLIMTS2.75ASP232SILVER FOX TRAILCOTON TAIL LANEDEAD END0.36ASP241SILVER FOX TRAILCOTON TAIL LANECOLLINSON FOR DROAD0.36ASP241SILVER SKY LN.WARRENSBURG ROADCULDE-SAC0.36ASP241SILVER SKY LN.ERNENVOOD CHURCH ROADDEAD END0.39BST163SKY HIGH CT.SILVER SKY LANECULDE-SAC0.11ASP173SLOD CREEK RD.SILVER SKY LANECULDE-SAC0.11ASP143SLOD CREEK RD.SILVER SKY LANECULDE-SAC0.11ASP143SLOD CREEK RD.SILVER SKY LANECULDE-SAC0.11ASP143SLOD CREEK RD.SILVER SKY LANECULDE-SAC0.11ASP143SLOD CREEK RD.SILVER SKY LANECULDE-SAC0.11ASP143 <tr<< td=""><td>SHADY GROVE RD.</td><td>WOOD DALE ROAD</td><td>DEAD END</td><td>0.03</td><td>ASP</td><td>20</td><td>2</td></tr<<>	SHADY GROVE RD.	WOOD DALE ROAD	DEAD END	0.03	ASP	20	2
SHANNON'S LITTLE MTN. JAYBIRD ROAD JAYBIRD ROAD JAYBIRD ROAD 0.85 ASP 17 3 SHARON CIR. LOWE DRIVE LOWE DRIVE 0.25 ASP 14 1 SHARON CIR. LOWE DRIVE LOWE DRIVE 0.25 ASP 24 1 SHELDS FERRY RD. BARBARA DRIVE CULDE'SAC 0.13 ASP 24 1 SHIELDS FERRY RD. SOLUTE SPRINGS ROAD DEAD END 0.35 ASP 23 2 SHIRLEY LN. CASTAIN DRIVE DEAD END 0.06 ASP 20 2 SILVER RY VIN. WARENSBURG ROAD CULDE'SAC 0.17 ASP 24 1 SILVER RY VIN. WARENSBURG ROAD CULDE-SAC 0.17 ASP 24 1 SILVER SKY VIN. SILVER SKY LANE CULDE-SAC 0.17 ASP 24 1 SILVER SKY UN. SILVER SKY LANE CULDE-SAC 0.16 BST 16 3 SIOAT CIR. LANE STREET 11-E	SHANDEE LN.	ISAAC AVENUE	CUL-DE-SAC	0.26	ASP	24	1
SHARON CIR. LOWE DRIVE LOWE DRIVE 0.25 ASP 18 2 SHAVER DR. 11-E BARBARA DRIVE 0.66 ASP 24 1 SHAVER DR. 11-E BARBARA DRIVE 0.13 ASP 24 1 SHIELD CT. BARBARA DRIVE CUL-DE-SAC 0.13 ASP 24 1 SHIELD STERRY RD. SILVER CITY ROAD CITY LIMITS 2.75 ASP 24 1 SHIRLEY LN. CASTAIN DRIVE DEAD END 0.06 ASP 21 2 SIGMON ST. CONRAD DRIVE CHEROKEE DRIVE 0.88 ASP 24 1 SILVER FOX TRAIL COTTO TAIL LANE COLLIDO-SAC 0.17 ASP 24 1 SILVER FOX TRAIL CONRAD DRIVE DLAD END 0.39 BST 16 3 SILVER ROX SILVER SKY LN. WARENSBURG ROAD CUL-DE-SAC 0.16 BST 16 3 SILOP CREEK RD. SILVER SKY LANEN SILVER CITY 2.	SHANNON RD.	JAYBIRD ROAD	DEAD END	0.27	ASP	14	3
SHAVER DR. 11-E BARBARA DRIVE 0.66 ASP 24 1 SHELLA CT. BARBARA DRIVE CUL-DE-SAC 0.13 ASP 24 1 SHELLDS FERRY RD. SPOUTS SPRINGS ROAD DEAD END 0.35 ASP 24 1 SHINDONE RD. SILVER CITY ROAD CITY LIMITS 2.75 ASP 23 2 SIGMON ST. CONRAD DRIVE DEAD END 0.66 ASP 21 2 SIGMON ST. CONRAD DRIVE CHEROKEE DRIVE 0.08 ASP 24 1 SILVER SKY LIN. WARENSBURG ROAD CUL-DE-SAC 0.17 ASP 24 1 SILVER SKY LIN. WARENSBURG ROAD CUL-DE-SAC 0.08 ASP 24 1 SILVER SKY LIN. VARENSBURG ROAD CUL-DE-SAC 0.08 ASP 24 1 SILVER KY LIN. VARENSBURG ROAD CUL-DE-SAC 0.11 ASP 24 1 SILOAT CIR. LANE STREET 11-E DEAD END <td< td=""><td>SHANNON'S LITTLE MTN.</td><td>JAYBIRD ROAD</td><td>JAYBIRD ROAD</td><td>0.85</td><td>ASP</td><td>17</td><td>3</td></td<>	SHANNON'S LITTLE MTN.	JAYBIRD ROAD	JAYBIRD ROAD	0.85	ASP	17	3
SHEILA CT. BARBARA DRIVE CUL-DE-SAC 0.13 ASP 24 1 SHIELA CT. SPOUT SPRINGS ROAD DEAD END 0.35 ASP 24 1 SHIELA CT. SILVER CITY ROAD CITY LIMITS 2.75 ASP 23 2 SHINBORK RD. SILVER ROAD CASTAIN DRIVE DEAD END 0.66 ASP 21 2 SIGMON ST. CONRAD DRIVE CHEROKEE DRIVE 0.08 ASP 24 1 SILVER ROX TRAIL COTTON TAIL LANE CUL-DE-SAC 0.17 ASP 24 1 SILVER ROX TRAIL COTTON TAIL LANE CUL-DE-SAC 0.08 ASP 24 1 SILVER RYLIN. WARRENSBURG ROAD DEAD END 0.39 BST 16 3 SLOP CREEK RD. SILVER SKY LANE CUL-DE-SAC 0.08 ASP 24 1 SMOKY MOUNTAIN CT. TURNENSERGAD DEAD END 0.59 ASP 11 4 SNOFER ND. MARENSBURG ROAD DEAD END </td <td>SHARON CIR.</td> <td>LOWE DRIVE</td> <td>LOWE DRIVE</td> <td>0.25</td> <td>ASP</td> <td>18</td> <td>2</td>	SHARON CIR.	LOWE DRIVE	LOWE DRIVE	0.25	ASP	18	2
SHIELDS FERRY RD. SPOUT SPRINGS ROAD DEAD END 0.35 ASP 24 1 SHINBONE RD. SILVER CITY ROAD CITY LIMITS 2.75 ASP 23 2 SHIRLEY LN. CASTAIN DRIVE DEAD END 0.06 ASP 21 2 SIGMON ST. CONRAD DRIVE CHEROKEE DRIVE 0.08 ASP 20 2 SILVER STY IN. WARRENSBURG ROAD CLUE-SAC 0.17 ASP 24 1 SKEY HIGH CT. SILVER STY LANE CUL-DE-SAC 0.08 ASP 24 1 SKEY HIGH CT. SILVER STY LANE CUL-DE-SAC 0.08 ASP 24 1 SKEY HIGH CT. SILVER STY LANE CUL-DE-SAC 0.08 ASP 24 1 SILOAT CIR. LANE STREET 11-E 0.16 BST 16 3 SIOP CREEK RD. SHINBONE ROAD CLU-DE-SAC 0.11 ASP 24 1 SMOKY MOUNTAIN CT. TURNER'S LINDING RD. CLU-DE-SAC 0.11 </td <td>SHAVER DR.</td> <td>11-E</td> <td>BARBARA DRIVE</td> <td>0.66</td> <td>ASP</td> <td>24</td> <td>1</td>	SHAVER DR.	11-E	BARBARA DRIVE	0.66	ASP	24	1
SHINBONE RD. SILVER CITY ROAD CITY LIMITS 2.75 ASP 23 2 SHIRLEY LN. CASTAIN DRIVE DEAD END 0.06 ASP 21 2 SILVER FOX TRAIL COTTON TAIL LANE COLLINSON FORD ROAD 0.35 ASP 24 1 SILVER SKY LN. WARENSBURG ROAD CUL-DE-SAC 0.17 ASP 24 1 SKEEN RD. FERNWOOD CHURCH ROAD DEAD END 0.39 BST 16 3 SKT HIGH CT. SILVER SKY LANE CUL-DE-SAC 0.08 ASP 24 1 SLOAT CIR. LANE STREET 11-E 0.16 BST 16 3 SUOP CREEK RD. SHINBONE ROAD SILVER STACK 0.08 ASP 24 1 SMOKY MOUNTAIN CT. TURNER'S LANDING RD. CUL-DE-SAC 0.08 ASP 12 24 SMOKY MOUNTAIN CT. TURNER'S LANDING RD. CUL-DE-SAC 0.11 ASP 16 3 SMOKY MOUNTAIN CT. TURNER'S LANDING RD. CUL	SHEILA CT.	BARBARA DRIVE	CUL-DE-SAC	0.13	ASP	24	1
SHIRLEY LN.CASTAIN DRIVEDEAD END0.06ASP212SIGMON ST.CONRAD DRIVECHEROKEE DRIVE0.08ASP202SILVER FOX TRAILCOTTON TAIL LANECULINSON FORD ROAD0.33ASP241SILVER FOX TRAILWARRENSBURG ROADCUL-DE-SAC0.17ASP241SILVER SKY LN.FERNWOOD CHURCH ROADDEAD END0.39BST163SKY HIGH CT.LIVER SKY LANECUL-DE-SAC0.08ASP241SLOAT CIR.LANE STREET11-E0.16BST163SLOAT CIR.LANE STREETSILVER CITY2.56ASP222SMOKEY VIEW DR.COX DRIVEBADD DRIVE0.14ASP241SMOKEY VIEW DR.OXA DALE LANEPAREMILL DRIVE0.13ASP163SMOYEL AKE DR.OAR DALE LANEPAREMILL DRIVE0.13ASP144SMOYEL AKE DR.OAR DALE LANEPAREMILL DRIVE0.13ASP143SOLDON RIDGE WAYBOAT LAUNCH RDLORINO PARK ROAD0.25ASP143SOUTH FOINTE DR.CUL-DE-SAC0.14ASP241SOUTH ST.HEOLD RUSSELLVILLE PIKE0.66ASP143SOUTH ST.MORRIS BLVD.LORINO PARK ROAD1.16ASP202SOUTH ST.HEOLD RUSSELLVILLE PIKE0.66ASP241SOUTH ST.H	SHIELDS FERRY RD.	SPOUT SPRINGS ROAD	DEAD END	0.35	ASP	24	1
SIGMON ST. CONRAD DRIVE CHEROKEE DRIVE 0.08 ASP 20 2 SILVER FOX TRAIL COTTO TAIL LANE COLLINSON FORD ROAD 0.35 ASP 24 1 SILVER STY LN. WARRENSBURG ROAD CULDE-SAC 0.17 ASP 24 1 SKH IGH CT. SILVER STY LANE CULDE-SAC 0.08 ASP 24 1 SLOAT CR. LANE STREET 11-E 0.16 BST 16 3 SLOP CREEK RD. SHINBONE ROAD SILVER CITY 2.56 ASP 22 2 SMOKY MOUNTAIN CT. TURNER'S LANDING RD. CUL-DE-SAC 0.11 ASP 16 3 SNOKY MOUNTAIN CT. TURNER'S LANDING RD. CUL-DE-SAC 0.13 ASP 16 3 SNUPER RD. OAK DALE LANE PAPERMILL DRIVE 0.13 ASP 14 3 SOLOMON RIDGE WAY BOAT LAUNCH RD HARDOR VIEW DR. 0.17 ASP 24 1 SOUTH POINTE DR. MORRIS BLVD. LORINO	SHINBONE RD.	SILVER CITY ROAD	CITY LIMITS	2.75	ASP	23	2
SILVER FOX TRAILCOTTON TAIL LANECOLLINSON FORD ROAD0.35ASP241SILVER SKY LN.WARRENSBURG ROADCUL-DE-SAC0.17ASP241SKEEN RD.FERNWOOD CHURCH ROADDEAD END0.38ASP241SLOAT CIR.SILVER SKY LANECUL-DE-SAC0.08ASP241SLOAT CIR.LANE STREET11-E0.16BST163SLOP CREEK RD.SILVER ROADSILVER CITY2.56ASP222SMOKEY VIEW DR.FOX DRIVEBRADY DRIVE0.14ASP173SMOKY MOUNTAIN CT.TURNER'S LANDING RD.CUL-DE-SAC0.11ASP241SMOYELAKE DR.OAK DALE LANEPAPERMILL DRIVE0.13ASP163SNOVELAKE DR.OAK DALE LANELORINO PAR ROAD0.25ASP19241SOLOTON RIDGE WAYBOAT LAUNCH RDHARBOR VIEW DR.0.14ASP241SOUTH FOINTE DR.UEST POINTE DRIVECUL-DE-SAC0.14ASP241SOUTH ST.HARBOR VIEW DR.0.14ASP241SOUTH ST.UEST POINTE DRIVECUL-DE-SAC0.14ASP241SOUTH ST.HARBOR VIEW DR.0.14ASP241SOUTH FORK CIR.SPENCER HALE ROADSPENCER HALE ROAD1.22ASP241SOUTH FORK CIR.SPENCER HALE ROADSPENCER HALE ROAD1.22ASP242<	SHIRLEY LN.	CASTAIN DRIVE	DEAD END	0.06	ASP	21	2
SILVER SKY LN. WARRENSBURG ROAD CUL-DE-SAC 0.17 ASP 24 1 SKEEN RD. FERNWOOD CHURCH ROAD DEAD 0.39 BST 16 3 SKY HIGH CT. SILVER SKY LANE CUL-DE-SAC 0.08 ASP 24 1 SLOAT CIR. LANE STREET 11-E 0.16 BST 16 3 SMOKY MOUNTAIN CT. TURNER'S LANDING RD. CUL-DE-SAC 0.11 ASP 17 3 SMOKY MOUNTAIN CT. TURNER'S LANDING RD. CUL-DE-SAC 0.11 ASP 16 3 SNOVER LAKE DR. OAK DALE LANE PAPERMILL DRIVE 0.13 ASP 16 3 SNYDER RD. MORRIS BLVD. LORINO PARK ROAD 0.25 ASP 11 4 SOUTH POINTE DR. WEST POINTE DRIVE CUL-DE-SAC 0.14 ASP 24 1 SOUTHFONTER R. LAKINS DRIVE SOUTH CUMBERLAND 0.11 ASP 24 1 SOUTH FORK CIR. SPENCER HALE ROAD SPENCER	SIGMON ST.	CONRAD DRIVE	CHEROKEE DRIVE	0.08	ASP	20	2
SKEEN RD.FERNWOOD CHURCH ROADDEAD END0.39BST163SKY HGH CT.SILVER SKY LANECU-DE-SAC0.08ASP241SLOAT CIR.LANE STREET11-E0.16BST163SLOP CREEK RD.SHINBONE ROADSILVER CITY2.56ASP222SMOKEY VIEW DR.FOX DRIVEBRADY DRIVE0.14ASP173SMOKY MOUNTAIN CT.TURNER'S LANDING RD.CU-DE-SAC0.11ASP241SMYTH TRAILWARENSBURG ROADDEAD END0.59ASP114SNOWFLAKE DR.OAK DALE LANEPAPERMILL DRIVE0.13ASP163SNOWFLAKE DR.OAK DALE LANELORINO PARK ROAD0.25ASP192SOUTHON RIDGE WAYBOAT LAUNCH RDHARBOR VIEW DR.0.17ASP241SOUTH FOINTE DR.WEST POINTE DRIVECUL-DE-SAC0.14ASP241SOUTH FOINTE DR.MILINOCH RDHARBOR VIEW DR.0.17ASP241SOUTH FOINTE DRIVECUL-DE-SAC0.14ASP241SOUTH FOINTE DRIVESOUTH CUNE RELAND0.11ASP241SOUTHERN TER.LAKINS DRIVESOUTH CUMBERLAND1.12ASP222SOUTH FOINTE DRIVENEGRE ROADDEAD END1.15ASP2322SOUTH FOINTE DRIVEDEAD END0.16BST1.633SOUTH FOINT	SILVER FOX TRAIL	COTTON TAIL LANE	COLLINSON FORD ROAD	0.35	ASP	24	1
SKY HIGH CT.SILVER SKY LANECUL-DE-SAC0.08ASP241SLOAT CIR,LANE STREET1-60.6BST1.63SLOP CREEK RD,SHINBONE ROADSILVER CITY2.56ASP222SMOKEY VIEW DR,FOX DRIVEBRADY DRIVE0.14ASP173SMOKEY VIEW DR,TURRER'S LANDING RD.CUL-DE-SAC0.11ASP241SMYTH TRAILWARENSBURG ROADDEAD END0.59ASP114SNOWFLAKE DR.OAK DALE LANEPAPERMILL DRIVE0.13ASP163SNOWELAKE DR.OAK DALE LANEPAPERMILL DRIVE0.13ASP241SOLOMON RIDGE WAYBOAT LAUNCH RDHARBOR VIEW DR.0.17ASP241SOUTH FDR.WEST POINTE DRIVEOLD RUSSELLVILLE PIKE0.06ASP143SOUTHERN TER.LAKINS DRIVESOUTH CUMBERLAND0.11ASP241SOUTHFORK CIR.SPENCER HALE ROADDEAD END0.11ASP241SOUTHFORK CIR.MCBRIDE ROADDEAD END0.11ASP241SOUTHFORK CIR.MCBRIDE ROADDEAD END0.16BST163SPANGLE RD.MCBRIDE ROADDEAD END0.16BST163SPANGLE RD.MCBRIDE ROADDEAD END0.16BST163SPENCER HALE RD.SPINGVALE ROADDEAD END0.04ASP222 <td< td=""><td>SILVER SKY LN.</td><td>WARRENSBURG ROAD</td><td>CUL-DE-SAC</td><td>0.17</td><td>ASP</td><td>24</td><td>1</td></td<>	SILVER SKY LN.	WARRENSBURG ROAD	CUL-DE-SAC	0.17	ASP	24	1
SLOAT CIR.LANE STREET11-E0.16BST163SLOP CREEK RD.SHINBONE ROADSLUER CITY2.56ASP222SMOKY VIEW DR.FOX DRIVEBRADY DRIVE0.14ASP173SMOKY MOUNTAIN CT.TURNER'S LANDING RD.CUL-DE-SAC0.11ASP144SMYTH TRAILWARENSBURG ROADDEAD END0.59ASP114SNOWFLAKE DR.OK DALE LANEPAPERMILL DRIVE0.13ASP163SNYDER RD.MORRIS BLVD.LORINO PARK ROAD0.25ASP1921SOLOMON RIDGE WAYBOAT LAUNCH RDHARBOR VIEW DR.0.17ASP241SOUTH POINTE DR.WEST POINTE DRIVECUL-DE-SAC0.14ASP241SOUTH ST.11EOLD RUSSELL/ULLE PIKE0.06ASP143SOUTH FORK CIR.SPENCER HALE ROADSPENCER HALE ROAD1.12ASP222SPANGLE RD.MCBRIDE ROADDEAD END1.15ASP2022SPANGLE RD.SPENCER HALE ROADDEAD END1.15ASP2322SPANGLE RD.GULF STREETDEAD END0.06ASP163SPENCER RD.GULF STREETDEAD END1.15ASP2322SPANGLE RD.GULF STREETDEAD END0.06ASP163SPITZER RD.GULF STREETDEAD END0.06ASP232	SKEEN RD.	FERNWOOD CHURCH ROAD	DEAD END	0.39	BST	16	3
SLOP CREEK RD.SHINBONE ROADSILVER CITY2.56ASP222SMOKEY VIEW DR.FOX DRIVEBRADY DRIVE0.14ASP173SMOKY MOUNTAIN CT.TURNER'S LANDING RD.CUL-DE-SAC0.11ASP241SMYTH TRAILWARRENSBURG ROADDEAD END0.59ASP114SNOWFLAKE DR.OAK DALE LANEPAPERMILL DRIVE0.13ASP163SNYDER RD.MORRIS BLVD.LORINO PARK ROAD0.25ASP192SOLOMON RIDGE WAYBOAT LAUNCH RDHARBOR VIEW DR.0.17ASP241SOUTH POINTE DR.WEST POINTE DRIVEOLD RUSSELLVILLE PIKE0.06ASP143SOUTHFORK CIR.SPENCER HALE ROADOLT UABERLAND0.11ASP241SOUTHFORK CIR.SPENCER HALE ROADSPENCER HALE ROAD1.22ASP222SPANGLE RD.MCBRIDE ROADDEAD END1.15ASP2022SPANKS LN.MCBRIDE ROADDEAD END1.15ASP2322SPANKS LN.SPENCER HALE ROADCOUNTY LINE4.06ASP2322SPITZER RD.GULF STREETDEAD END0.04ASP163SPOUT SPRINGS RD.BOATMAN'S MOUNTAIN ROADHILL TRAIL1.21ASP241SPOUT SPRINGS RD.GUL BRIGHT'S PIKE0.45ASP241STACY AVE.NORTHVIEV DRIVEDLD BRIGHTS PI	SKY HIGH CT.	SILVER SKY LANE	CUL-DE-SAC	0.08	ASP	24	1
SMOKEY VIEW DR.FOX DRIVEFOX DRIVEBRADY DRIVE0.14ASP173SMOKEY VIEW DR.TURNER'S LANDING RD.CUL-DE-SAC0.11ASP241SMYTH TRAILWARRENSBURG ROADDEAD END0.59ASP114SNOWFLAKE DR.OAK DALE LANEPAPERMILL DRIVE0.13ASP163SNYDER RD.MORRIS BLVD.LORINO PARK ROAD0.25ASP192SOLOMON RIDGE WAYBOAT LAUNCH RDHARBOR VIEW DR.0.17ASP241SOUTH POINTE DR.WEST POINTE DRIVECUL-DE-SAC0.14ASP241SOUTH ST.11EOLD RUSSELLVILLE PIKE0.06ASP143SOUTHFORK CIR.SPENCER HALE ROADSPENCER HALE ROAD1.12ASP222SPANGLE RD.MCBRIDE ROADDEAD END1.15ASP202SPANGLE RD.MCBRIDE ROADDEAD END1.15ASP202SPANGLE RD.MCBRIDE ROADDEAD END1.15ASP202SPANGLE RD.SPRIDER CADDCOUNTY LINE4.06ASP163SPENCER HALE ROADCOUNTY LINE4.06ASP241SPENCER RD.GULF STREETDEAD END0.04ASP163SPOUT SPRINGS RD.BOATMAN'S MOUNTAIN ROADHILL TRAIL1.21ASP222SPRING CREEK RD.OLD BRIGHT'S PIKEOLD BRIGHT'S PIKE0.45ASP24<	SLOAT CIR.	LANE STREET	11-E	0.16	BST	16	3
SMOKY MOUNTAIN CT.TURNER'S LANDING RD.CUL-DE-SAC0.11ASP241SMYTH TRAILWARRENSBURG ROADDEAD END0.59ASP114SNOWFLAKE DR.OAK DALE LANEPAPERMILL DRIVE0.13ASP163SNYDER RD.MORRIS BLVD.LORINO PARK ROAD0.25ASP192SOLOMON RIDGE WAYBOAT LAUNCH RDHARBOR VIEW DR.0.17ASP241SOUTH POINTE DR.WEST POINTE DRIVECUL-DE-SAC0.14ASP241SOUTH FOINTE DR.WEST POINTE DRIVECUL-DE-SAC0.14ASP241SOUTHFORK CIR.SPENCER HALE ROAD0.11ASP241SOUTHFORK CIR.SPENCER HALE ROADSPENCER HALE ROAD1.12ASP241SOUTHFORK CIR.SPENCER HALE ROADDEAD END1.15ASP2022SPANGLE RD.MCBRIDE ROADROY ROGERS DRIVE0.16BST163SPENCER HALE RD.SPRINGVALE ROADCOUNTY LINE4.06ASP2322SPITZER RD.GULF STREETDEAD END0.04ASP163SPOUT SPRINGS RD.BOATMANS MOUNTAIN ROADHILL TRAIL1.21ASP241SPRING CREEK RD.OLD WHITE PINE ROADCUL-DE-SAC0.23ASP241ST. PAUL RD.OLD WHITE PINE ROADENKA HWY.3.64ASP222STAGECOACH RD.ILLENORTHVIEW DRIV	SLOP CREEK RD.	SHINBONE ROAD	SILVER CITY	2.56	ASP	22	2
SMYTH TRAILWARRENSBURG ROADDEAD END0.59ASP114SNOWFLAKE DR.OAK DALE LANEPAPERMILL DRIVE0.13ASP163SNYDER RD.MORRIS BLVD.LORINO PARK ROAD0.25ASP192SOLOMON RIDGE WAYBOAT LAUNCH RDHARBOR VIEW DR.0.17ASP241SOUTH POINTE DR.WEST POINTE DRIVECUL-DE-SAC0.14ASP241SOUTH ST.11EOLD RUSSELLVILLE PIKE0.06ASP143SOUTHERN TER.LAKINS DRIVESOUTH CUMBERLAND0.11ASP241SOUTHFORK CIR.SPENCER HALE ROADSPENCER HALE ROAD1.22ASP222SPANGLE RD.MCBRIDE ROADDEAD END1.15ASP202SPANGLE RD.MCBRIDE ROADDEAD END1.15ASP202SPARKS LN.HARRIS ROADROY ROGERS DRIVE0.16BST163SPENCER HALE RD.SPRINGVALE ROADCOUNTY LINE4.06ASP232SPITZER RD.GULF STREETDEAD END0.04ASP163SPOUT SPRINGS RD.BOATMAN'S MOUNTAIN ROADHILL TRAIL1.21ASP241SPRING CREEK RD.OLD WHITE PINE ROADENKA HWY.3.64ASP222STACY AVE.NORTHVIEW DRIVECUL-DE-SAC0.23ASP241STAGECOACH RD.11-ECOUNTY LINE5.35ASP241	SMOKEY VIEW DR.	FOX DRIVE	BRADY DRIVE	0.14	ASP	17	3
SNOWFLAKE DR.OAK DALE LANEPAPERMILL DRIVE0.13ASP163SNYDER RD.MORRIS BLVD.LORINO PARK ROAD0.25ASP192SOLOMON RIDGE WAYBOAT LAUNCH RDHARBOR VIEW DR.0.17ASP241SOUTH POINTE DR.WEST POINTE DRIVECUL-DE-SAC0.14ASP241SOUTH ST.11EOLD RUSSELLVILLE PIKE0.06ASP143SOUTHEORK CIR.SPENCER HALE ROADSPENCER HALE ROAD1.12ASP241SOUTHFORK CIR.MCBRIDE ROADDEAD END1.15ASP241SPARGLE RD.MCBRIDE ROADDEAD END1.15ASP202SPARKS LN.HARRIS ROADROY ROGERS DRIVE0.16BST163SPENCER HALE RD.SPENINGVALE ROADCOUNTY LINE4.06ASP232SPARKS LN.GULF STREETDEAD END0.04ASP163SPOUT SPRINGS RD.GULF STREETDEAD END0.04ASP163SPOUT SPRING CREEK RD.OLD BRIGHT'S PIKEOLD BRIGHT'S PIKE0.45ASP222SPRING CREEK RD.OLD BRIGHT'S PIKEOLD BRIGHT'S PIKE0.44ASP241ST. PAUL RD.OLD WHITE PINE ROADEINKA HWY.3.64ASP241STACY AVE.NORTHVIEW DRIVECUL-DE-SAC0.23ASP241STAGECOACH RD.11-ECOUNTY LINE5.35ASP	SMOKY MOUNTAIN CT.	TURNER'S LANDING RD.	CUL-DE-SAC	0.11	ASP	24	1
SNYDER RD.MORRIS BLVD.LORINO PARK ROAD0.25ASP192SOLOMON RIDGE WAYBOAT LAUNCH RDHARBOR VIEW DR.0.17ASP241SOUTH POINTE DR.WEST POINTE DRIVECUL-DE-SAC0.14ASP241SOUTH ST.11EOLD RUSSELLVILLE PIKE0.06ASP143SOUTHFORK CIR.SPENCER HALE ROADSPENCER HALE ROAD0.11ASP241SOUTHFORK CIR.SPENCER HALE ROADSPENCER HALE ROAD1.22ASP222SPANGLE RD.MCBRIDE ROADDEAD END1.15ASP202SPARKS LN.HARRIS ROADROY ROGERS DRIVE0.16BST163SPENCER HALE RD.SPRINGVALE ROADCOUNTY LINE4.06ASP232SPITZER RD.GULF STREETDEAD END0.04ASP163SPOUT SPRINGS RD.BOATMAN'S MOUNTAIN ROADHILL TRAIL1.21ASP222SPRING CREEK RD.OLD BRIGHT'S PIKEOLD BRIGHT'S PIKE0.45ASP241ST. PAUL RD.OLD WHITE PINE ROADENKA HWY.3.64ASP2222STACY AVE.NORTHVIEW DRIVECUL-DE-SAC0.23ASP241STAGECOACH RD.11-ECOUNTY LINE5.35ASP2222	SMYTH TRAIL	WARRENSBURG ROAD	DEAD END	0.59	ASP	11	4
SOLOMON RIDGE WAYBOAT LAUNCH RDHARBOR VIEW DR.0.17ASP241SOUTH POINTE DR.WEST POINTE DRIVECUL-DE-SAC0.14ASP241SOUTH ST.11EOLD RUSSELLVILLE PIKE0.06ASP143SOUTHERN TER.LAKINS DRIVESOUTH CUMBERLAND0.11ASP241SOUTHFORK CIR.SPENCER HALE ROADSPENCER HALE ROAD1.22ASP222SPANGLE RD.MCBRIDE ROADDEAD END1.15ASP202SPARKS LN.HARRIS ROADROY ROGERS DRIVE0.16BST163SPENCER HALE RD.SPRINGVALE ROADCOUNTY LINE4.06ASP232SPITZER RD.GULF STREETDEAD END0.04ASP163SPOUT SPRINGS RD.BOATMAN'S MOUNTAIN ROADHILL TRAIL1.21ASP222STACY AVE.OLD BRIGHT'S PIKEOLD BRIGHT'S PIKE0.45ASP222STACY AVE.NORTHVIEW DRIVECUL-DE-SAC0.23ASP241STAGECOACH RD.11-ECOUNTY LINE5.35ASP222	SNOWFLAKE DR.	OAK DALE LANE	PAPERMILL DRIVE	0.13	ASP	16	3
SOUTH POINTE DR.WEST POINTE DRIVECUL-DE-SAC0.14ASP241SOUTH ST.11EOLD RUSSELLVILLE PIKE0.06ASP143SOUTHERN TER.LAKINS DRIVESOUTH CUMBERLAND0.11ASP241SOUTHFORK CIR.SPENCER HALE ROADSPENCER HALE ROAD1.22ASP222SPANGLE RD.MCBRIDE ROADDEAD END1.15ASP202SPARKS LN.HARRIS ROADROY ROGERS DRIVE0.16BST163SPENCER HALE RD.SPRINGVALE ROADCOUNTY LINE4.06ASP232SPITZER RD.GULF STREETDEAD END0.04ASP163SPOUT SPRINGS RD.BOATMAN'S MOUNTAIN ROADHILL TRAIL1.21ASP222SPRING CREEK RD.OLD BRIGHT'S PIKEOLD BRIGHT'S PIKE0.45ASP241ST. PAUL RD.OLD WHITE PINE ROADENKA HWY.3.64ASP222STACY AVE.NORTHVIEW DRIVECUL-DE-SAC0.23ASP241STAGECOACH RD.11-ECOUNTY LINE5.35ASP222	SNYDER RD.	MORRIS BLVD.	LORINO PARK ROAD	0.25	ASP	19	2
SOUTH ST.11EOLD RUSSELLVILLE PIKE0.06ASP143SOUTHERN TER.LAKINS DRIVESOUTH CUMBERLAND0.11ASP241SOUTHFORK CIR.SPENCER HALE ROADSPENCER HALE ROAD1.22ASP222SPANGLE RD.MCBRIDE ROADDEAD END1.15ASP202SPARKS LN.HARRIS ROADROY ROGERS DRIVE0.16BST163SPENCER HALE RD.SPRINGVALE ROADCOUNTY LINE4.06ASP232SPITZER RD.GULF STREETDEAD END0.04ASP163SPOUT SPRINGS RD.BOATMAN'S MOUNTAIN ROADHILL TRAIL1.21ASP222SPRING CREEK RD.OLD BRIGHT'S PIKEOLD BRIGHT'S PIKE0.45ASP241ST. PAUL RD.OLD WHITE PINE ROADENKA HWY.3.64ASP222STACY AVE.NORTHVIEW DRIVECUL-DE-SAC0.23ASP241STAGECOACH RD.11-ECOUNTY LINE5.35ASP222	SOLOMON RIDGE WAY	BOAT LAUNCH RD	HARBOR VIEW DR.	0.17	ASP	24	1
SOUTHERN TER.LAKINS DRIVESOUTH CUMBERLAND0.11ASP241SOUTHFORK CIR.SPENCER HALE ROADSPENCER HALE ROAD1.22ASP222SPANGLE RD.MCBRIDE ROADDEAD END1.15ASP202SPARKS LN.HARRIS ROADROY ROGERS DRIVE0.16BST163SPENCER HALE RD.SPRINGVALE ROADCOUNTY LINE4.06ASP232SPITZER RD.GULF STREETDEAD END0.04ASP163SPOUT SPRINGS RD.BOATMAN'S MOUNTAIN ROADHILL TRAIL1.21ASP222SPRING CREEK RD.OLD BRIGHT'S PIKEOLD BRIGHT'S PIKE0.45ASP241ST. PAUL RD.OLD WHITE PINE ROADENKA HWY.3.64ASP222STACY AVE.NORTHVIEW DRIVECUL-DE-SAC0.23ASP241STAGECOACH RD.11-ECOUNTY LINE5.35ASP222	SOUTH POINTE DR.	WEST POINTE DRIVE	CUL-DE-SAC	0.14	ASP	24	1
SOUTHFORK CIR.SPENCER HALE ROADSPENCER HALE ROAD1.22ASP222SPANGLE RD.MCBRIDE ROADDEAD END1.15ASP202SPARKS LN.HARRIS ROADROY ROGERS DRIVE0.16BST163SPENCER HALE RD.SPRINGVALE ROADCOUNTY LINE4.06ASP232SPITZER RD.GULF STREETDEAD END0.04ASP163SPOUT SPRINGS RD.BOATMAN'S MOUNTAIN ROADHILL TRAIL1.21ASP222SPRING CREEK RD.OLD BRIGHT'S PIKEOLD BRIGHT'S PIKE0.45ASP241ST. PAUL RD.OLD WHITE PINE ROADENKA HWY.3.64ASP222STACY AVE.NORTHVIEW DRIVECUL-DE-SAC0.23ASP241STAGECOACH RD.11-ECOUNTY LINE5.35ASP222	SOUTH ST.	11E	OLD RUSSELLVILLE PIKE	0.06	ASP	14	3
SPANGLE RD.MCBRIDE ROADDEAD END1.15ASP202SPARKS LN.HARRIS ROADROY ROGERS DRIVE0.16BST163SPENCER HALE RD.SPRINGVALE ROADCOUNTY LINE4.06ASP232SPITZER RD.GULF STREETDEAD END0.04ASP163SPOUT SPRINGS RD.BOATMAN'S MOUNTAIN ROADHILL TRAIL1.21ASP222SPRING CREEK RD.OLD BRIGHT'S PIKEOLD BRIGHT'S PIKE0.45ASP241ST. PAUL RD.OLD WHITE PINE ROADENKA HWY.3.64ASP222STACY AVE.NORTHVIEW DRIVECUL-DE-SAC0.23ASP241STAGECOACH RD.11-ECOUNTY LINE5.35ASP222	SOUTHERN TER.	LAKINS DRIVE	SOUTH CUMBERLAND	0.11	ASP	24	1
SPARKS LN.HARRIS ROADROY ROGERS DRIVE0.16BST163SPENCER HALE RD.SPRINGVALE ROADCOUNTY LINE4.06ASP232SPITZER RD.GULF STREETDEAD END0.04ASP163SPOUT SPRINGS RD.BOATMAN'S MOUNTAIN ROADHILL TRAIL1.21ASP222SPRING CREEK RD.OLD BRIGHT'S PIKEOLD BRIGHT'S PIKE0.45ASP241ST. PAUL RD.OLD WHITE PINE ROADENKA HWY.3.64ASP222STACY AVE.NORTHVIEW DRIVECUL-DE-SAC0.23ASP241STAGECOACH RD.11-ECOUNTY LINE5.35ASP222	SOUTHFORK CIR.	SPENCER HALE ROAD	SPENCER HALE ROAD	1.22	ASP	22	2
SPENCER HALE RD.SPRINGVALE ROADCOUNTY LINE4.06ASP232SPITZER RD.GULF STREETDEAD END0.04ASP163SPOUT SPRINGS RD.BOATMAN'S MOUNTAIN ROADHILL TRAIL1.21ASP222SPRING CREEK RD.OLD BRIGHT'S PIKEOLD BRIGHT'S PIKE0.45ASP241ST. PAUL RD.OLD WHITE PINE ROADENKA HWY.3.64ASP222STACY AVE.NORTHVIEW DRIVECUL-DE-SAC0.23ASP241STAGECOACH RD.11-ECOUNTY LINE5.35ASP222	SPANGLE RD.	MCBRIDE ROAD	DEAD END	1.15	ASP	20	2
SPITZER RD.GULF STREETDEAD END0.04ASP163SPOUT SPRINGS RD.BOATMAN'S MOUNTAIN ROADHILL TRAIL1.21ASP222SPRING CREEK RD.OLD BRIGHT'S PIKEOLD BRIGHT'S PIKE0.45ASP241ST. PAUL RD.OLD WHITE PINE ROADENKA HWY.3.64ASP222STACY AVE.NORTHVIEW DRIVECUL-DE-SAC0.23ASP241STAGECOACH RD.11-ECOUNTY LINE5.35ASP222	SPARKS LN.	HARRIS ROAD	ROY ROGERS DRIVE	0.16	BST	16	3
SPOUT SPRINGS RD.BOATMAN'S MOUNTAIN ROADHILL TRAIL1.21ASP222SPRING CREEK RD.OLD BRIGHT'S PIKEOLD BRIGHT'S PIKE0.45ASP241ST. PAUL RD.OLD WHITE PINE ROADENKA HWY.3.64ASP222STACY AVE.NORTHVIEW DRIVECUL-DE-SAC0.23ASP241STAGECOACH RD.11-ECOUNTY LINE5.35ASP222	SPENCER HALE RD.	SPRINGVALE ROAD	COUNTY LINE	4.06	ASP	23	2
SPRING CREEK RD.OLD BRIGHT'S PIKEOLD BRIGHT'S PIKE0.45ASP241ST. PAUL RD.OLD WHITE PINE ROADENKA HWY.3.64ASP222STACY AVE.NORTHVIEW DRIVECUL-DE-SAC0.23ASP241STAGECOACH RD.11-ECOUNTY LINE5.35ASP222	SPITZER RD.	GULF STREET	DEAD END	0.04	ASP	16	3
ST. PAUL RD.OLD WHITE PINE ROADENKA HWY.3.64ASP222STACY AVE.NORTHVIEW DRIVECUL-DE-SAC0.23ASP241STAGECOACH RD.11-ECOUNTY LINE5.35ASP222	SPOUT SPRINGS RD.	BOATMAN'S MOUNTAIN ROAD	HILL TRAIL	1.21	ASP	22	2
STACY AVE.NORTHVIEW DRIVECUL-DE-SAC0.23ASP241STAGECOACH RD.11-ECOUNTY LINE5.35ASP222	SPRING CREEK RD.	OLD BRIGHT'S PIKE	OLD BRIGHT'S PIKE	0.45	ASP	24	1
STAGECOACH RD. 11-E COUNTY LINE 5.35 ASP 22 2	ST. PAUL RD.	OLD WHITE PINE ROAD	ENKA HWY.	3.64	ASP	22	2
	STACY AVE.	NORTHVIEW DRIVE	CUL-DE-SAC	0.23	ASP	24	1
STANDIFER LN. CITY LIMITS E SUNSET HILLS 0.11 ASP 16 3	STAGECOACH RD.	11-E	COUNTY LINE	5.35	ASP	22	2
	STANDIFER LN.	CITY LIMITS	E SUNSET HILLS	0.11	ASP	16	3

			LENGTH	SURFACE	SURFACE	
ROAD	BEGINNING	ENDING	МІ	TYPE	WIDTH	CLASS
STANLEY RD.	PRATT ROAD	DEAD END	0.14	ASP	12	4
STANSBERRY RD.	SLOP CREEK ROAD	DOVER ROAD	0.79	ASP	16	3
STAPLETON RD.	SLOP CREEK ROAD	DOVER ROAD	1.10	ASP	21	2
STATEM GAP RD.	SOUTH CUMBERLAND	PINE BROOK ROAD	1.23	ASP	14	3
STEADMAN RD.	11-E	DEAD END	0.74	BST	14	2
STONEBROOK LN.	NORTHBROOK DRIVE	CUL-DE-SAC	0.04	ASP	24	1
STONEHENGE DR.	GREENBRIAR ROAD	CUL-DE-SAC	0.29	ASP	24	1
STUBBLEFIELD ST.	11-E	LANE STREET	0.20	BST	18	2
STUFFEL RD.	JAYBIRD ROAD	CEDAR CREEK ROAD	0.88	ASP	20	2
SUBLETT RD.	FERNWOOD CHURCH ROAD	WITT ROAD	0.58	ASP	22	2
SUGAR HOLLOW RD. E.	SHINBONE ROAD	WARRENSBURG ROAD	1.04	ASP	24	1
SUGAR HOLLOW RD. S.	A.J. HWY.	ST. RT. #160	1.16	ASP	22	2
SUGAR MAPLE ST.	HERRON DRIVE	RARITAN DRIVE	0.05	ASP	18	2
SUGARWOOD DR.	GREENBRIAR ROAD	CUL-DE-SAC	0.50	ASP	24	1
SULPHUR LN.	N. COFFEY ROAD	SULPHUR SPRINGS ROAD	0.08	ASP	12	4
SULPHUR SPRINGS RD.	ST. RT. #160	OLD WITT ROAD	2.56	ASP	25	1
SUN ST. E.	11-E	JOHN HENRY ROAD	0.08	BST	12	4
SUNFLOWER CT.	FOXGLOVE LANE	CUL-DE-SAC	0.10	ASP	24	1
SUSONG DR.	CHEROKEE DRIVE	PORTRUM DRIVE	0.23	ASP	24	1
SUSSEX LN.	ACORN DRIVE	CUL-DE-SAC	0.25	ASP	24	1
SWEETBRIAR DR.	GREENBRIAR ROAD	CUL-DE-SAC	0.26	ASP	24	1
SYKES RD.	WYLIE MILLER ROAD	DEAD END	0.38	ASP	18	2
TAGEN LN.	EAGLE TRAIL	KINGSWOOD DRIVE	0.11	ASP	20	2
TALLEY CHAPEL PK.	FALL CREEK ROAD	THREE SPRINGS ROAD	1.11	ASP	18	2
TALLEY RD.	BETHEL ROAD	SPRINGVALE ROAD	1.24	ASP	24	1
TALON COURT	POINTE DRIVE	CUL-DE-SAC	0.06	ASP	24	1
TANASI TRAIL	TOMAHAWK HILL	INDIAN TRAIL	0.30	ASP	15	3
TARR RD.	HULLS MILL ROAD	COUNTY LINE	0.36	ASP	20	2
TASHA CIR.	BRIARWOOD DRIVE	CUL-DE-SAC	0.06	ASP	16	3
TAYLOR RD.	KIDWELL RIDGE ROAD	DEAD END	0.19	ASP	22	2
TAZEWELL CIR.	PEACE DRIVE	CUL-DE-SAC	0.05	ASP	24	1
TENNESSEE HILLS DR.	CENTRAL CHURCH ROAD	CENTRAL CHURCH ROAD	0.27	ASP	24	1
TERANCE CIR.	WOODWIND COURT	WOODWIND COURT	0.12	ASP	20	2
TERRELL CIR.	LEIA DRIVE	CUL-DE-SAC	0.04	ASP	22	2
TERRI ST.	PRISCILLA STREET	KIDWELL RIDGE ROAD	0.14	ASP	18	2
THIRD ST. N.	GIDEON ROAD	THREE SPRINGS ROAD	0.39	ASP	16	3
THOMAS DR.	SHIELDS FERRY ROAD	DEAD END	0.22	ASP	18	2
THOMASON LN.	11-E	PINKNEY CIRCLE	0.08	ASP		2

DOAD	REONNING		LENGTH	SURFACE	SURFACE	
ROAD	BEGINNING		MI	TYPE	WIDTH	CLASS
THOMPSIE DR.			0.38	ASP	24	1
THOMPSON CREEK RD.			2.21	ASP	20	2
THREE SPRINGS RD.	RUSSELLVILLE PIKE		5.48	ASP	24	1
TIMBERCREEK LN.	PINE BARREN DRIVE	CUL-DE-SAC	0.13	ASP	24	1
TIMBERCREST DR.	MACEDONIA ROAD	CUL-DE-SAC	0.87	ASP	26	1
TIMOTHY RD.	BOAT DOCK ROAD	WITHERS CIRCLE	0.08	ASP	18	2
TINA CIR.	LAKESHORE ROAD		0.16	ASP	18	2
TITUS DR.	WITHERS CIRCLE		0.05	ASP	18	2
TOM TREECE RD.	BOATMAN'S MOUNTAIN ROAD	CHEROKEE DRIVE	1.25	ASP	20	2
TOMAHAWK HILL	TANASI TRAIL	DEAD END	0.13	ASP	15	3
TONI AVE.	ELLAREE DRIVE	DEAD END	0.07	ASP	14	3
TORNADO TRAIL	ENKA HWY.	DEAD END	0.79	ASP	24	1
TRACY ST.	HORNER DRIVE	CUL-DE-SAC	0.04	ASP	24	1
TRAVIS RD.	LEBANON CHURCH ROAD	PRATT ROAD	0.36	ASP	15	3
TRETOWER CT.	WELLINGTON BLVD.	CUL-DE-SAC	0.03	ASP	24	1
TURLEY BRIDGE RD.	CHEROKEE DRIVE	CHEROKEE DRIVE	1.53	ASP	16	3
TURLEY MILL RD.	CHEROKEE DRIVE	CUL-DE-SAC	0.67	ASP	15	3
TURNER ST.	HORNER DRIVE	COPPER RIDGE ROAD	0.06	ASP	23	2
TURNER'S LANDING RD.	TALLEY CHAPEL PIKE	CUL-DE-SAC	0.97	ASP	24	1
TURNER'S POND TRAIL	TURNER'S LANDING RD.	CUL-DE-SAC	0.26	ASP	24	1
TWIN OAKS LN.	DEARING ROAD	COUNTY LINE	0.10	ASP	14	3
UNION GROVE RD.	FISH HATCHERY ROAD	WARRENSBURG ROAD	2.77	ASP	22	2
VALE DR.	POPLAR SPRINGS ROAD	DEAD END	0.10	ASP	20	2
		DR. MARTIN LUTHER KING JR.				
VALLEY HOME ROAD	MAPLE VALLEY	PKWY.	0.91	ASP	24	1
VAUGHN RD.	N. 2ND ST.	VAUGHN DR.	0.41	ASP	15	3
VENNIE CIR.	GRAZELAND DRIVE	VENNIE CIRCLE	0.25	ASP	24	1
VICTOR LN.	STAGECOACH ROAD	DEAD END	0.07	ASP	14	3
VINE RD.	WALDO DRIVE	DEAD END	0.07	ASP	18	2
VINEYARD RD.	DAVY CROCKETT PKWY.	SPENCER HALE	0.34	ASP	20	2
VIRGIE RD.	SUGAR HOLLOW ROAD	DEAD END	0.09	BST	18	2
VOLUNTEER DR.	OLD KENTUCKY ROAD	DEAD END	0.19	ASP	18	2
WADDELL DR.	ST. PAUL ROAD	DEAD END	0.30	ASP	16	3
WAGON RD.	MIMOSA DRIVE	DEAD END	0.09	ASP	12	4
WALDO DR.	HARLEY ROAD	VINE ROAD	0.18	ASP	18	2
WALL ST.	CANNERY ROAD	BENTON ROAD	0.35	BST	24	1
WALNUT HILL DR.	SHADOW WOOD LANE	CUL-DE-SAC	0.11	ASP	24	1
WANDA DR.	KEN LANE	DEAD END	0.08	ASP	18	2

ROAD BEGINNING ENDING NU TYPE World CLASS WARDA TER HERNETTA DRIVE LEIL DRIVE 0.18 ASP 24 1 WARRENSBURG RD. 11-E MOUNTAIN ROAD 5.75 ASP 24 1 WARRENSBURG RD. ULLINGTON BL/DD. CUL-DE-SAC 0.06 ASP 24 1 WARRENSOR RD. BRIGHTS PIKE CUL-DE-SAC 0.05 ASP 24 1 WATREY SEDGE DR. BETHESDA ROAD DEAD END 0.05 ASP 24 1 WATNE JOHNSON RD. BETHESDA ROAD DEAD END 0.08 ASP 24 1 WEEBD RR. SPRINGVALE ROAD DEAD END 0.08 ASP 24 1 WEELDH RD. KIDWELLS RIDGE ROAD CUL-DE-SAC 0.38 ASP 24 1 WELLINGTON BL/D. KIDWELLS RIDGE ROAD CUL-DE-SAC 0.38 ASP 24 1 WELLINGTON BL/D. KIDWELLS RIDGE ROAD CUL-DE-SAC 0.35				LENGTH	SURFACE	SURFACE	
WARENSBURG RD.1-EMOUNTAIN ROAD5.7ASP241WARWICK CT.WELLINGTON BLVD.CUL-DE-SAC0.68ASP241WATER'S EDGE DR.DID WITT ROADSOUTH CUMBERLAND0.66ASP242WATKINS CHAPEL RD.DLD WITT ROADSOUTH CUMBERLAND0.67ASP241WATNE JOHNSON RD.BETHESDA ROADDEAD END0.37ASP143WEATHERERY CT.REMMINGTON DRIVECUL-DE-SAC0.05ASP241WEED RR.SPRINCYALE ROADDEAD END0.08ASP241WEED RR.BERCON ROADCUL-DE-SAC0.38ASP241WELLINGTON BLVD.KIIWELLS RIDGE ROADCUL-DE-SAC0.38ASP241WELLINGTON BLVD.KIIWELLS RIDGE ROADCUL-DE-SAC0.58ASP241WELLINGTON BLVD.KIIWELR ROADCUL-DE-SAC0.58ASP241WELLINGTON BLVD.KIISTON PER PLACECUL-DE-SAC0.58ASP241WESTOYER PLACECUL-DE-SAC0.58ASP241WESTOYER PLACECUL-DE-SAC0.58ASP241WESTOYER PLACETAGECOACH ROAD1.18ASP241WESTOYER PLACETAGECOACH ROAD1.18ASP241WESTOYER PLACETAGECOACH ROAD1.18ASP241WESTOYER PLACETAGECOACH ROAD1.18ASP24	ROAD	BEGINNING	ENDING	МІ	TYPE	WIDTH	CLASS
WARMICK CT. WELLINGTON BLVD. CUL-DE-SAC 0.06 ASP 24 1 WATERS EDGE DR. BRIGHTS PIKE CUL-DE-SAC 0.34 ASP 24 2 WATENS CHAPEL RD. OLD WITT ROAD SOUTH CUMBERLAND 0.66 ASP 24 2 WATNIS CHAPEL RD. DLO WITT ROAD SOUTH CUMBERLAND 0.66 ASP 24 1 WEATHERS PT. REMINISOTON DRIVE CUL-DE-SAC 0.03 ASP 24 1 WEELS NO ROAD DEAD END 0.03 ASP 24 1 WEELS NO ROAD DOGWOOD LANE 0.25 ASP 24 1 WEELS NO. LEBANON CHURCH GREENBRIAR ROAD 0.58 ASP 24 1 WELLS RO. LEBANON CHURCH GREENBRIAR ROAD 0.56 ASP 24 1 WELLS RO. WESTOVER PLACE CUL-DE-SAC 0.55 ASP 24 1 WELSTONITE DR. TARR ROAD CUL-DE-SAC 0.56 ASP 24 <td< td=""><td>WANDA TER.</td><td>HENRIETTA DRIVE</td><td>LESLIE DRIVE</td><td>0.18</td><td>ASP</td><td>21</td><td>2</td></td<>	WANDA TER.	HENRIETTA DRIVE	LESLIE DRIVE	0.18	ASP	21	2
WATER'S EDGE DR.BRIGHT'S PIKECULDE-SAC0.34ASP241WATKINS CHAPEL RD.DLD WITT ROADSOUTH CUMBERLAND0.36ASP2421WATNE JOHNSON RD.BETHESDA ROADDEAD END0.37ASP1431WEATHERBY CT.REMMINGTON DRIVECULDE-SAC0.66ASP2416WEBD RR.SPIRIOSVALE ROADDEAD END0.68ASP2222WELCH DR.BEACON ROADDOWOOD LANE0.58ASP2021WELCH DR.LEBANON CHURCHGREENBRIAR ROAD0.58ASP2021WELLINGTON BLVD.KIDWELLS RIDGE ROADCULDE-SAC0.38ASP2411WELLS RD.LEBANON CHURCHGREENBRIAR ROAD0.56ASP2412WENDY CIR.WEST OVER PLACECULDE-SAC0.65ASP2412WEST POINTE DR.VEST OVER PLACECULDE-SAC0.65ASP2412WEST POINTE DR.TAR ROADCULDE-SAC0.65ASP2412WEST POINTE DR.TAR ROADCULDE-SAC0.65ASP2412WEST POINTE DR.TAR ROADCULDE-SAC0.65ASP2412WEST POINTE DR.TAR ROADCULDE-SAC0.65ASP2412WHET SAC ROACHSTALEGOACHJERNY TRIVE TON DRIVE0.64ASP2412WHET SAC ROADJERNY TRIVE ROAD1.11ASP241212 <td< td=""><td>WARRENSBURG RD.</td><td>11-E</td><td></td><td>5.75</td><td>ASP</td><td>24</td><td>1</td></td<>	WARRENSBURG RD.	11-E		5.75	ASP	24	1
WATKINS CHAPEL RD. OLD WITT ROAD SOUTH CUMBERLAND 0.66 ASP 24 2 WATNE, JOHNSON RD. BETHESDA ROAD DEAD END 0.37 ASP 14 3 WEATHERRY CT. REMININGTON DRIVE CUL-DE-SAC 0.65 ASP 16 3 WEESNER ST. E. BRENTWOOD DRIVE CUL-DE-SAC 0.31 ASP 24 1 WELCH DR. BEACON ROAD DGWOOD LANE 0.25 ASP 22 2 WELLS RD. LEBANON CHURCH GREWENRAR ROAD 0.58 ASP 20 2 WELDS RD. LEBANON CHURCH GREWENRAR ROAD 0.58 ASP 24 1 WELS RD. LEBANON CHURCH GREWENRAR ROAD 0.56 ASP 24 1 WELS RD. WELS RD. LEBANON CHURCH GREWENRAR ROAD 0.65 ASP 24 1 WELS RD. WELS RD. ULDE-SAC 0.65 ASP 24 1 WELS RD. BRITTON DRIVE DLACE N	WARWICK CT.	WELLINGTON BLVD.	CUL-DE-SAC	0.06	ASP	24	1
WAYNE JOHNSON RD. BETHESDA ROAD DEAD END 0.37 ASP 14 3 WEATHERRY CT. REMMINGTON DRIVE CUL-DE-SAC 0.05 ASP 24 1 WEBB DR. SPRINCVALE ROAD DEAD END 0.08 ASP 24 1 WEESD RG. SPRINCVALE ROAD DEAD END 0.03 ASP 24 1 WELCH DR. BEACON ROAD DOGWOOD LANE 0.25 ASP 24 1 WELLINGTON BLVD. KIUWELLS RIDGE ROAD CUL-DE-SAC 0.36 ASP 24 1 WELLINGTON BLVD. KIUWELLS RIDGE ROAD CUL-DE-SAC 0.11 ASP 24 1 WENDY CIR. MURTON DRIVE CUL-DE-SAC 0.65 ASP 24 1 WEST POINTE DR. TARR ROAD CUL-DE-SAC 0.65 ASP 24 1 WEST POINTE DR. TARR ROAD CUL-DE-SAC 0.65 ASP 24 1 WEST POINTE DR. STARE COACH ROAD INIVE 0.65 <td< td=""><td>WATER'S EDGE DR.</td><td>BRIGHT'S PIKE</td><td>CUL-DE-SAC</td><td>0.34</td><td>ASP</td><td>24</td><td>1</td></td<>	WATER'S EDGE DR.	BRIGHT'S PIKE	CUL-DE-SAC	0.34	ASP	24	1
WEATHERBY CT. REMMINGTON DRIVE CUL-DE-SAC 0.05 ASP 24 1 WEBS DR. SPRINGVALE ROAD DEAD END 0.08 ASP 16 3 WEESNER ST. E. BRENTWOOD DRIVE CUL-DE-SAC 0.03 ASP 24 1 WELCH DR. BEACON ROAD DOGWOOD LANE 0.25 ASP 22 2 WELLINSTON BLVD. KIDWELLS RIGGE ROAD CUL-DE-SAC 0.31 ASP 24 1 WELLINSTON DR.VD. MURRELL ROAD CUL-DE-SAC 0.11 ASP 26 1 WENTWORTH SQ. WESTOVER PLACE CUL-DE-SAC 0.65 ASP 24 1 WESTORE CIR. BRITON DRIVE BRITON DRIVE 0.66 ASP 24 1 WESTORE CIR. STAPLETON CUL-DE-SAC 0.65 ASP 24 1 WESTORE CIR. STAPLETON CUL-DE-SAC 0.65 ASP 24 1 WESTORE CIR. STAPLETON CUL-DE-SAC 0.33 ASP <td>WATKINS CHAPEL RD.</td> <td>OLD WITT ROAD</td> <td>SOUTH CUMBERLAND</td> <td>0.66</td> <td>ASP</td> <td>24</td> <td>2</td>	WATKINS CHAPEL RD.	OLD WITT ROAD	SOUTH CUMBERLAND	0.66	ASP	24	2
WEBB DR.SPRINGYALE ROADDEAD END0.08ASP163WEESNER ST.E. BRENTWOOD DRIVECUL-DE-SAC0.03ASP241WELCH DR.BECON ROADDOGWOOD LANE0.38ASP241WELLINGTON BLVD.KIDWELLS RIDGE ROADCUL-DE-SAC0.38ASP241WELLS RD.MURRELL ROADCUL-DE-SAC0.56ASP241WENDY CIR.WERTOVER PLACECUL-DE-SAC0.56ASP241WEST POINTE DR.TAR ROADCUL-DE-SAC0.63ASP241WEST GATE CIR.BRITTON DRIVEBRITTON DRIVE0.63ASP241WEST SPOINTE DR.STAPLETONCUL-DE-SAC0.63ASP241WEST GATE CIR.BRITTON DRIVEBRITTON DRIVE0.63ASP241WHETSE DR.STAGECOACH ROAD1.16ASP241WHETSE RD.STAGECOACHDEAD END0.74ASP222WHITE OAK CHURCH RD.STAGECOACHDEAD END1.07ASP241WHITE DAK CHURCH RD.HARDY ROADDEAD END1.07ASP241WHITE DAK CHURCH RD.HARDY ROADEGNUNCO CHURCH ROAD1.11ASP241WHITE DAK GROVE RD.HARDY ROADCUL-DE-SAC0.50ASP241WHITE DAK GROVE RD.HARDY ROADCUL-DE-SAC0.51ASP241WHITE DAK GROVE RD.HA	WAYNE JOHNSON RD.	BETHESDA ROAD	DEAD END	0.37	ASP	14	3
WEESNER ST. E. BRENTWOOD DRIVE CUL-DE-SAC 0.03 ASP 24 1 WEELCH DR. BEACON ROAD DOGWOOD LANE 0.25 ASP 22 2 WELLINGTON BLVD. KIDWELLS RIDGE ROAD CUL-DE-SAC 0.38 ASP 24 1 WELLINSTON BLVD. LIEBANON CHURCH GREENBRIAR ROAD 0.58 ASP 20 2 WENTWORTH SQ. WESTOVER PLACE CUL-DE-SAC 0.11 ASP 24 1 WESTORTE DR. TARR ROAD CUL-DE-SAC 0.63 ASP 24 1 WESTORTE PR. STAPLETON CUL-DE-SAC 0.63 ASP 24 1 WESTOYER PL. STAPLETON CUL-DE-SAC 0.63 ASP 24 1 WESTOYER PL. SILVER CITY STAGECOACH ROAD 1.18 ASP 18 2 WHIPOORWILLDR. RONALD DRIVE JERRY DRIVE 0.74 ASP 24 1 WHITE OAK CHURCH RD. HARDY ROAD DEAD END 0.17	WEATHERBY CT.	REMMINGTON DRIVE	CUL-DE-SAC	0.05	ASP	24	1
WELCH DR.BEACON ROADDOGWOOD LANE0.25ASP222WELLINGTON BLVD.KIDWELLS RIDGE ROADCUL-DE-SAC0.38ASP241WELLS RD.LEBANON CHURCHGREENBRIAR ROAD0.58ASP202WENTWORTH SQ.WESTOVER PLACECUL-DE-SAC0.05ASP241WEST POINTE DR.TARR ROADCUL-DE-SAC0.05ASP241WEST OVER PLACECUL-DE-SAC0.66ASP241WEST OVER PLACBRITTON DRIVE0.63ASP241WEST OVER PLACSTARE ROADCUL-DE-SAC0.33ASP241WEST OVER PLASTAUER OTYSTAGECOACH ROAD1.18ASP18222WHET SOLRO RCREEK RD.SILVER CITYSTAGECOACH ROAD1.18ASP2222WHITE OAN CREEK RD.STAGECOACHDEAD END1.09ASP2222WHITE OAN CREEK RD.HARDY ROADDEAD END1.11ASP241WHITE OAN CREVE RD.HARDY ROADFERNWOOD CHURCH ROAD1.11ASP241WHITE DAN CREVE RD.HARDY ROADCUL-DE-SAC0.50ASP241WHITE OAN CREVE RD.HARDY ROADCUL-DE-SAC0.50ASP241WHITE OAN CREVE RD.HARDY ROADCUL-DE-SAC0.66ASP241WHITE OAN CREVE RD.HARDY ROADCUL-DE-SAC0.63ASP241	WEBB DR.	SPRINGVALE ROAD	DEAD END	0.08	ASP	16	3
WELLINGTON BLVD.KIDWELLS RIDGE ROADCUL-DE-SAC0.38ASP241WELLS RD.LEBANON CHURCHGREENBRJRR ROAD0.58ASP202WENDY CIR.MURELL ROADCUL-DE-SAC0.61ASP261WENTWORTH SQ.WESTOYER PLACECUL-DE-SAC0.65ASP241WESTGATE CIR.BATTON DRIVEBRITON DRIVEBRITON DRIVE0.63ASP241WESTOYER PL.STAPLETONCUL-DE-SAC0.65ASP241WESTOYER PL.STAPLETONCUL-DE-SAC0.33ASP241WHETSGATE CIR.BRITON DRIVEBRITON DRIVE0.63ASP241WHETSGARE RD.SILVER CITYSTAGECOACH ROAD1.18ASP182WHITE OAK CHURCH RD.BADY ROADDEAD END0.74ASP2022WHITE OAK CHURCH RD.HARDY ROADDEAD END0.17ASP241WHITE OAK CHURCH RD.HARDY ROADFERWYOOD CHURCH ROAD1.11ASP241WHITE DAK GROVE RD.HARDY ROADCUL-DE-SAC0.50ASP241WHITE DR. N.OLD WHITE PINECUL-DE-SAC0.50ASP241WHITE DR. N.OLD WHITE PINECUL-DE-SAC0.50ASP241WHITE DR. N.MUSICK ROADCUL-DE-SAC0.50ASP241WILD CHERY LN.BROOKDELL DRIVECUL-DE-SAC0.63ASP24 <t< td=""><td>WEESNER ST.</td><td>E. BRENTWOOD DRIVE</td><td>CUL-DE-SAC</td><td>0.03</td><td>ASP</td><td>24</td><td>1</td></t<>	WEESNER ST.	E. BRENTWOOD DRIVE	CUL-DE-SAC	0.03	ASP	24	1
WELLS RD. LEBANON CHURCH GREENBRIAR ROAD 0.58 ASP 20 2 WENDY CIR. MURRELL ROAD CUL-DE-SAC 0.11 ASP 26 1 WENTWORTH SQ. WESTOVER PLACE CUL-DE-SAC 0.05 ASP 24 1 WEST POINTE DR. TARR ROAD CUL-DE-SAC 0.63 ASP 24 1 WEST OVER PLA. BRITTON DRIVE BRITTON DRIVE 0.63 ASP 24 1 WESTOVER PL. STAPLETON CUL-DE-SAC 0.33 ASP 24 1 WHETSOLER D. SILVER CITY STAGECOACH ROAD 1.18 ASP 12 2 WHITE OAK CHURCH RD. HARDY ROAD DEAD END 0.74 ASP 22 2 WHITE OAK GROVE RD. HARDY ROAD DEAD END 0.7 ASP 24 1 WHITE OAK GROVE RD. HARDY ROAD FERNWOOD CHURCH ROAD 1.11 ASP 24 1 WHITE OAK GROVE RD. HARDY ROAD CUL-DE-SAC 0.08 <td>WELCH DR.</td> <td>BEACON ROAD</td> <td>DOGWOOD LANE</td> <td>0.25</td> <td>ASP</td> <td>22</td> <td>2</td>	WELCH DR.	BEACON ROAD	DOGWOOD LANE	0.25	ASP	22	2
WENDY CIR.MURRELL ROADCUL-DE-SAC0.11ASP261WENTWORTH SQ.WEST POINTE DR.TARR ROADCUL-DE-SAC0.05ASP241WEST POINTE DR.BRITTON DRIVE0.63ASP241WEST POINTE DR.BRITTON DRIVE0.63ASP241WEST POINTE DR.STAPLETONCUL-DE-SAC0.33ASP241WEST POINTE DR.STAPLETONCUL-DE-SAC0.33ASP241WHETSEL RD.SILVER CITYSTAGECOACH ROAD1.18ASP182WHITE OAK CHURCH RD.RONALD DRIVEJERRY DRIVE0.74ASP222WHITE OAK CHURCH RD.STAGECOACHDEAD END1.09ASP241WHITE OAK CHURCH RD.HARDY ROADDEAD END1.11ASP241WHITE OAK CHURCH RD.HARDY ROADCOUNTY LINE0.54ASP241WHITE OAK GROVE RD.HARDY ROADCUL-DE-SAC0.68ASP141WHITE SURG PK.11-EST. CLAIR ROAD1.17ASP241WILDW UR.MUSIC ROAD ROADCUL-DE-SAC0.64ASP241WILDW RD.BROOKDELL DRIVECUL-DE-SAC0.64ASP241WILDW RD.INOV CROKETT PKWY.CUL-DE-SAC0.64ASP241WILDW NAYBIG GRANGE DRIVEBARDING DRIVE0.54ASP241WILDW NAYBIG GRANGE DR	WELLINGTON BLVD.	KIDWELLS RIDGE ROAD	CUL-DE-SAC	0.38	ASP	24	1
WENTWORTH SQ.WESTOVER PLACECUL-DE-SAC0.05ASP241WEST POINTE DR.TARR ROADCUL-DE-SAC0.65ASP241WEST GATE CIR.BRITTON DRIVE0.63ASP241WEST OTE CIR.STAPLETONCUL-DE-SAC0.33ASP241WHEST DON RIVE RIT.STAPLETONCUL-DE-SAC0.33ASP241WHITE SL RD.SILVER CITYSTAGECOACH ROAD1.18ASP182WHITE OAR CREEK RD.STAGECOACHDEAD END0.74ASP202WHITE OAR CRUCH RD.HARDY ROADDEAD END0.17ASP202WHITE OAK GROVE RD.HARDY ROADFERNWOOD CHURCH ROAD1.11ASP241WHITE FINE DR. N.OLD WHITE PINECOUNTY LINE0.54ASP241WHITE SBURG PK.11-EST CLAIR ROAD1.17ASP241WILBURN RD.NUSICK ROADCUL-DE-SAC0.50ASP241WILD CHERRY LN.BROKDELL DRIVECUL-DE-SAC0.64ASP241WILD CHERRY LN.BROKDELL DRIVECUL-DE-SAC0.67ASP241WILD CHERRY LN.BROKDELL DRIVECUL-DE-SAC0.64ASP241WILD CHERRY LN.BROKDELL DRIVECUL-DE-SAC0.67ASP241WILD CHERRY LN.BROKDELD RIVEBARDING DRIVE0.64ASP241WILD CHERRY L	WELLS RD.	LEBANON CHURCH	GREENBRIAR ROAD	0.58	ASP	20	2
WEST POINTE DR.TARR ROADCUL-DE-SAC0.65ASP241WEST GATE CIR.BRITTON DRIVEBRITTON DRIVE0.63ASP241WESTOVER PL.STAPLETONCUL-DE-SAC0.33ASP241WHETSEL RD.SILVER CITYSTAGECOACH ROAD1.18ASP122WHITE HORN CREEK RD.STAGECOACHDEAD END1.09ASP124WHITE OAK GROVE RD.HARDY ROADDEAD END0.17ASP202WHITE OAK GROVE RD.HARDY ROADFERNWOOD CHURCH ROAD1.11ASP241WHITE OAK GROVE RD.HARDY ROADCUL-DE-SAC0.50ASP241WHITE CLIFF ST.YORKSHIRE LANECUL-DE-SAC0.50ASP241WILDE VIEW DR.MUSICK ROADCUL-DE-SAC0.08ASP134WILDE VIEW DR.MUSICK ROADCUL-DE-SAC0.04ASP241WILDE VIEW DR.RINES ROADCUL-DE-SAC0.04ASP241WILDE VIEW DR.BROOKDELL DRIVECUL-DE-SAC0.67ASP241WILDE MRD.BROCKDEL DRIVECUL-DE-SAC0.67ASP241WILDE MRD.DAYY CROKETT FKWY.ENKA HWY.1.44ASP2021WILDE MRD.DAYY CROKETT FKWY.ENKA HWY.1.44ASP241WILDE MRD.DAYY CROKETT FKWY.ENKA HWY.1.44ASP241 <t< td=""><td>WENDY CIR.</td><td>MURRELL ROAD</td><td>CUL-DE-SAC</td><td>0.11</td><td>ASP</td><td>26</td><td>1</td></t<>	WENDY CIR.	MURRELL ROAD	CUL-DE-SAC	0.11	ASP	26	1
WESTGATE CIR.BRITTON DRIVEBRITTON DRIVE0.63ASP241WESTOVER PL.STAPLETONCLOPESAC0.33ASP241WHETSEL RD.SILVER CITYSTAGECOACH ROAD1.18ASP182WHIPPOORWILL DR.RONALD DRIVEJERRY DRIVE0.74ASP222WHITE HORN CREEK RD.STAGECOACHDEAD END0.77ASP202WHITE OAK CHURCH RD.HARDY ROADDEAD END0.17ASP241WHITE OAK CHURCH RD.HARDY ROADEERNWOOD CHURCH ROAD1.11ASP241WHITE OAK CHURCH RD.HARDY ROADEERNWOOD CHURCH ROAD1.11ASP241WHITE DIK GROVE RD.HARDY ROADCOUNTY LINE0.54ASP241WHITE SBURG PK.11-ESTAGECOACH ROAD1.17ASP241WILBURN RD.STAGECOACH ROADBEACON LIGHT1.10ASP221WILBURN RD.STAGECOACH ROADBEACON LIGHT1.10ASP241WILBURN RD.RINES ROADCUL-DE-SAC0.61ASP241WILDE CHERY LIN.BIG ORANGE DRIVECUL-DE-SAC0.67ASP241WILDE CHERY LIN.BIG ORANGE DRIVECUL-DE-SAC0.67ASP241WILDE CHERY LIN.BIG ORANGE DRIVECUL-DE-SAC0.67ASP241WILDE CHERY LIN.BIG ORANGE DRIVECUL-DE-SAC0.10ASP<	WENTWORTH SQ.	WESTOVER PLACE	CUL-DE-SAC	0.05	ASP	24	1
WESTOVER PL.STAPLETONCUL-DE-SAC0.33ASP241WHETSEL RD.SILVER CITYSTAGECOACH ROAD1.18ASP182WHIPPOORWILL DR.RONALD DRIVEJERRY DRIVE0.74ASP222WHITE HORN CREEK RD.STAGECOACHDEAD END0.97ASP124WHITE OAK CHURCH RD.HARDY ROADDEAD END0.17ASP241WHITE OAK GROVE RD.HARDY ROADFERWYOOD CHURCH ROAD1.11ASP241WHITE PINE OR N.OLD WHTE PINECUL-DE-SAC0.50ASP241WHITEGSURG PK.11-EST. CLAIR ROAD1.17ASP241WIDE VIEW DR.MUSICK ROADCUL-DE-SAC0.08ASP134WILD CHERRY LN.BROKK ROADCUL-DE-SAC0.04ASP241WILD CHERRY LN.BROKK COADCUL-DE-SAC0.67ASP241WILD CHERRY LN.BROKK COADCUL-DE-SAC0.67ASP241WILD CHERNY LN.BROKEL DRIVECUL-DE-SAC0.67ASP241WILD CHERNY LN.BIG ORANGE DRIVEBARDING DRIVE0.67ASP241WILD CHERNY LN.BIG ORANGE DRIVEBARDING DRIVE0.67ASP241WILD CHERNY LN.BIG ORANGE DRIVEBARDING DRIVE0.64ASP241WILD CHERNY LN.BIG ORANGE DRIVEBARDING DRIVE0.64ASP24	WEST POINTE DR.	TARR ROAD	CUL-DE-SAC	0.65	ASP	24	1
WHETSEL RD. SILVER CITY STAGECOACH ROAD 1.18 ASP 18 2 WHIPPOORWILL DR. RONALD DRIVE JERRY DRIVE 0.74 ASP 22 2 WHIPPOORWILL DR. RONALD DRIVE JERRY DRIVE 0.74 ASP 12 4 WHITE OAK CHURCH RD. STAGECOACH DEAD END 1.09 ASP 12 4 WHITE OAK GROVE RD. HARDY ROAD FERNWOOD CHURCH ROAD 1.11 ASP 24 1 WHITE OAK GROVE RD. HARDY ROAD FERNWOOD CHURCH ROAD 1.11 ASP 24 1 WHITE OAK GROVE RD. HARDY ROAD COUNTY LINE 0.54 ASP 24 1 WHITE SURG PK. 11-E ST CLAIR ROAD 1.17 ASP 24 1 WILD VIEW VDR. MUSICK ROAD CUL-DE-SAC 0.08 ASP 24 1 WILD CHERRY LN. BROOKDELL DRIVE CUL-DE-SAC 0.04 ASP 24 1 WILD CHERRY LN. BROOKDELL DRIVE CUL-DE-SAC	WESTGATE CIR.	BRITTON DRIVE	BRITTON DRIVE	0.63	ASP	24	1
WHIPPOORWILL DR.RONALD DRIVEJERRY DRIVE0.74ASP222WHITE HORN CREEK RD.STAGECOACHDEAD END1.09ASP124WHITE OAK CHURCH RD.HARDY ROADDEAD END0.17ASP202WHITE OAK GROVE RD.HARDY ROADFERNWOOD CHURCH ROAD1.11ASP241WHITE PINE DR. N.OLD WHITE PINECOUNTY LINE0.54ASP241WHITE SBURG PK.11-EST. CLAIR ROAD1.17ASP241WIED VIEW DR.MUSICK ROADCUI-DE-SAC0.50ASP241WILBURN RD.STAGECOACH ROADBEACON LIGHT1.10ASP241WILD CHERRY LN.BROOKDELL DRIVECUI-DE-SAC0.04ASP241WILDURN RD.STAGECOACH ROADBEACON LIGHT1.10ASP241WILDURN RD.RINES ROADCUI-DE-SAC0.04ASP241WILDURN RD.BROOKDELL DRIVECUI-DE-SAC0.67ASP241WILDURN RD.DAVY CROKETT PKWY.ENKA HWY.1.44ASP202WILSON-HALE RD.DAVY CROKETT PKWY.ENKA HWY.1.44ASP241WINDUE DR.BIG ORANGE DRIVEBARDING DRIVE0.54ASP241WIND CHASE DR.GRENBRIAR ROADCUI-DE-SAC0.67ASP241WIND CHASE DR.BIG ORANGE DRIVEBARDING DRIVE0.54ASP24 <td< td=""><td>WESTOVER PL.</td><td>STAPLETON</td><td>CUL-DE-SAC</td><td>0.33</td><td>ASP</td><td>24</td><td>1</td></td<>	WESTOVER PL.	STAPLETON	CUL-DE-SAC	0.33	ASP	24	1
WHITE HORN CREEK RD.STAGECOACHDEAD END1.09ASP1.24WHITE OAK CHURCH RD.HARDY ROADDEAD END0.17ASP202WHITE OAK GROVE RD.HARDY ROADFERNWOOD CHURCH ROAD1.11ASP241WHITE PINE DR. N.OLD WHITE PINECOUNTY LINE0.50ASP241WHITESBURG PK.11-EST. CLAIR ROAD1.17ASP241WHITESBURG PK.11-EST. CLAIR ROAD1.17ASP241WILDE VIEW DR.MUSICK ROADCUL-DE-SAC0.08ASP134WILBURN RD.STAGECOACH ROADBEACON LIGHT1.10ASP221WILD CHERRY LN.BROOKDELL DRIVECUL-DE-SAC0.04ASP241WILDOW WAYKIDWELL RIGGE ROADCUL-DE-SAC0.67ASP241WILSON-HALE RD.DAVY CROKETT PKWY.ENKA HWY.1.44ASP202WIN VUE DR.BIG ORANGE DRIVEBARDING DRIVE0.54ASP241WIND CHASE DR.BYRD ROADCUL-DE-SAC0.10ASP241WIND CHASE DR.GREENBRIAR ROADCUL-DE-SAC0.40ASP241WIND CHASE DR.OADCUL-DE-SAC0.40ASP241WIND CHASE DR.OAMERON ROADCUL-DE-SAC0.40ASP241WIND CHASE DR.CAMERON ROADCUL-DE-SAC0.43ASP241	WHETSEL RD.	SILVER CITY	STAGECOACH ROAD	1.18	ASP	18	2
WHITE OAK CHURCH RD.HARDY ROADDEAD END0.17ASP202WHITE OAK GROVE RD.HARDY ROADFERNWOOD CHURCH ROAD1.11ASP241WHITE OAK GROVE RD.OLD WHITE PINECOUNTY LINE0.54ASP241WHITE CLIFF ST.YORKSHIRE LANECUL-DE-SAC0.50ASP241WHITESBURG PK.11-EST. CLAIR ROAD1.17ASP241WIDE VIEW DR.MUSICK ROADCUL-DE-SAC0.08ASP134WILD CHERRY LN.BTAGECOACH ROADBEACON LIGHT1.10ASP221WILD CHERRY LN.BROOKDELL DRIVECUL-DE-SAC0.04ASP241WILDOW WAYKIDWELL RIDGE ROADCUL-DE-SAC0.67ASP241WILSON-HALE RD.DAVY CROKETT PKWY.ENKA HWY.1.44ASP202WIN UE DR.BIG ORANGE DRIVEBARDING DRIVE0.54ASP241WINDCHESTER AVE.BYRD ROADCUL-DE-SAC0.10ASP241WIND CHRSORTHWIND DRIVECUL-DE-SAC0.40ASP241WIND CRR.NORTHWIND DRIVECUL-DE-SAC0.23ASP241WIND CREST DR.CAMERON ROADMURRELL ROAD0.44ASP241WIND CREST DR.CAMERON ROADMURRELL ROAD0.44ASP241WIND CREST DR.CAMERON ROADMURRELL ROAD0.44ASP241<	WHIPPOORWILL DR.	RONALD DRIVE	JERRY DRIVE	0.74	ASP	22	2
WHITE OAK GROVE RD.HARDY ROADFERNWOOD CHURCH ROAD1.11ASP241WHITE PINE DR. N.OLD WHITE PINECOUNTY LINE0.54ASP241WHITECLIFF ST.YORKSHIRE LANECUL-DE-SAC0.50ASP241WHITESBURG PK.11-EST. CLAIR ROAD1.17ASP241WIDE VIEW DR.MUSICK ROADCUL-DE-SAC0.08ASP134WILBURN RD.STAGECOACH ROADBEACON LIGHT1.10ASP221WILD CHERRY LN.BROKDELL DRIVECUL-DE-SAC0.04ASP241WILDOW WAYKIDWELL RIDGE ROADCUL-DE-SAC0.67ASP241WILSON-HALE RD.DAVY CROKETT PKWY.ENKA HWY.1.44ASP202WINLSON-HALE RD.BIG ORANGE DRIVEBARDING DRIVE0.54ASP241WINCHESTER AVE.BIG ORANGE DRIVEBARDING DRIVE0.54ASP241WIND CHASE DR.GREENBRIAR ROADCUL-DE-SAC0.10ASP241WIND CHRNORTHWIND DRIVECUL-DE-SAC0.54ASP241WIND CHRNORTHWIND DRIVECUL-DE-SAC0.23ASP241WIND CRRNORTHWIND DRIVECUL-DE-SAC0.23ASP241WIND CRRNORTHWIND DRIVECUL-DE-SAC0.23ASP241WIND CRRNORTHWIND DRIVECUL-DE-SAC0.23ASP241 <td>WHITE HORN CREEK RD.</td> <td>STAGECOACH</td> <td>DEAD END</td> <td>1.09</td> <td>ASP</td> <td>12</td> <td>4</td>	WHITE HORN CREEK RD.	STAGECOACH	DEAD END	1.09	ASP	12	4
WHITE PINE DR. N.OLD WHITE PINECOUNTY LINE0.54ASP241WHITE PINE DR. N.YORKSHIRE LANECUL-DE-SAC0.50ASP241WHITESBURG PK.11-EST. CLAIR ROAD1.17ASP241WIDE VIEW DR.MUSICK ROADCUL-DE-SAC0.08ASP134WILBURN RD.STAGECOACH ROADBEACON LIGHT1.10ASP221WILD CHERRY LN.BROOKDELL DRIVECUL-DE-SAC0.04ASP241WILDERNESS DR.RINES ROADCUL-DE-SAC0.51ASP241WILDOW WAYKIDWELL RIDGE ROADCUL-DE-SAC0.67ASP241WILSON-HALE RD.DAVY CROKETT PKWY.ENKA HWY.1.44ASP202WIN VUE DR.BIG ORANGE DRIVEBARDING DRIVE0.54ASP241WIND CHASE DR.GREENBRIAR ROADCUL-DE-SAC0.10ASP241WIND CHASE DR.GREENBRIAR ROADCUL-DE-SAC0.10ASP241WIND CIR.NORTHWIND DRIVECUL-DE-SAC0.40ASP241WIND CIR.NORTHWIND DRIVECUL-DE-SAC0.23ASP241WIND CREST DR.CAMERON ROADMURRELL ROAD0.44ASP241WIND FIELD DR.STANSBERRY RD.CUL-DE-SAC0.22ASP241	WHITE OAK CHURCH RD.	HARDY ROAD	DEAD END	0.17	ASP	20	2
WHITECLIFF ST.YORKSHIRE LANECUL-DE-SAC0.50ASP241WHITECLIFF ST.11-EST. CLAIR ROAD1.17ASP241WIDE VIEW DR.MUSICK ROADCUL-DE-SAC0.08ASP134WILBURN RD.STAGECOACH ROADBEACON LIGHT1.10ASP221WILD CHERRY LN.BROOKDELL DRIVECUL-DE-SAC0.04ASP241WILDERNESS DR.RINES ROADCUL-DE-SAC0.67ASP241WILDORNESS DR.KIDWELL RIDGE ROADCUL-DE-SAC0.67ASP241WILSON-HALE RD.DAVY CROKETT PKWY.ENKA HWY.1.44ASP202WIN VUE DR.BIG ORANGE DRIVEBARDING DRIVE0.54ASP241WIND CHASE DR.GREENBRIAR ROADCUL-DE-SAC0.10ASP241WIND CHASE DR.GREENBRIAR ROADCUL-DE-SAC0.40ASP241WIND CHASE DR.GREENBRIAR ROADCUL-DE-SAC0.40ASP241WIND CHASE DR.GREENBRIAR ROADCUL-DE-SAC0.23ASP241WIND CIR.NORTHWIND DRIVECUL-DE-SAC0.23ASP241WIND CREST DR.CAMERON ROADMURRELL ROAD0.44ASP241WIND FIELD DR.STANSBERRY RD.CUL-DE-SAC0.22ASP241	WHITE OAK GROVE RD.	HARDY ROAD	FERNWOOD CHURCH ROAD	1.11	ASP	24	1
Minited and the first of the	WHITE PINE DR. N.	OLD WHITE PINE	COUNTY LINE	0.54	ASP	24	1
WIDE VIEW DR.MUSICK ROADCUL-DE-SAC0.08ASP134WILBURN RD.STAGECOACH ROADBEACON LIGHT1.10ASP221WILD CHERRY LN.BROOKDELL DRIVECUL-DE-SAC0.04ASP241WILDERNESS DR.RINES ROADCUL-DE-SAC0.51ASP241WILLOW WAYKIDWELL RIDGE ROADCUL-DE-SAC0.67ASP241WILSON-HALE RD.DAVY CROKETT PKWY.ENKA HWY.1.44ASP202WIN VUE DR.BIG ORANGE DRIVEBARDING DRIVE0.54ASP241WINCHESTER AVE.BYRD ROADCUL-DE-SAC0.10ASP241WIND CHASE DR.GREENBRIAR ROADCUL-DE-SAC0.40ASP241WIND CR.NORTHWIND DRIVECUL-DE-SAC0.40ASP241WIND CIR.NORTHWIND DRIVECUL-DE-SAC0.23ASP241WIND CREST DR.CAMERON ROADMURRELL ROAD0.44ASP241WIND FIELD DR.STANSBERRY RD.CUL-DE-SAC0.22ASP241	WHITECLIFF ST.	YORKSHIRE LANE	CUL-DE-SAC	0.50	ASP	24	1
WILBURN RD.STAGECOACH ROADBEACON LIGHT1.10ASP221WILD CHERRY LN.BROOKDELL DRIVECUL-DE-SAC0.04ASP241WILDERNESS DR.RINES ROADCUL-DE-SAC0.51ASP241WILLOW WAYKIDWELL RIDGE ROADCUL-DE-SAC0.67ASP241WILSON-HALE RD.DAVY CROKETT PKWY.ENKA HWY.1.44ASP202WIN VUE DR.BIG ORANGE DRIVEBARDING DRIVE0.54ASP241WINCHESTER AVE.BYRD ROADCUL-DE-SAC0.10ASP241WIND CHASE DR.GREENBRIAR ROADCUL-DE-SAC0.40ASP241WIND CIR.NORTHWIND DRIVECUL-DE-SAC0.23ASP241WIND CIR.CAMERON ROADMURRELL ROAD0.44ASP241WIND CREST DR.CAMERON ROADMURRELL ROAD0.44ASP241WINDFIELD DR.STANSBERRY RD.CUL-DE-SAC0.22ASP241	WHITESBURG PK.	11-E	ST. CLAIR ROAD	1.17	ASP	24	1
WILD CHERRY LN.BROOKDELL DRIVECUL-DE-SAC0.04ASP241WILDERNESS DR.RINES ROADCUL-DE-SAC0.51ASP241WILLOW WAYKIDWELL RIDGE ROADCUL-DE-SAC0.67ASP241WILSON-HALE RD.DAVY CROKETT PKWY.ENKA HWY.1.44ASP202WIN VUE DR.BIG ORANGE DRIVEBARDING DRIVE0.54ASP241WINCHESTER AVE.BYRD ROADCUL-DE-SAC0.10ASP241WIND CHASE DR.GREENBRIAR ROADCUL-DE-SAC0.40ASP241WIND CIR.NORTHWIND DRIVECUL-DE-SAC0.23ASP241WIND CREST DR.CAMERON ROADMURRELL ROAD0.44ASP241WINDFIELD DR.STANSBERRY RD.CUL-DE-SAC0.22ASP241	WIDE VIEW DR.	MUSICK ROAD	CUL-DE-SAC	0.08	ASP	13	4
WILDERNESS DR.RINES ROADCUL-DE-SAC0.51ASP241WILLOW WAYKIDWELL RIDGE ROADCUL-DE-SAC0.67ASP241WILSON-HALE RD.DAVY CROKETT PKWY.ENKA HWY.1.44ASP202WIN VUE DR.BIG ORANGE DRIVEBARDING DRIVE0.54ASP241WINCHESTER AVE.BYRD ROADCUL-DE-SAC0.10ASP241WIND CHASE DR.GREENBRIAR ROADCUL-DE-SAC0.40ASP241WIND CIR.NORTHWIND DRIVECUL-DE-SAC0.23ASP241WIND CREST DR.CAMERON ROADMURRELL ROAD0.44ASP241WINDFIELD DR.STANSBERRY RD.CUL-DE-SAC0.22ASP241	WILBURN RD.	STAGECOACH ROAD	BEACON LIGHT	1.10	ASP	22	1
WILLOW WAYKIDWELL RIDGE ROADCUL-DE-SAC0.67ASP241WILSON-HALE RD.DAVY CROKETT PKWY.ENKA HWY.1.44ASP202WIN VUE DR.BIG ORANGE DRIVEBARDING DRIVE0.54ASP241WINCHESTER AVE.BYRD ROADCUL-DE-SAC0.10ASP241WIND CHASE DR.GREENBRIAR ROADCUL-DE-SAC0.40ASP241WIND CIR.NORTHWIND DRIVECUL-DE-SAC0.23ASP241WIND CREST DR.CAMERON ROADMURRELL ROAD0.44ASP241WINDFIELD DR.STANSBERRY RD.CUL-DE-SAC0.22ASP241	WILD CHERRY LN.	BROOKDELL DRIVE	CUL-DE-SAC	0.04	ASP	24	1
WILSON-HALE RD.DAVY CROKETT PKWY.ENKA HWY.1.44ASP202WIN VUE DR.BIG ORANGE DRIVEBARDING DRIVE0.54ASP241WINCHESTER AVE.BYRD ROADCUL-DE-SAC0.10ASP241WIND CHASE DR.GREENBRIAR ROADCUL-DE-SAC0.40ASP241WIND CIR.NORTHWIND DRIVECUL-DE-SAC0.23ASP241WIND CREST DR.CAMERON ROADMURRELL ROAD0.44ASP241WINDFIELD DR.STANSBERRY RD.CUL-DE-SAC0.22ASP241	WILDERNESS DR.	RINES ROAD	CUL-DE-SAC	0.51	ASP	24	1
WIN VUE DR.BIG ORANGE DRIVEBARDING DRIVE0.54ASP241WINCHESTER AVE.BYRD ROADCUL-DE-SAC0.10ASP241WIND CHASE DR.GREENBRIAR ROADCUL-DE-SAC0.40ASP241WIND CIR.NORTHWIND DRIVECUL-DE-SAC0.23ASP241WIND CREST DR.CAMERON ROADMURRELL ROAD0.44ASP241WINDFIELD DR.STANSBERRY RD.CUL-DE-SAC0.22ASP241	WILLOW WAY	KIDWELL RIDGE ROAD	CUL-DE-SAC	0.67	ASP	24	1
WINCHESTER AVE.BYRD ROADCUL-DE-SAC0.10ASP241WIND CHASE DR.GREENBRIAR ROADCUL-DE-SAC0.40ASP241WIND CIR.NORTHWIND DRIVECUL-DE-SAC0.23ASP241WIND CREST DR.CAMERON ROADMURRELL ROAD0.44ASP241WINDFIELD DR.STANSBERRY RD.CUL-DE-SAC0.22ASP241	WILSON-HALE RD.	DAVY CROKETT PKWY.	ENKA HWY.	1.44	ASP	20	2
WIND CHASE DR.GREENBRIAR ROADCUL-DE-SAC0.40ASP241WIND CIR.NORTHWIND DRIVECUL-DE-SAC0.23ASP241WIND CREST DR.CAMERON ROADMURRELL ROAD0.44ASP241WINDFIELD DR.STANSBERRY RD.CUL-DE-SAC0.22ASP241	WIN VUE DR.	BIG ORANGE DRIVE	BARDING DRIVE	0.54	ASP	24	1
WIND CIR.NORTHWIND DRIVECUL-DE-SAC0.23ASP241WIND CREST DR.CAMERON ROADMURRELL ROAD0.44ASP241WINDFIELD DR.STANSBERRY RD.CUL-DE-SAC0.22ASP241	WINCHESTER AVE.	BYRD ROAD	CUL-DE-SAC	0.10	ASP	24	1
WIND CREST DR.CAMERON ROADMURRELL ROAD0.44ASP241WINDFIELD DR.STANSBERRY RD.CUL-DE-SAC0.22ASP241	WIND CHASE DR.	GREENBRIAR ROAD	CUL-DE-SAC	0.40	ASP	24	1
WINDFIELD DR.STANSBERRY RD.CUL-DE-SAC0.22ASP241	WIND CIR.	NORTHWIND DRIVE	CUL-DE-SAC	0.23	ASP	24	1
	WIND CREST DR.	CAMERON ROAD	MURRELL ROAD	0.44	ASP	24	1
WINDGATE CT.BRITTON DRIVECUL-DE-SAC0.11ASP202	WINDFIELD DR.	STANSBERRY RD.	CUL-DE-SAC	0.22	ASP	24	1
	WINDGATE CT.	BRITTON DRIVE	CUL-DE-SAC	0.11	ASP	20	2

			LENGTH	SURFACE	SURFACE	
ROAD	BEGINNING	ENDING	МІ	TYPE	WIDTH	CLASS
WINDHAVEN CT.	STAPLETON ROAD	CUL-DE-SAC	0.10	ASP	24	1
WINDSONG LN.	SPENCER HALE ROAD	CUL-DE-SAC	0.19	ASP	12	4
WINDSOR RD.	CARROLL ROAD	DEAD END	0.10	ASP	26	1
WINDY COVE LN.	ALLEN ROAD	FRANK HODGE ROAD	0.68	ASP	18	2
WINESAP WAY	SHINBONE	CUL-DE-SAC	0.13	ASP	24	1
WISECARVER RD.	BENT CREEK ROAD	DEAD END	0.33	BST	18	2
WISTERIA DR.	CARNATION DRIVE	CUL-DE-SAC	0.28	ASP	24	1
WITHERS CIR.	CEDAR HILL ROAD	CEDAR HILL ROAD	0.45	ASP	17	3
WITT ACRES CIR.	DEHART DRIVE	DEHART DRIVE	0.27	ASP	18	2
WITT RD.	OLD WITT ROAD	COUNTY LINE	1.22	ASP	18	2
WITT VIEW DR.	SPENCER HALE	DEAD END	0.13	ASP	20	2
WOODCHUCK DELL	ELGERLOTTE LANE	ELGERLOTTE LANE	0.11	ASP	10	4
WOODDALE RD.	COLLINSON FORD ROAD	COLLINSON FORD ROAD	0.98	ASP	22	2
WOODDAWN DR.	HILL TRAIL DRIVE	LAKEWOOD DRIVE	0.27	ASP	20	2
WOODHAVEN DR.	BROCKLAND DRIVE	BROCKLAND DRIVE	0.33	ASP	26	1
WOODS DR.	FOX DRIVE	11-E	0.15	ASP	18	2
WOODWAY DR.	RAVENWOOD DRIVE	CUL-DE-SAC	0.12	ASP	24	1
WOODWIND DR.	CLAUDETTE DRIVE	CUL-DE-SAC	0.13	ASP	20	2
WYLIE MILLER RD.	SULPHUR SPRINGS	SYKES ROAD	0.42	ASP	22	2
WYNN ST.	JULIAN AVENUE	KIDWELL RIDGE ROAD	0.21	ASP	22	2
YALE DR.	DANBURY DRIVE	BROCKLAND DRIVE	0.08	ASP	26	1
YELLOW BRICK RD.	DOGWOOD LANE	CUL-DE-SAC	0.08	ASP	22	2
YORK QUILLEN RD.	STAGECOACH ROAD	COUNTY LINE	0.53	ASP	16	3
YORKSHIRE LN.	DOVER ROAD	CUL-DE-SAC	0.10	ASP	24	1
YOUNG AVE.	MARIE STREET	MEEK STREET	0.07	ASP	24	1

TOTAL LENGTH

402.39

RESOLUTION 16-01

A RESOLUTION TO AMEND THE ZONING MAP OF HAMBLEN COUNTY, TENNESSEE, BY REZONING DISTRICT 05, TAX MAP 050A, GROUP B, CONTROL MAP 049D, PARCEL 021.00 PINE BROOKE RD. MORRISTOWN, TN. 37813 FROM R-1 TO A-1 JANUARY 21, 2016

WHEREAS, The Hamblen County Planning Commission heard the request to amend the Hamblen County Zoning Map from R-1 to A-1 on the parcel listed above located outside the Urban Growth Boundary:

WHEREAS, The Hamblen County Planning Commission does recommend approval of the rezoning request:

NOW, THEREFORE, BE IT RESOLVED that the Hamblen County Board of Commissioners does hereby approve the rezoning map amendment from R-1 to A-1 according to the attached map.

Motion was made by

Second by _____

Voting For:

Voting Against:

ATTEST:

County Clerk

AUTHENTICATED:

County Mayor

Date

HAMBLEN COUNTY PLANNING COMMISSION RECOMMENDATIONS TO THE HAMBLEN COUNTY LEGISLATIVE BODY FOR THEIR CONSIDERATION AT THE JANUARY 21, 2016 MEETING.

REZONING REQUEST

Property Owner: Rebecca Johnson

Property Address: Pine Brook Rd. Morristown, TN. 37813

District 05-Tax Map 050A Group B-Control Map 049D-Parcel 021.00

Recommend this property be rezoned from

R-1 (Residential) to A-1 (Agricultural)

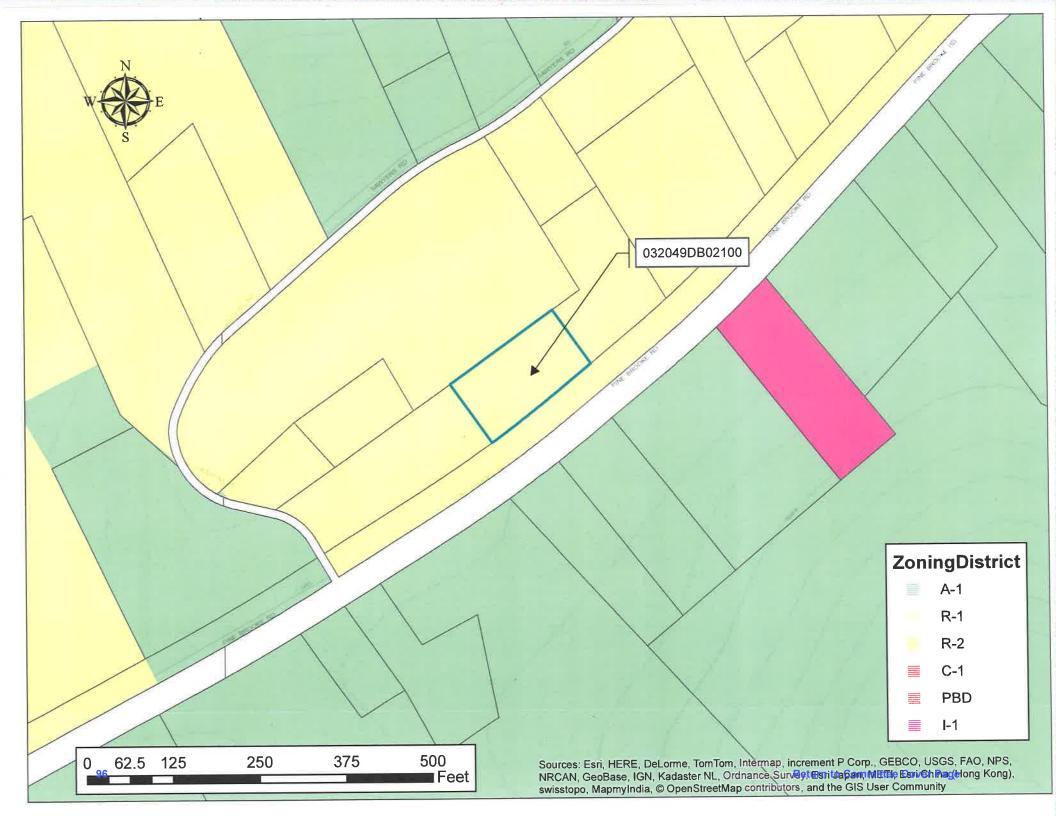
Proposed use: Placement of Single Wide Mobile Home

Certified and Recommended to the Hamblen County Legislative Body at the December 1, 2015 Planning Commission meeting.

William Hicks, Chairman Hamblen County Planning Commission

Plan e lessiman

East Tennessee Development District



RESOLUTION 16-02

A RESOLUTION TO AMEND THE ZONING MAP OF HAMBLEN COUNTY, TENNESSEE, BY REZONING DISTRICT 04, TAX MAP 051, PARCELS 029.00, PT. OF 023.00, & PT. OF 028.00 2258 SPRINGVALE RD. MORRISTOWN, TN. 37813 FROM A-1 TO C-1 JANUARY 21, 2016

WHEREAS, The Morristown Regional Planning Commission heard the request to amend the Hamblen County Zoning Map from A-1 to C-1 on the parcels listed above located inside the Urban Growth Boundary:

WHEREAS, The Morristown Regional Planning Commission does recommend approval of the rezoning request:

NOW, THEREFORE, BE IT RESOLVED that the Hamblen County Board of Commissioners does hereby approved the rezoning map amendment from A-1 to C-1 according to the attached map.

Motion was made by _____

Second by _____

Voting For:

Voting Against:

ATTEST:

AUTHENTICATED:

County Clerk

County Mayor

Date



Department of Community Development West 1st North Street Morristown, TN 37814 (423)585-4620

TO:Hamblen County CommissionFROM:Logan Engle, PlannerDATE:December 22, 2015SUBJECT:Rezoning – 2258 Springvale Road in UGBHamblen County Tax Map 051Parcel 029.00Portion ofMap 051Parcel 023.00Portion ofMap 051Parcel 028.00A1 (Agricultural) to C-1 (Commercial)

BACKGROUND:

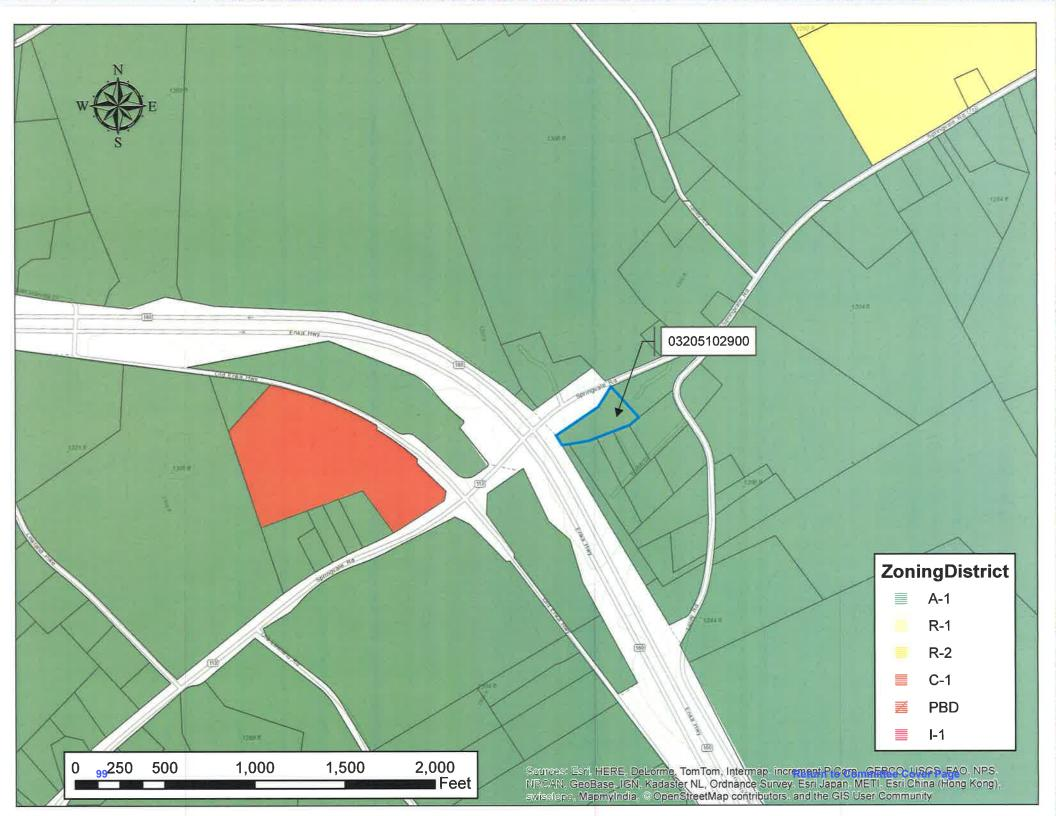
A Rezoning request has been submitted by JJK Partners, LLC for property located at 2258 Springvale Road. This property is not located in the City, but rather within the City's Urban Growth Boundary. The property is currently zoned by the County as Agricultural (A-1). The request is to rezone the entire parcel to Commercial (C-1). The requested rezoned area also includes a portion of two adjoining parcels. A combination plat showing this area has been approved by City staff and is awaiting final recording with the Hamblen County Register of Deeds. This property is being considered for development as a Dollar General store.

The site currently contains two abandoned residential structures. This tract of land is located at the corner of Highway 113/Springvale Road and Enka Highway/Highway 160.

At this time, city staff has received no complaints from adjoining property owners regarding the rezoning of the property.

RECOMMENDATION:

On December 8, 2015, the Morristown Regional Planning Commission recommended this rezoning request to the Hamblen County Commission for further consideration.







December 30, 2015

The Honorable Bill Brittain Hamblen County 511 W. Second North Street Morristown, Tennessee 37814

RE: Important Information-Price Changes

Dear Mayor Brittain:

We are committed to constantly improving our customers' entertainment and communications experience in Hamblen County, and we continue to invest in making their services even better. For example, our investment in the X1 user interface has been extremely popular and is helping customers find and enjoy the vast array of content they receive. We continue to bring customers innovative improvements like the X1 voice controlled remote control, the X1 talking guide, X1 Cloud DVR services, and the X1 Sports App. As we make these and other investments, we periodically need to adjust prices due to increases we incur in programming and other business costs. Starting February 1, 2016, new prices will apply to select XFINITY TV and Internet services and equipment as reflected in the enclosed notice.

We are committed to providing our customers with a consistently superior experience, including 24/7 customer service and on-time arrival—or we'll credit the customer \$20. We back up our services with the Comcast Customer Guarantee (visit www.comcast.com/guarantee for details).

We know you may have questions about these changes. If I can be of any further assistance, please contact me at 865.862.5001.

Sincerely,

Resal Byrd

Russell Byrd Senior Director, Government Affairs

Enclosure: Customer Notice

xfinity

IMPORTANT INFORMATION REGARDING YOUR XFINITY® SERVICES AND RATES

BULLS GAP, TN

Effective February 1, 2016

Dear Valued Customer:

We're writing to let you know that, starting on February 1, 2016, prices for select XFINITY® TV and Internet services and fees will change.

Such changes are a function of a variety of factors, including increases to programming and business costs, as well as product and technology upgrades. Please note that we have also eliminated some fees and are making efforts to minimize the scope of our increases.

Sincerely,

Comcast

If you're currently receiving services on a promotional basis, under a minimum term agreement associated with a specific rate, or in the guarantee period of one of our SurePrice" plans, the prices for those specific services will not be affected during the applicable period_For more information about our products and services, visit www.xfinity.com. Increases in the equipment and outlet charges, the Broadcast TV Fee and Regional Sports Fee will apply.

SA COMCAST

CHANNEL LINEUP Effective February 1, 2016							
		SD = STANDAR HD = HIGH-D					
) BASI	C'	DIGITA		TER ²		
Includes ti	he chan	nels listed below.			Basic plus the channels		
SD	HD		listed be				
1		XFINITY ON DEMAND	SD	HD ³			
2	440	WETP (PBS)	14	1216			
3	471	QVC	17		C-SPAN		
4		WCYB (THE CW)	18		002107100200		
5	432	WCYB (NBC)	19		TBN		
6		WATE (ABC)	20	10.1	POP		
7		WAPK (MYTV)	21	421	TBS		
8		WLOS (ABC)	22	415	HGTV		
9	434	WEMT (FOX)	23	473	MTV		
10		WBIR (NBC)	24	452			
11		WVLT (CBS)	25	441	THE WEATHER CHANNEL		
12		WLFG (INR)	26	474	VH1		
13	431	WKPT (ABC)	27	424	DISCOVERY CHANNEL		
15 -	384	HSN	28	400	FOX SPORTS		
16	433	WJHL (CBS)	20	400	SOUTHEAST		
88/186		EVINE LIVE	29	422	HISTORY		
89		HSN2	30	459	LIFETIME		
98		ION	31	423	CNN		
99		GOVERNMENT ACCESS	32	410	A&E		
203		WETP (WORLD)	33	407	TNT		
204		WETP (CREATE)	34	401	FS SOUTH		
205		WEMT (MOVIES!)	35	403	ESPN		
230		WKPT (TNN)	36	404	ESPN2		
231		WKPT (RETRO)	38	470	CNBC		
232		WJHL (METV)	39	444	ABC FAMILY		
233		WJHL (WEATHER)	40	420	USA NETWORK		
			41	451	FX		

42	397	HLN	114	1225	BBC AMERICA
42 43	397 395	TCM	114	464	FYI
	395 427	SYFY	116	1271	H2
44			117	455	WETV
45	443	NICKELODEON			
46	399	MSNBC	118	461	ESQUIRE NETWORK
47	428	FOX NEWS CHANNEL	119	465	LMN
48	442	CARTOON NETWORK	128	1505	SPROUT
49/188		JEWELRY TELEVISION	179	1325	GSN
50	445	DISNEY CHANNEL	189	1435	UP
51	430	BRAVO	244		INSP
52		3ABN	256	468	HALLMARK MOVIES &
53	475	BET	700	1715	MYSTERIES
54		GALAVISION	728	1715	FXX
55	414	FOOD NETWORK	730	448	NBCSN
56/123	1334	OXYGEN	732	450	FOX SPORTS 1
57	398	TRUTV	739	402/	SEC NETWORK
58	457	E!	761/	480/	SEC NETWORK
59	426	ANIMAL PLANET	762	481	OVERFLOW
60	425	TLC	102	1739/	0121112011
61		TV LAND		1740	
62	476	CMT		409	UNIVERSAL
63	453	COMEDY CENTRAL		411	PALLADIA
64	458	TRAVEL CHANNEL		412	VELOCITY
66	429	AMC	DICITA		CDDED3
69	405	GOLF CHANNEL			ERRED ³ arter plus the channels
70	385	HALLMARK CHANNEL	listed bei		arter plus the channels
103	1116	BLOOMBERG	SD	HD ⁷	
104		C-SPAN2	100		BBC WORLD NEWS
105		C-SPAN3	102	449	ESPNEWS
106	469	FOX BUSINESS	107	110	AL JAZEERA AMERICA
100	100	NETWORK	108	1262	NAT GEO WILD
109	413	NATIONAL	110	446	SCIENCE
		GEOGRAPHIC	112	440	AMERICAN
	4000	CHANNEL	112		HEROES CHANNEL
111	1232	INVESTIGATION DISCOVERY	113	466	DESTINATION AMERICA
		DISCOTEN			

SABFFON9

8396/5100

101		
121		DIY NETWORK
122		COOKING CHANNEL
125		OWN
129		NICKTOONS
130	1511	
130	1511	DISCOVERY FAMILY
		CHANNEL
131		NICK JR.
132		NICK 2
133		TEENNICK
134		ENCORE FAMILY
135	447	DISNEY XD
138		DISNEY JUNIOR
139		MTV HITS
140		MTV2
141		TR3S
142		BET JAMS
143		VH1 CLASSIC
144		VH1 SOUL
145		CMT PURE COUNTRY
147		GAC
148	454	FUSE
150	467	
	407	
152		ENCORE ACTION
154		ENCORE SUSPENSE
156		ENCORE CLASSIC
158		ENCORE BLACK
160		ENCORE WESTERNS
163		LOGO
164	456	IFC
165		SUNDANCETV
167	1862	INDIEPLEX
168	1816	RETROPLEX
	1010	
169		OVATION
170		FLIX
173	463	TV ONE
174		CENTRIC
176		REELZ CHANNEL
182		DISCOVERY LIFE
102		CHANNEL
045		
245		PIVOT
246		DAYSTAR
247		THE WORD NETWORK
249		FAMILYNET
259		EX MOVIE CHANNEL
261		EL REY
276	1711	NHL NETWORK
279	479	MLB NETWORK
734	478	NBATV
735	396	ESPNU
736	406	NFL NETWORK
738	1631	SPORTSMAN
		CHANNEL
744	393	CBS SPORTS
		NETWORK
	460	MGM HD
SPORTS PACKAG		RTAINMENT
		with a minimum of
Available a Digital Star	ia carte ter.	e with a minimum of
SD	HD	
	449	ECONEWIC
102/ 722	449	ESPNEWS
	4744	RFD-TV
276	1711	NHL NETWORK

717		CRIME &
		INVESTIGATION NETWORK
710		
718		MILITARY HISTORY
719		OUTSIDE TELEVISION
720		WFN
721		TVG
723		FCS ATLANTIC
724		FCS CENTRAL
725		FCS PACIFIC
726		ESPN CLASSIC
729		BEIN SPORTS (ENGLISH)
731	1630	OUTDOOR CHANNEL
734	478	NBA TV
735	396	ESPNU
736	406	NFL NETWORK
737	1612	TENNIS CHANNEL
740		ESPN GOAL LINE/
		BUZZER BEATER ¹⁰
741	390	NFL REDZONE ⁴
742	1730	BTN
743		PAC-12 NETWORK
744	393	CBS SPORTS
	000	NETWORK
763		CSN MID-ATLANTIC
MUSIC C	CHOIC	E ^{2,5}
SD	HD	
801-850		MUSIC CHOICE
PRE	MIUN	1 CHANNELS ^{5,8}
	and the second	Digital TV Packages or
		with minimum of Limited
		converter.
Basic and	a digita.	l converter.
	a digita. ITH HI	l converter.
Basic and HBO [®] W ON DEM	a digita ITH HI AND	l converter.
Basic and HBO [*] W ON DEM SD	a digita ITH HI AND HD	l converter. 30°
Basic and HBO [®] W ON DEM SD 302	a digita ITH HI AND	HBO
Basic and HBO [®] W ON DEM SD 302 303	a digita ITH HI AND HD	нео нво нво2
Basic and HBO* W ON DEM SD 302 303 304	a digita ITH HI AND HD	I converter. 30° HBO HBO2 HBO SIGNATURE
Basic and HBO* W ON DEM SD 302 303 304 305	a digita ITH HI AND HD	I converter. BO* HBO HBO2 HBO SIGNATURE HBO FAMILY
Basic and HBO* W ON DEM SD 302 303 304	a digita ITH HI AND HD	I converter. 30° HBO HBO2 HBO SIGNATURE
Basic and HBO* W ON DEM SD 302 303 304 305	a digita ITH HI AND HD	I converter. BO* HBO HBO2 HBO SIGNATURE HBO FAMILY
Basic and HBO* W ON DEM SD 302 303 304 305 306	a digita ITH HI AND HD	HBO HBO2 HBOSIGNATURE HBO FAMILY HBO COMEDY
Basic and HBO* W ON DEM SD 302 303 304 305 306 307	a digita ITH HI AND HD	HBO HBO2 HBOSIGNATURE HBO FAMILY HBO COMEDY HBO (W)
Basic and HBO* W ON DEM SD 302 303 304 305 306 307 311 312	a digita ITH HI AND HD 416	HBO HBO2 HBO SIGNATURE HBO FAMILY HBO COMEDY HBO (W) HBO ZONE HBO LATINO
Basic and HBO* W ON DEM SD 302 303 304 305 306 307 311 312 CINEMA	a digita ITH HI AND HD 416	HBO HBO2 HBO SIGNATURE HBO FAMILY HBO COMEDY HBO (W) HBO ZONE
Basic and HBO* W ON DEM SD 302 303 304 305 306 307 311 312 CINEMA ON DEM	a digita ITH HI AND HD 416	HBO HBO2 HBO SIGNATURE HBO FAMILY HBO COMEDY HBO (W) HBO ZONE HBO LATINO
Basic and HBO* W ON DEM SD 302 303 304 305 306 307 311 312 CINEMA ON DEM SD	a digita ITH HI AND HD 416 X* WI AND HD	HBO HBO2 HBO SIGNATURE HBO FAMILY HBO COMEDY HBO (W) HBO ZONE HBO LATINO TH CINEMAX*
Basic and HBO* W ON DEM SD 302 303 304 305 306 307 311 312 CINEMA ON DEM SD 320	a digita ITH HI AND HD 416	HBO HBO2 HBO SIGNATURE HBO FAMILY HBO COMEDY HBO (W) HBO ZONE HBO LATINO TH CINEMAX*
Basic and HBO* W ON DEM SD 302 303 304 305 306 307 311 312 CINEMA ON DEM SD	A digita. ITH HI AND HD 416 X* WI AND HD 417	HBO HBO2 HBO SIGNATURE HBO FAMILY HBO COMEDY HBO (W) HBO ZONE HBO LATINO TH CINEMAX*
Basic and HBO* W ON DEM SD 302 303 304 305 306 307 311 312 CINEMA ON DEM SD 320	a digita ITH HI AND HD 416 X* WI AND HD	HBO HBO2 HBO SIGNATURE HBO FAMILY HBO COMEDY HBO (W) HBO ZONE HBO LATINO TH CINEMAX*
Basic and HBO* W ON DEM SD 302 303 304 305 306 307 311 312 CINEMA ON DEM SD 320 321	A digita. ITH HI AND HD 416 X* WI AND HD 417	HBO HBO2 HBO SIGNATURE HBO SIGNATURE HBO FAMILY HBO COMEDY HBO (W) HBO ZONE HBO LATINO TH CINEMAX*
Basic and HBO* W ON DEM SD 302 303 304 305 306 307 311 312 CINEMA SD 320 321 322 324	A digita. ITH HI AND HD 416 X* WI AND HD 417	HBO HBO2 HBO SIGNATURE HBO FAMILY HBO COMEDY HBO COMEDY HBO ZONE HBO LATINO TH CINEMAX* CINEMAX MOREMAX CINEMAX (W) ACTIONMAX
Basic and HBO* W ON DEM SD 302 303 304 305 306 307 311 312 CINEMA SD 320 321 322 324 322 324 325	A digita. ITH HI AND HD 416 X* WI AND HD 417	HBO HBO2 HBO SIGNATURE HBO FAMILY HBO COMEDY HBO COMEDY HBO ZONE HBO LATINO TH CINEMAX* CINEMAX MOREMAX CINEMAX (W) ACTIONMAX THRILLERMAX
Basic and HBO* W ON DEM SD 302 303 304 305 306 307 311 312 CINEMA SD 320 321 322 324 322 324 325 327	A digita. ITH HI AND HD 416 X* WI AND HD 417	HBO HBO2 HBO SIGNATURE HBO FAMILY HBO COMEDY HBO COMEDY HBO ZONE HBO LATINO TH CINEMAX* CINEMAX MOREMAX CINEMAX (W) ACTIONMAX THRILLERMAX MOVIEMAX
Basic and HBO* W ON DEM SD 302 303 304 305 306 307 311 312 CINEMA SD 320 321 322 324 322 324 325 327 328	A digita. ITH HI AND HD 416 X* WI AND HD 417	HBO HBO2 HBO SIGNATURE HBO FAMILY HBO COMEDY HBO COMEDY HBO ZONE HBO LATINO TH CINEMAX* CINEMAX CINEMAX CINEMAX CINEMAX CINEMAX MOREMAX CINEMAX CINEMAX CINEMAX CINEMAX CINEMAX CINEMAX
Basic and HBO* W ON DEM SD 302 303 304 305 306 307 311 312 CINEMA SD 320 321 322 324 322 324 325 327 328 329	A digita. ITH HI AND HD 416 X* WI AND HD 417	HBO HBO2 HBO SIGNATURE HBO FAMILY HBO COMEDY HBO COMEDY HBO ZONE HBO LATINO TH CINEMAX* CINEMAX CINEMAX CINEMAX CINEMAX CINEMAX CINEMAX CINEMAX CINEMAX CINEMAX CINEMAX CINEMAX CINEMAX S STARMAX
Basic and HBO* W ON DEM SD 302 303 304 305 306 307 311 312 CINEMA SD 320 321 322 324 322 324 325 327 328	A digita. ITH HI AND HD 416 X* WI AND HD 417	HBO HBO2 HBO SIGNATURE HBO FAMILY HBO COMEDY HBO COMEDY HBO ZONE HBO LATINO TH CINEMAX* CINEMAX CINEMAX CINEMAX CINEMAX CINEMAX MOREMAX CINEMAX CINEMAX CINEMAX CINEMAX CINEMAX CINEMAX
Basic and HBO* W ON DEM SD 302 303 304 305 306 307 311 312 CINEMA ON DEM SD 320 321 322 324 325 327 328 329 330	a digita ITH HI AND 416 X° WI AND HD 417	HBO HBO2 HBO SIGNATURE HBO FAMILY HBO COMEDY HBO COMEDY HBO ZONE HBO LATINO TH CINEMAX* CINEMAX CINEMAX CINEMAX CINEMAX CINEMAX CINEMAX CINEMAX CINEMAX CINEMAX CINEMAX CINEMAX CINEMAX S STARMAX
Basic and HBO* W ON DEM SD 302 303 304 305 306 307 311 312 CINEMA ON DEM SD 320 321 322 324 325 327 328 329 330	a digita ITH HI AND HD 416 X* WI AND HD 417	HBO HBO2 HBO2 HBO3IGNATURE HBO FAMILY HBO COMEDY HBO COMEDY HBO ZONE HBO ZONE HBO LATINO TH CINEMAX CINEMAX CINEMAX CINEMAX (W) ACTIONMAX THRILLERMAX MOVIEMAX CINEMÁX 5 STARMAX OUTERMAX
Basic and HBO* W ON DEM SD 302 303 304 305 306 307 311 312 CINEMA ON DEM SD 320 321 322 324 322 324 325 327 328 329 330 SHOWT	a digita ITH HI AND HD 416 X* WI AND HD 417	HBO HBO2 HBO2 HBO3IGNATURE HBO FAMILY HBO COMEDY HBO COMEDY HBO ZONE HBO ZONE HBO LATINO TH CINEMAX CINEMAX CINEMAX CINEMAX (W) ACTIONMAX THRILLERMAX MOVIEMAX CINEMÁX 5 STARMAX OUTERMAX
Basic and HBO* W ON DEM SD 302 303 304 305 306 307 311 312 CINEMA ON DEM SD 320 321 322 324 322 324 325 327 328 329 330 SHOWT ON DEM	a digita ITH HI AND HD 416 HD 417 HD 417	HBO HBO2 HBO2 HBO3IGNATURE HBO FAMILY HBO COMEDY HBO COMEDY HBO ZONE HBO ZONE HBO LATINO TH CINEMAX CINEMAX CINEMAX CINEMAX (W) ACTIONMAX THRILLERMAX MOVIEMAX CINEMÁX 5 STARMAX OUTERMAX
Basic and HBO* W ON DEM SD 302 303 304 305 306 307 311 312 CINEMA ON DEM SD 320 321 322 324 322 324 325 327 328 329 330 SHOWT SD	a digita ITH HI AND HD 416 416 417 417 417 417 HD HD	HBO HBO2 HBO SIGNATURE HBO SIGNATURE HBO FAMILY HBO COMEDY HBO COMEDY HBO ZONE HBO LATINO TH CINEMAX* CINEMAX
Basic and HBO* W ON DEM SD 302 303 304 305 306 307 311 312 CINEMA SD 320 321 322 324 325 327 328 322 324 325 327 328 329 330 SHOWT SD 340	a digita ITH HI AND HD 416 X* WI AND HD 417	HEO HBO2 HBO2 HBO SIGNATURE HBO FAMILY HBO COMEDY HBO COMEDY HBO ZONE HBO LATINO TH CINEMAX* CINEMAX
Basic and HBO* W ON DEM SD 302 303 304 305 306 307 311 312 CINEMA SD 320 321 322 324 325 327 328 322 324 325 327 328 329 330 SHOWT SD 340 340 341	a digita ITH HI AND HD 416 X* WI AND HD 417	HBO HBO2 HBO2 HBO SIGNATURE HBO FAMILY HBO COMEDY HBO COMEDY HBO ZONE HBO LATINO TH CINEMAX* CINEMAX
Basic and HBO* W ON DEM SD 302 303 304 305 306 307 311 312 CINEMA SD 320 321 322 324 325 327 328 322 324 325 327 328 329 330 SHOWT SD 340 340 341	a digita ITH HI AND HD 416 X* WI AND HD 417	HBO HBO2 HBO SIGNATURE HBO FAMILY HBO COMEDY HBO COMEDY HBO ZONE HBO LATINO TH CINEMAX* CINEMAX

347

SHO EXTREME

THE MC	VIE CI	HANNEL® WITH	50	445	DISNEY CHANNEL
		HANNEL®	55	414	FOOD NETWORK
ON DEP	MAND		104		C-SPAN2
SD	HD		109	413	NATIONAL
350	1970	THE MOVIE CHANNEL	109	413	GEOGRAPHIC
352		THE MOVIE CHANNEL			CHANNEL
001		XTRA	110	446	SCIENCE
			121		DIY NETWORK
		STARZ [®]	128	1505	SPROUT
ON DEM	MAND		130	1511	DISCOVERY FAMILY
SD	HD		150	1011	CHANNEL
370	419	STARZ	133		TEENNICK
371		STARZ EDGE		447	DISNEY XD
372		STARZ IN BLACK	135	447	DISINEY XD
373		STARZ KIDS & FAMILY	PAY-PE		A/5
374		STARZ CINEMA	SD		
375		STARZ COMEDY		HD	
375		STANZ GUIVIEDT	501	1871	PAY-PER-VIEW EVENTS 1
PLAYB	ov*		500		
SD	HD		502		PAY-PER-VIEW EVENTS 2
	пр		503		ADULT PROGRAMM
543		PLAYBOY TV		,	
			544-546/ 548-551	/	ADULT PROGRAMM
AL	-A CA	RTE SERVICES	340-331		
			DIGITAL	SPOR	RTS PACKAGES
DIGITA	L ECOI	NOMY	SD	HD	
Includes I				••-	
the chanr		a pelow.	751-760	1750	NBA LEAGUE PASS
SD	HD ¹¹		751-760	1750	MLS DIRECT KICK
17		C-SPAN	781-783	1772	NHL CENTER ICE
19		TBN	781-783	1772	MLB EXTRA INNING
20		POP			
25	441	THE WEATHER			
		CHANNEL			
27	424	DISCOVERY CHANNEL			
29	422	HISTORY			
30	459	LIFETIME			
31	423	CNN			
32	410	A&E			
40	420	USA NETWORK			
47	428	FOX NEWS CHANNEL			
48	442	CARTOON NETWORK			
49/188		JEWELRY TELEVISION			
50	445	DISNEY CHANNEL			
53	475	BET			
55	414	FOOD NETWORK			
57	398	TRUTV			
58	457	E!			
59	426	ANIMAL PLANET			
61	420	TVLAND			
	450				
63	453	COMEDY CENTRAL			
66	429	AMC			
70	385	HALLMARK CHANNEL			
104		C-SPAN2			
116	1271	H2			
244		INSP			
247		THE WORD NETWORK			
FAMILY	TIER ⁹				
SD	HD				
17		C-SPAN			
19		TBN			
22	415	HGTV			
25	441	THE WEATHER CHANNEL			
42	207				
	397	HLN NICKELODEON			
45	443	NICKELODEON			

SABFFONA

SPROUT DISCOVERY FAMILY CHANNEL

ADULT PROGRAMMING

MLB EXTRA INNINGS

EVENTS 2 ADULT PROGRAMMING

279

479 MLB NETWORK

Programming, services and features are subject to change. Subscription to Limited Basic is required to receive any other level of video service. Additional equipment required to receive certain services including, but not limited to Premium services. Customer must purchase or rent a converter for a separate charge to receive certain services. HD service may require certain levels of service or subscription to premium channels for some programming. Certain services are available separately or as part of another level of service. Comcast service is subject to Comcast's standard terms and conditions of service. All Trademarks are the property of their respective owners. ©2016 Comcast. All rights reserved.

CHANNEL LINEUP

- 1 Limited Basic Service. Additional equipment may be required; additional service charges may apply
- 2 Requires subscription to Limited Basic.
- 3 Requires minimum level of subscription to Digital Starter. NFL RedZone airs live on Sunday afternoons (~11:30am to ~8:00pm) during football games throughout the NFL regular season,
- 5
- Additional equipment is required; additional service charges may apply. Must have a High-Definition capable television set or monitor and High-Definition service (for an 6 additional fee) or a CableCARD on each outlet. Not available on Digital Adapters.
- Requires subscription to Digital Preferred or higher.
- HD Premlum Service. Requires subscription to the Individual premlum service.
- 9 Limited Basic and a digital device are required to receive this service; additional service charges
- may apply. 10 ESPN Goal Line airs Saturdays (≈12:00pm to ≈12:00am) during football games throughout the NCAA Football regular season
- 11 Regulres subscription to Digital Economy

SERVICES AND PRICING

- Certain services available separately or as a part of other levels of service. Corncast service is subject to Corncast's standard terms and conditions of service. Unless otherwise specified. prices shown are the monthly charge for the corresponding service, equipment or package. Prices shown do not include applicable taxes, franchise fees, FCC fees, Regulatory Recovery Fee, Public Access fees, other state or local fees or other applicable charges (e.g., per-call toll or international charges). Prices, services and features are subject to change. If you are a video service customer and you own a compatible digital converter or CableCARD device, please call 1-800-XFINITY for pricing information or visit www.xfinity.com/equipmentpolicy. © 2016 Comcast_All rights reserved.
- 2 Requires a Voice/Data Modern.
- XFINITY Home Secure requires 2 year minimum term agreement with early termination fee if terminated prior to end of term. For additional information on XFINITY Home Security go to www. xfinity.com/home. License #s: AL: 001484, 001504; AR: 12-030; GA: LVU406303, LVU406264, LVU406190; LVU406354; LA: F1691; MS: 15018010; SC: SCBA-13497, SCFA-13440; TN: ACL 1597, ACL 1604; TX: B-16922,-02571, ACR-1672104,-1818; VA: 2705145289, DCJS 11-7361
- SurePrice only available for 12 months to XF Triple Play, XF Secure Triple Play or Quad Play 4 customers after 12 or 24 month promotional package.
- SurePrice only available for 12 months to XF Starter Double Play, XF Preferred Double Play, 5 XF Preferred Plus Double Play and XF Premier Double Play customers after 12 or 24 month promotional package.
- Requires digital converter or CableCARD and Limited Basic 6
- Requires digital converter and purchase of Limited Basic.
- Requires Digital Starter. 8
- Not available to customers with Limited Basic only. Must subscribe to HD Technology Fee to receive HD programming.
- 10 Requires HD Technology Fee, Digital Additional Outlet service required for DVR Service on additional outlets
- 11 Sold only with Digital Additional Outlet Service for up to 3 TVs, maximum 3 clients per household. Requires HD Technology Fee and professional installation. Not available to customers with I Imited Basic only
- 12 Not available to Limited Basic only customers. Digital service tier on additional outlet corresponds to digital service tier on primary outlet.
- 13 Includes digital adapter and remote. Digital service tier on additional outlet corresponds to digital service tier on primary outlet. Does not include access to On Demand content, premium channels or programming guide. Not available to customers with Limited Basic only.
- 14 Requires digital converter and Limited Basic. Sports packages will automatically renew at the start of each season at that season's full-season early-bird rate, provided Corncast still carries the package. Subscription will automatically be billed in 4 total payments. Call 1-800-XFINITY to cancel subscription or automatic renewal up to 30 days into the season. Charges are non-refundable after the first 30 days of the season. Other restrictions may apply. Customers enrolled in the auto-renewal program moving to another Comcast serviceable address and continuing service with Comcast in or out of season, will remain enrolled in the auto-renewal program.
- 15 One month minimum purchase required. Not available in all areas
- 16 Price of Pay-Per-View and On Demand Movie or Event is displayed prior to the completion of the Pay-Per-View or On Demand ordering process

- 17 Requires digital converter and Limited Basic to receive Streampix® on television. Streampix® included with the following tiers of service: Blast!® Plus, Internet Plus, XF Starter Double Play, XF Preferred Double Play, XF Preferred Plus Double Play, XF Premier Double Play, XF Starter Triple Play, XF Preferred Triple Play, XF Preferred Plus Triple Play, XF Premier Triple Play, XF Starter Secure Triple Play, XF Preferred Secure Triple Play, XF Preferred Plus Secure Triple Play, XF Premier Secure Triple Play, XF Starter Secure Quad Play, XF Preferred Secure Quad Play, XF Preferred Plus Secure Quad Play, XF Premier Secure Quad Play. HD content requires subscription to HD Technology fee. Streaming to iOS device requires XFINITY TV app, Internet service with bandwidth of at least 600 Kbps and a subscription to Limited Basic. Streaming to laptop/computer requires equipment meeting minimum requirements posted at http://customer. comcast.com/help-and-support/internet/requirements-to-run-xtinlty-internet-service/ , Internet service with bandwidth of at least 600Kbps and a subscription to Limited Basic.
- 18 Product installations include installations up to 125 feet from existing Comcast plant. Custom Installations include installations which require in-wall wiring or installations in extensive drop ceilings, basements or crawl spaces.
- 19 See http://www.xfinity.com/spp for information on Service Protection Plan.
- 20 Applies to XFINITY TV Digital Starter and above.
- 21 Contact 1-800-XFINITY for questions regarding equipment replacement charges.
- 22 Does not apply to CableCARD Self Install Kit.
- 23 Requires a Voice/Data Modem, Unlimited Local and Long Distance package pricing applies only to direct dialed calls from home to locations included in the plan. Plans do not include other international calls. For more information regarding XFINITY Voice pricing go to http://www.xfinity. com/corporate/about/phonetermsofservice/comcastdigitalvoice/cdvrstatepricing.html.
- 24 Not available to customers who also have XFINITY Internet.
- 25 Voice/Data modern required. For more information regarding XFINITY Internet go to http://www. xfinity com/internet-service.html.
- 26 Download speed up to 10 Mbps and upload speed up to 2 Mbps. Many factors affect speed Actual speeds may vary and are not guaranteed

SABFFONB

12/4/15 1:04 PM

SERVICES AND PRICING

Effective February 1, 2016

	CURRENT	NEW PRICE
QUAD PLAYS	PRICE	FRICE
XF Starter Secure Quad Play ³		ſ
Includes Digital Starter and Streampix® for primary outlet, Blast!® Internet, XFINITY Voice Unlimited and XFINITY Horne – Secure	\$189.95	No Change
SurePrice ⁴ XF Preferred Secure Quad Play ³ Includes Digital Preferred, Starz [®] and Streampix [®] for	\$159.99	No Change
primary outlet, HD Technology Fee, Blast! [®] Internet, XFINITY Voice Unlimited and XFINITY Home – Secure SurePrice ⁴	\$209.95 \$179.99	No Change No Change
XF Preferred Plus Secure Quad Play ³ Includes Digital Preferred, Starz [®] , Showtime [®] , The Movie Channel [®] and Streampix [®] for primary outlet, HD Technology Fee, Blastt [®] Internet, XFINITY Voice Unlimited and XFINITY Home – Secure SurePrice ⁴	\$229.95 \$199.99	No Change
XF Premier Secure Quad Play ³ Includes Digital Premier, Streampix [®] and AnyRoom [®] DVR Service for primary outlet, HD Technology Fee, Blastf [®] Internet, XFINITY Voice Unlimited and XFINITY Home –	ţısılış	
Secure	\$249.95	No Change
SurePrice ⁴ TRIPLE PLAYS (Voice	\$219.99	No Change
		ľ
XF Starter Triple Play Includes Digital Starter and Streampix [®] for primary outlet, Blast! [®] Internet and XFINITY Voice Unlimited SurePrice ⁴	\$150.00 \$129.99	No Change No Change
XF Preferred Triple Play Includes Digital Preferred, Starz [®] and Streampix [®] for primary outlet, HD Technology Fee, Blast! [®] Internet and XFINITY Voice Unlimited	\$170.00	No Change
SurePrice ⁴	\$149.99	No Change
XF Preferred Plus Triple Play Includes Digital Preferred, Starz [®] , Showtime [®] , The Movie Channel [®] and Streampix [®] for primary outlet, HD Technology Fee, Blastl [®] Internet and XFINITY Voice Unlimited	\$190.00	No Change
SurePrice4	\$169.99	No Change
XF Premier Triple Play Includes Digital Premier, Streampix [®] and AnyRoom [®] DVR Service for primary outlet, HD technology Fee, Blast! [®]		
Internet and XFINITY Voice Unlimited SurePrice*	\$210.00 \$189.99	No Change No Change
TRIPLE PLAYS (Home		in onunge
XF Starter Secure Triple Play ³		1
Includes Digital Starter and Streampix® for primary outlet, BlastI® Internet and XFINITY Home – Secure	\$150.00	No Change
SurePrice ⁴ XF Preferred Secure Triple Play ³ Includes Digital Preferred, Starz [®] and Streampix [®] for primary outlet, HD Technology Fee, Blast [®] Internet and	\$129.99	No Change
XFINITY Home – Secure SurePrice ⁴	\$170.00 \$149.99	No Change No Change
XF Preferred Plus Secure Triple Play ³ Includes Digital Preferred, Starz ⁹ , Showtime [®] , The Movie Channel [®] and Streampix [®] for primary outlet, HD Technology Fee, Blastt [®] Internet and XFINITY Home –		
Secure	\$190.00	No Change
SurePrice4	\$169.99	No Change

XF Premier Secure Triple Play³ Includes Digital Premier, Streampix® and AnyRoom® DVR Service for primary outlet, HD Technology Fee, Blast!® Internet and XFINITY Home - Secure

SurePrice4

\$189.99 No Change **DOUBLE PLAYS**

\$210.00 No Change

Performance 10 Saver Double Play Includes Performance Internet and XFINITY Voice Unlimited Saver \$59.95 No Change Internet Plus Includes Limited Basic, choice of HBO® or Showtime®, Streampix®, a standard definition digital converter and remote for the primary outlet and Performance Internet \$69.95 \$71.95 Blast!® Plus Includes Digital Economy and Streampix® for primary outlet and Blast!® Internet \$89.95 \$84.95 XF Starter Double Play Includes Digital Starter and Streampix[®] for primary outlet and Blastl[®] Internet \$130.00 No Change SurePrice⁵ \$109.99 No Change XF Preferred Double Play Includes Digital Preferred, Starz® and Streampix® for primary outlet, HD Technology Fee and Blast!® Internet \$150.00 No Change SurePrice⁵ \$129.99 No Change XF Preferred Plus Double Play Includes Digital Preferred, Starz[®], Showtime[®], The Movie Channel[®] and Streampix[®] for primary outlet, HD Technology Fee and Blast!® Internet \$170.00 No Change SurePrice^s \$149.99 No Change XF Premier Double Play Includes Digital Premier, Streampix® and AnyRoom® DVR Service for primary outlet, HD Technology Fee and Blast!® Internet \$190.00 No Change SurePrice⁵ \$169.99 No Change XFINITY TV¹ (monthly) CURRENT NEW PRICE PRICE

BASIC SERVICES

Limited Basic Broadcast TV Fee	\$21.95 \$3.25	\$22.45 \$5.00
DIGITAL SERVICES		
Digital Economy Includes Limited Basic, additional digital channels and a standard definition digital converter and remote for the primary outlet, access to Pay-Per-View and On Demand programming and Music Choice [®] Digital Starter Includes Limited Basic, additional digital channels and a	\$39.95	No Change

\$64.95	\$62.45	standard definition digital converter and remote for the primary outlet, MoviePlex, access to Pay-Per-View and On Demand programming and Music Choice*
		Digital Preferred Includes Digital Starter, additional digital channels,
\$82.90	\$80.40	Encore®, access to Pay-Per-View and On Demand programming and Music Choice®
No Change	\$108.95	Digital Preferred Plus Includes Digital Preferred, Starz [®] , Showtime [®] and The Movie Channel [®] for primary outlet
No Change	\$128.95	Digital Premier Includes Digital Preferred, HBO®, Starz®, Showtime®, The Movie Channel® and Cinemax® for primary outlet

SABFFONC

BASIC AND DIGITAL ANCILLARY SERVICES

DASIC AND DIGITAL ANCILLA	RT SERVICE	
HBO®6	\$15.00	No Change
Showtime ^{®6}	\$14.99	\$15.00
Starz® ⁶	\$14.99	\$15.00
Cinemax ^{®6}	\$14.99	\$15.00
The Movie Channel®	\$14.99	\$15.00
Playboy® TV ⁶	\$19.99	No Change
Family Tier	\$14.99	No Change
Sports Entertainment Package [®]	\$9.95	No Change
HD Technology Fee ⁹	\$9.95	No Change
DVR Service ¹⁰	\$10.00	No Change
AnyRoom [®] DVR Service ¹¹	\$10.00	No Change
Digital Additional Outlet Service ¹²	\$9.95	No Change
Digital Adapter Additional Outlet Service ¹³	\$2.99	\$3.99
Digital Preferred Tier ⁸	\$17.95	No Change
PAY-PER-VIEW AND ON D SUBSCRIPTION SERVICES ¹⁴ (month		noted)
Eros Now On Demand	\$12.99	No Change
here! TV On Demand	\$7.99	No Change
Filipino On Demand	\$7.99	No Change
The Jewish Channel On Demand	\$6.99	No Change
Vivid On Demand Subscription ¹⁵	\$19.99	No Change
Too Much for TV On Demand	\$14.99	No Change
Disney Family Movies On Demand		No Change
Pay-Per-View and On Demand Movies and Events ¹⁶ (per title or event)		S VARY
Streampix ^{®17}	\$4.99	No Change
Gaiam TV Fit & Yoga On Demand		No Change
SPORTS PACKAGES		
MLB Extra Innings®	Call 1-800-XF	NITY for Pricin
MLB Extra Innings® MLS Direct Kick	Call 1-800-XFI Call 1-800-XFI	
MLB Extra Innings® MLS Direct Kick NHL® Center Ice®	Call 1-800-XFI	NITY for Pricin
MLS Direct Kick		NITY for Pricin NITY for Pricin
MLS Direct Kick NHL® Center Ice®	Call 1-800-XFI Call 1-800-XFI Call 1-800-XFI	NITY for Pricin NITY for Pricin
MLS Direct Kick NHL® Center Ice® NBA League Pass VIDEO EQUIPMEN	Call 1-800-XFI Call 1-800-XFI Call 1-800-XFI T	NITY for Pricin NITY for Pricin NITY for Pricin
MLS Direct Kick NHL® Center Ice® NBA League Pass VIDEO EQUIPMEN Limited Basic Only Converter	Call 1-800-XFI Call 1-800-XFI Call 1-800-XFI T \$1,00	NITY for Pricin NITY for Pricin NITY for Pricin NO Change
MLS Direct Kick NHL® Center Ice® NBA League Pass VIDEO EQUIPMEN Limited Basic Only Converter Digital Converter	Call 1-800-XFI Call 1-800-XFI Call 1-800-XFI T \$1.00 \$2.50	NITY for Pricin NITY for Pricin NITY for Pricin No Change No Change
MLS Direct Kick NHL® Center Ice® NBA League Pass VIDEO EQUIPMEN Limited Basic Only Converter Digital Converter Remote Control	Call 1-800-XFI Call 1-800-XFI Call 1-800-XFI T \$1.00 \$2.50 \$0.20	NITY for Pricin NITY for Pricin NITY for Pricin No Change No Change No Change
MLS Direct Kick NHL® Center Ice® NBA League Pass VIDEO EQUIPMEN Limited Basic Only Converter Digital Converter Remote Control HD Digital Converter (Limited Basic Only) Digital Adapter (Limited Basic Only — Primary Outlet,	Call 1-800-XFI Call 1-800-XFI Call 1-800-XFI T \$1.00 \$2.50 \$0.20 \$2.50	NITY for Pricin NITY for Pricin NITY for Pricin No Change No Change No Change No Change
MLS Direct Kick NHL® Center Ice® NBA League Pass VIDEO EQUIPMEN Limited Basic Only Converter Digital Converter Remote Control HD Digital Converter (Limited Basic Only) Digital Adapter (Limited Basic Only — Primary Outlet, SD or HD)	Call 1-800-XFI Call 1-800-XFI Call 1-800-XFI T \$1.00 \$2.50 \$0.20	NITY for Pricin NITY for Pricin NITY for Pricin No Change No Change No Change
MLS Direct Kick NHL® Center Ice® NBA League Pass VIDEO EQUIPMEN Limited Basic Only Converter Digital Converter Remote Control HD Digital Converter (Limited Basic Only) Digital Adapter (Limited Basic Only — Primary Outlet, SD or HD) Digital Adapter (Limited Basic Only — 1st and 2nd Additional Outlet, SD or HD)	Call 1-800-XFI Call 1-800-XFI Call 1-800-XFI T \$1.00 \$2.50 \$0.20 \$2.50	NITY for Pricin NITY for Pricin NITY for Pricin No Change No Change No Change No Change
MLS Direct Kick NHL® Center Ice® NBA League Pass VIDEO EQUIPMEN Limited Basic Only Converter Digital Converter Remote Control HD Digital Converter (Limited Basic Only) Digital Adapter (Limited Basic Only — Primary Outlet, SD or HD) Digital Adapter (Limited Basic Only — 1st and 2nd Additional Outlet, SD or HD) Digital Adapter (Limited Basic Only — 3rd Additional	Call 1-800-XF Call 1-800-XF Call 1-800-XF T \$1.00 \$2.50 \$0.20 \$2.50 \$0.00 \$0.00	NITY for Pricin NITY for Pricin NITY for Pricin No Change No Change No Change No Change No Change
MLS Direct Kick NHL® Center Ice® NBA League Pass VIDEO EQUIPMEN Limited Basic Only Converter Digital Converter Remote Control HD Digital Converter (Limited Basic Only) Digital Adapter (Limited Basic Only — Primary Outlet, SD or HD) Digital Adapter (Limited Basic Only — 1st and 2nd Additional Outlet, SD or HD) Digital Adapter (Limited Basic Only — 3rd Additional Outlet and above, SD or HD)	Call 1-800-XF Call 1-800-XF Call 1-800-XF T \$1.00 \$2.50 \$0.20 \$2.50 \$0.00 \$0.00 \$0.50	NITY for Pricin NITY for Pricin NITY for Pricin No Change No Change No Change No Change No Change No Change
MLS Direct Kick NHL® Center Ice® NBA League Pass VIDEO EQUIPMEN Limited Basic Only Converter Digital Converter Remote Control HD Digital Converter (Limited Basic Only) Digital Adapter (Limited Basic Only — Primary Outlet, SD or HD) Digital Adapter (Limited Basic Only — 1st and 2nd Additional Outlet, SD or HD) Digital Adapter (Limited Basic Only — 3rd Additional Outlet and above, SD or HD) CableCARD (first card in device)	Call 1-800-XF Call 1-800-XF Call 1-800-XF T \$1.00 \$2.50 \$0.20 \$2.50 \$0.00 \$0.00 \$0.50 \$0.00	NITY for Pricin NITY for Pricin NITY for Pricin No Change No Change No Change No Change No Change No Change No Change No Change
MLS Direct Kick NHL® Center Ice® NBA League Pass VIDEO EQUIPMEN Limited Basic Only Converter Digital Converter Remote Control HD Digital Converter (Limited Basic Only) Digital Adapter (Limited Basic Only — Primary Outlet, SD or HD) Digital Adapter (Limited Basic Only — 1st and 2nd Additional Outlet, SD or HD) Digital Adapter (Limited Basic Only — 3rd Additional Outlet and above, SD or HD) CableCARD (first card in device)	Call 1-800-XF Call 1-800-XF Call 1-800-XF T \$1.00 \$2.50 \$0.20 \$2.50 \$0.00 \$0.00 \$0.50 \$0.00 \$1.50	NITY for Pricin NITY for Pricin NITY for Pricin No Change No Change No Change No Change No Change No Change No Change No Change No Change
MLS Direct Kick NHL® Center Ice® NBA League Pass VIDEO EQUIPMEN Limited Basic Only Converter Digital Converter Remote Control HD Digital Adapter (Limited Basic Only) Digital Adapter (Limited Basic Only — Primary Outlet, SD or HD) Digital Adapter (Limited Basic Only — 1st and 2nd Additional Outlet, SD or HD) Digital Adapter (Limited Basic Only — 3rd Additional Outlet and above, SD or HD) CableCARD (first card in device) CableCARD (second card in same device) INSTALLATION FEES ¹⁸ (per occurre	Call 1-800-XFI Call 1-800-XFI Call 1-800-XFI T \$1.00 \$2.50 \$0.20 \$2.50 \$0.00 \$0.00 \$0.00 \$0.50 \$0.00 \$1.50	NITY for Pricin NITY for Pricin NITY for Pricin No Change No Change No Change No Change No Change No Change No Change No Change No Change No Change
MLS Direct Kick NHL® Center Ice® NBA League Pass VIDEO EQUIPMEN Limited Basic Only Converter Digital Converter Remote Control HD Digital Adapter (Limited Basic Only) Digital Adapter (Limited Basic Only — Primary Outlet, SD or HD) Digital Adapter (Limited Basic Only — 1st and 2nd Additional Outlet, SD or HD) Digital Adapter (Limited Basic Only — 3rd Additional Outlet and above, SD or HD) CableCARD (first card in device) CableCARD (second card in same device) INSTALLATION FEES ¹⁸ (per occurree Professional Install	Call 1-800-XFI Call 1-800-XFI Call 1-800-XFI T \$1.00 \$2.50 \$0.20 \$2.50 \$0.00 \$0.00 \$0.00 \$0.50 \$0.00 \$1.50 ence unless not \$75.00	NITY for Pricin NITY for Pricin NITY for Pricin NITY for Pricin No Change No Change No Change No Change No Change No Change No Change No Change No Change Do Change
MLS Direct Kick NHL® Center Ice® NBA League Pass VIDEO EQUIPMEN Limited Basic Only Converter Digital Converter Remote Control HD Digital Converter (<i>Limited Basic Only</i>) Digital Adapter (<i>Limited Basic Only</i> — Primary Outlet, SD or HD) Digital Adapter (<i>Limited Basic Only</i> — 1st and 2nd Additional Outlet, SD or HD) Digital Adapter (<i>Limited Basic Only</i> — 1st and 2nd Additional Outlet, SD or HD) Digital Adapter (<i>Limited Basic Only</i> — 3rd Additional Outlet and above, SD or HD) CableCARD (first card in device) CableCARD (second card in same device) INSTALLATION FEES ¹⁸ (per occurrer Professional Install Additional Outlet (New)	Call 1-800-XF Call 1-800-XF Call 1-800-XF T \$1.00 \$2.50 \$0.20 \$2.50 \$0.00 \$0.00 \$0.00 \$0.50 \$0.00 \$1.50 ence unless no \$75.00 \$30.00	NITY for Pricin NITY for Pricin NITY for Pricin NITY for Pricin No Change No Change No Change No Change No Change No Change No Change oted) No Change
MLS Direct Kick NHL® Center Ice® NBA League Pass VIDEO EQUIPMEN Limited Basic Only Converter Digital Converter Remote Control HD Digital Converter (<i>Limited Basic Only</i>) Digital Adapter (<i>Limited Basic Only</i> — Primary Outlet, SD or HD) Digital Adapter (<i>Limited Basic Only</i> — 1st and 2nd Additional Outlet, SD or HD) Digital Adapter (<i>Limited Basic Only</i> — 3rd Additional Outlet and above, SD or HD) CableCARD (first card in device) CableCARD (second card in same device) INSTALLATION FEES ¹⁸ (per occurrer Professional Install Additional Outlet (<i>New</i>) In-Home Service Visit	Call 1-800-XFI Call 1-800-XFI Call 1-800-XFI T \$1.00 \$2.50 \$0.20 \$2.50 \$0.00 \$0.00 \$0.00 \$0.00 \$0.50 \$0.00 \$1.50 \$75.00 \$30.00 \$70.00	NITY for Pricin NITY for Pricin NITY for Pricin NITY for Pricin No Change No Change No Change No Change No Change No Change No Change No Change No Change Do Change
MLS Direct Kick NHL® Center Ice® NBA League Pass VIDEO EQUIPMEN Limited Basic Only Converter Digital Converter Remote Control HD Digital Converter (<i>Limited Basic Only</i>) Digital Adapter (<i>Limited Basic Only</i> — Primary Outlet, SD or HD) Digital Adapter (<i>Limited Basic Only</i> — 1st and 2nd Additional Outlet, SD or HD) Digital Adapter (<i>Limited Basic Only</i> — 1st and 2nd Additional Outlet, SD or HD) Digital Adapter (<i>Limited Basic Only</i> — 3rd Additional Outlet and above, SD or HD) CableCARD (first card in device) CableCARD (second card in same device) INSTALLATION FEES ¹⁸ (per occurrer Professional Install Additional Outlet (New)	Call 1-800-XF Call 1-800-XF Call 1-800-XF T \$1.00 \$2.50 \$0.20 \$2.50 \$0.00 \$0.00 \$0.00 \$0.00 \$0.50 \$0.00 \$1.50 ence unless no \$75.00 \$30.00 \$70.00 ES	NITY for Pricin NITY for Pricin NITY for Pricin NITY for Pricin No Change No Change No Change No Change No Change No Change oted) No Change No Change No Change No Change
MLS Direct Kick NHL® Center Ice® NBA League Pass VIDEO EQUIPMEN Limited Basic Only Converter Digital Converter Remote Control HD Digital Converter (<i>Limited Basic Only</i>) Digital Adapter (<i>Limited Basic Only</i> — Primary Outlet, SD or HD) Digital Adapter (<i>Limited Basic Only</i> — 1st and 2nd Additional Outlet, SD or HD) Digital Adapter (<i>Limited Basic Only</i> — 1st and 2nd Additional Outlet, SD or HD) Digital Adapter (<i>Limited Basic Only</i> — 3rd Additional Outlet and above, SD or HD) CableCARD (<i>lirst card in device</i>) CableCARD (<i>lirst card in device</i>) CableCARD (<i>second card in same device</i>) INSTALLATION FEES ¹⁸ (<i>per occurree</i> Professional Install Additional Outlet (<i>New</i>) In-Home Service Visit REACTIVATION FEE	Call 1-800-XF Call 1-800-XF Call 1-800-XF T \$1.00 \$2.50 \$0.20 \$2.50 \$0.20 \$2.50 \$0.00 \$0.00 \$0.00 \$0.50 \$0.00 \$1.50 ence unless no \$75.00 \$30.00 \$77.00 \$30.00 \$70.00	NITY for Pricin NITY for Pricin NITY for Pricin NITY for Pricin No Change No Change No Change No Change No Change No Change oted) No Change No Change No Change No Change
MLS Direct Kick NHL® Center Ice® NBA League Pass VIDEO EQUIPMEN Limited Basic Only Converter Digital Converter Remote Control HD Digital Converter (<i>Limited Basic Only</i>) Digital Adapter (<i>Limited Basic Only</i> — Primary Outlet, SD or HD) Digital Adapter (<i>Limited Basic Only</i> — 1st and 2nd Additional Outlet, SD or HD) Digital Adapter (<i>Limited Basic Only</i> — 3rd Additional Outlet and above, SD or HD) Digital Adapter (<i>Limited Basic Only</i> — 3rd Additional Outlet and above, SD or HD) CableCARD (<i>first card in device</i>) CableCARD (<i>second card in same device</i>) INSTALLATION FEES ¹⁸ (per occurree Professional Install Additional Outlet (<i>New</i>) n-Home Service Visit REACTIVATION FEES	Call 1-800-XFI Call 1-800-XFI Call 1-800-XFI T \$1.00 \$2.50 \$0.20 \$2.50 \$0.20 \$2.50 \$0.00 \$0.00 \$0.00 \$1.50 ence unless no \$75.00 \$30.00 \$75.00 \$30.00 \$75.00 \$30.00 \$75.00 \$30.00 \$75.00 \$30.00 \$75.00 \$30.00 \$75.00 \$30.00 \$75.00 \$30.00 \$75.00 \$30.00 \$75.00 \$30.00 \$75.00 \$30.00 \$75.00 \$30.00 \$75.00 \$30.00 \$75.00	NITY for Pricin NITY for Pricin NITY for Pricin NITY for Pricin No Change No Change
MLS Direct Kick NHL® Center Ice® NBA League Pass VIDEO EQUIPMEN Limited Basic Only Converter Digital Converter Remote Control HD Digital Converter (Limited Basic Only) Digital Adapter (Limited Basic Only — Primary Outlet, SD or HD) Digital Adapter (Limited Basic Only — 1st and 2nd Additional Outlet, SD or HD) Digital Adapter (Limited Basic Only — 1st and 2nd Additional Outlet, SD or HD) Digital Adapter (Limited Basic Only — 3rd Additional Outlet and above, SD or HD) CableCARD (first card in device) CableCARD (first card in device) INSTALLATION FEES ¹⁸ (per occurrer Professional Install Additional Outlet (New) In-Home Service Visit REACTIVATION FEE (no in-home visit required—per occurrer	Call 1-800-XFI Call 1-800-XFI Call 1-800-XFI T \$1.00 \$2.50 \$0.20 \$2.50 \$0.00 \$0.00 \$0.00 \$0.00 \$0.50 \$0.00 \$1.50 ence unless no \$75.00 \$30.00 \$70.00 ES ence unless no \$6.00 rence unless no	NITY for Pricin NITY for Pricin NITY for Pricin NITY for Pricin No Change No Change
MLS Direct Kick NHL® Center Ice® NBA League Pass VIDEO EQUIPMEN Limited Basic Only Converter Digital Converter Remote Control HD Digital Converter (<i>Limited Basic Only</i>) Digital Adapter (<i>Limited Basic Only</i> — Primary Outlet, SD or HD) Digital Adapter (<i>Limited Basic Only</i> — 1st and 2nd Additional Outlet, SD or HD) Digital Adapter (<i>Limited Basic Only</i> — 1st and 2nd Additional Outlet, SD or HD) Digital Adapter (<i>Limited Basic Only</i> — 3rd Additional Outlet and above, SD or HD) CableCARD (<i>first card in device</i>) CableCARD (<i>first card in device</i>) CableCARD (<i>second card in same device</i>) INSTALLATION FEES ¹⁸ (per occurred Professional Install Additional Outlet (<i>New</i>) In-Home Service Visit REACTIVATION FEE (<i>no in-home visit required—per occurre</i> Video, Voice or Internet MISCELLANEOUS FEES (<i>per occurre</i> Service Protection Plan ¹⁹ (<i>per month</i>) Inside home wiring protection for cable TV, high-speed Internet and phone	Call 1-800-XFI Call 1-800-XFI Call 1-800-XFI Call 1-800-XFI \$1.00 \$2.50 \$0.20 \$2.50 \$0.20 \$2.50 \$0.00 \$0.00 \$0.00 \$0.50 \$0.00 \$1.50 ence unless no \$75.00 \$30.00 \$775.00 \$30.00 \$775.00 \$30.00 \$775.00 \$30.00 \$775.00 \$30.00 \$775.00 \$30.00 \$775.00 \$30.00 \$775.00 \$30.00 \$775.00 \$30.00 \$775.00 \$30.00 \$775.00 \$30.00 \$775.00 \$30.00 \$775.00 \$30.00 \$775.00 \$30.00 \$775.00 \$30.00 \$775.00 \$75	NITY for Pricin NITY for Pricin NITY for Pricin NITY for Pricin No Change No Change
MLS Direct Kick NHL® Center Ice® NBA League Pass VIDEO EQUIPMEN Limited Basic Only Converter Digital Converter Remote Control HD Digital Converter (<i>Limited Basic Only</i>) Digital Adapter (<i>Limited Basic Only</i> — Primary Outlet, SD or HD) Digital Adapter (<i>Limited Basic Only</i> — 1st and 2nd Additional Outlet, SD or HD) Digital Adapter (<i>Limited Basic Only</i> — 1st and 2nd Additional Outlet, SD or HD) Digital Adapter (<i>Limited Basic Only</i> — 3rd Additional Outlet and above, SD or HD) CableCARD (<i>lirst card in device</i>) CableCARD (<i>lirst card in device</i>) CableCARD (<i>second card in same device</i>) INSTALLATION FEES ¹⁸ (per occurred Professional Install Additional Outlet (<i>New</i>) In-Home Service Visit REACTIVATION FEES (<i>no in-horne visit required—per occurre</i> Video, Voice or Internet MISCELLANEOUS FEES (<i>per occurre</i> Service Protection Plan ¹⁹ (<i>per month</i>) Inside horne wiring protection for cable TV, high-speed Internet and phone services	Call 1-800-XFI Call 1-800-XFI Call 1-800-XFI T \$1.00 \$2.50 \$0.20 \$2.50 \$0.00 \$0.00 \$0.00 \$0.00 \$0.50 \$0.00 \$1.50 ence unless no \$75.00 \$30.00 \$70.00 ES ence unless no \$6.00 rence unless no	NITY for Pricin NITY for Pricin NITY for Pricin NITY for Pricin No Change No Change
MLS Direct Kick NHL® Center Ice® NBA League Pass VIDEO EQUIPMEN Limited Basic Only Converter Digital Converter Remote Control HD Digital Converter (<i>Limited Basic Only</i>) Digital Adapter (<i>Limited Basic Only</i> — Primary Outlet, SD or HD) Digital Adapter (<i>Limited Basic Only</i> — 1st and 2nd Additional Outlet, SD or HD) Digital Adapter (<i>Limited Basic Only</i> — 1st and 2nd Additional Outlet, SD or HD) Digital Adapter (<i>Limited Basic Only</i> — 3rd Additional Outlet and above, SD or HD) CableCARD (<i>lirst card in device</i>) CableCARD (<i>second card in same device</i>) INSTALLATION FEES ¹⁸ (per occurred Professional Install Additional Outlet (<i>New</i>) In-Home Service Visit REACTIVATION FEE (<i>no in-home visit required—per occurre</i> Video, Voice or Internet MISCELLANEOUS FEES (<i>per occurre</i> Service Protection Plan ¹⁹ (<i>per month</i>) Inside home wiring protection for cable TV, high-speed Internet and phone	Call 1-800-XFI Call 1-800-XFI Call 1-800-XFI Call 1-800-XFI \$1.00 \$2.50 \$0.20 \$2.50 \$0.20 \$2.50 \$0.00 \$0.00 \$0.00 \$0.50 \$0.00 \$1.50 ence unless no \$75.00 \$30.00 \$775.00 \$30.00 \$775.00 \$30.00 \$775.00 \$30.00 \$775.00 \$30.00 \$775.00 \$30.00 \$775.00 \$30.00 \$775.00 \$30.00 \$775.00 \$30.00 \$775.00 \$30.00 \$775.00 \$30.00 \$775.00 \$30.00 \$775.00 \$30.00 \$775.00 \$30.00 \$775.00 \$30.00 \$775.00 \$75	NITY for Pricin NITY for Pricin NITY for Pricin NITY for Pricin No Change No Change

Regional Sports Fee ^{₂o} <i>(per month)</i> X1 Platform [™] Upgrade Fee	\$1.00 \$99.99	\$3.00 No Change
XFINITY Home Installation Fee	\$99.99	No Change
Field Collection Charge Visit to customer's residence required to collect past due balance or unrelumed		
equipment	\$25.00	\$30.00
Returned Payment Item (each)	\$30.00	No Change
Late Fee	\$9.50	No Change
Convenience Fee – Agent For payment made by phone with a Customer Care Representative	\$5.99	No Change
Unreturned or Damaged Equipment Fees ²¹ (per piece, per occurrence)	Replacer	nent Cost
Self Install Kit ²²	\$15.00	No Change
Self Install Kit Shipping and Handling	\$9.95	No Change
Self Install Kit Shipping and Handling (Priority Shipping)	\$29.95	No Change
Accessory Shipping and Handling	\$5.95	No Change

XFINITY[®] Voice^{1,23} (monthly)

	CURRENT PRICE	NEW PRICE
XFINITY Voice – Unlimited	\$44.95	No Change
With TV and Internet Service	\$39.95	No Change
XFINITY Voice – Unlimited Saver	\$20.00	No Change
XFINITY Voice Saver Pack ²⁴		
Includes XFINITY Voice Unlimited Saver and Voice/Data		
Modern	\$20.00	No Change
CAREFREE MINUTES® INTERNATIONA	L CALLING	5 PLANS

Carefree Minutes[®] International Calling Plans are additional call plans to specific countries or international regions.

Carefree Minutes® Latin America 300	\$9.95	No Change
Carefree Minutes® World Select 300	\$9.95	No Change

OTHER CHARGES (per month unless otherwise indicated)

Voicemail	\$3.95	No Change
Additional Line with Calling Features	\$21.95	No Change
Additional Line without Calling Features	\$11.95	No Change
Voice/Data Modem	\$10.00	No Change
Voice/Data Modem DOCSIS 3.0 Kit		_
(for purchase, one-time charge)	\$149.00	No Change
New Activation Fee (per occurrence)	\$29.95	No Change
Unreturned or Damaged Equipment Fees ²¹ (per piece, per occurrence)	Replacer	nent Cost

XFINITY® Internet^{1,25} (monthly)

	CURRENT PRICE	NEW PRICE
Performance Starter ²⁶	\$49.95	No Change
Performance	\$64.95	No Change
With XFINITY TV or Voice Service	\$53.95	\$55.95
Blast!®	\$78.95	\$79.95
With XFINITY TV or Voice Service	\$65.95	\$70.95
Voice/Data Modem	\$10.00	No Change
Wireless Gateway	\$10.00	No Change
Unreturned or Damaged Equipment Fees ²¹ (per piece, per occurrence)	Replacer	ment Cost

SABFFOND

12/4/15 1:04 PM

Hamblen County Government CALENDAR & RULES COMMITTEE

Tuesday, January 12, 2016 Immediately Following Adjournment of Public Services Committee Hamblen County Courthouse – 3rd Floor Large Courtroom

AGENDA

- 1. Call to Order Chairman John Smyth
- 2. Visitors Wishing to Address the Committee *Chairman John Smyth* (Visitors will be allotted 5 minutes to speak)
- 3. Old Business Chairman John Smyth a. None
- 4. New Business Chairman John Smyth
 - a. Review of Regular Calendar Items Chairman John Smyth
 - b. Review of Consent Calendar Items Chairman John Smyth
- 5. Adjournment Chairman John Smyth



John Smyth Chairman

Hubert Davis Vice-Chairman

Rick Eldridge Ex-Officio

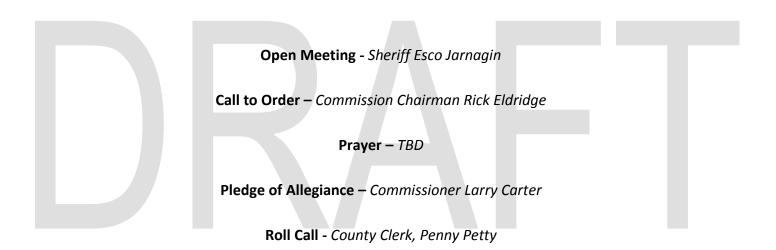
> Tim Goins Member

Herbert Harville Member

Howard Shipley Member

HAMBLEN COUNTY LEGISLATIVE BODY

Regularly Scheduled Monthly Meeting Thursday – January 21, 2016 5:00 p.m.



Prepared under the direction of: Commission Chairman Rick Eldridge

REGULAR CALENDAR

Order #	Vote	Item			
1					
		a. Employee Years of Service			
<u>2</u>		Public Comment Regarding Business of the Agenda Only (Commission Chairman Rick Eldridge)			
3		Appointments and Nominations (Commission Chairman Rick Eldridge)			
		a. None			
4		Public Official Bonds (Commission Chairman Rick Eldridge)			
		a. None			
5		Recess as Hamblen County Legislative Body Open Public Hearing (Commission Chairman Rick Eldridge)			
		a. Rezoning Request – District 05, Tax Map 050A, Group B, Control Map 049D, Parcel 021.00, Pine Brooke Road,			
		Morristown, TN 37813 from R-1 to A-1			
		b. Rezoning Request – District 04, Tax Map 051, Parcels 029.00, Pt. of 023.00 and Pt. of 028.00, 2258 Springvale			
		Road, Morristown, TN 37813 from A-1 to C-1			
		Close Public Hearing, Reconvene as Hamblen County Legislative Body (Commission Chairman Rick Eldridge)			
6		Rezoning Resolution Vote (Commission Chairman Rick Eldridge)			
	Vote	a. Resolution 16-01 to amend the zoning map of Hamblen County Tennessee, by rezoning District 05, Tax Map			
		050A, Group B, Control Map 049D, Parcel 021.00, Pine Brooke Road, Morristown, TN 37813 from R-1 to A-1			
	Vote	b. Resolution 16-02 to amend the zoning map of Hamblen County Tennessee, by rezoning District 04, Tax Map			
		051, Parcels 029.00, Pt. of 023.00 and Pt. of 028.00, 2258 Springvale Road, Morristown, TN 37813 from A-1			
to C-1					
7		Calendar and Rules Committee Report (Chairman John Smyth)			
	Vote				
_	Vote	e b. Approval of Regular Calendar Items			
8		Approval of Consent Calendar (Commission Chairman Rick Eldridge)			
-	Vote				
9		Audit Committee (Chairman Tim Goins)			
-	Vote				
10		Finance Committee (Chairman Herbert Harville)			
	Vote				
		b. Memorandum of Understanding Microclinic			
	Vote				
	Vote	d. Purchase New Guns for Sheriff's Department			
	Vote	 Declare 69 Guns Surplus Appropriate Trade-In Funds (Budget Amendment) 			
	vole	e. Budget Amendments			
	Vote	1. Fund #101 Circuit Court/Juvenile Court			
	Vote	2. Fund #101 Health Department			
	Vote	3. Fund #116 Sanitation Management			
11		Public Services Committee (Chairman Howard Shipley)			
	Vote	a. RFQ Real Estate Agent Services			
	Vote				
	Vote				
		d. Items to be Declared Surplus			
	Vote	a. EMA – 2004 Ford Explorer			
12		Public Comment – General (Commission Chairman Rick Eldridge)			
13		Announcements /Informational Items / Upcoming Meeting Dates (Commission Chairman Rick Eldridge)			
		a. January 22, 2016 – 105th Annual Chamber of Commerce Meeting: 7:00 p.m. – Walters State Community College			
		b. February 8, 2016 – <i>Committee Meetings</i> : 11:30 a.m. – Health Dept. Conference Room			
		c. February 18, 2016 – County Commission Meeting: 5 p.m. – Courthouse Large Courtroom			
14		Adjournment (Commission Chairman Rick Eldridge)			

REGULAR CALENDAR – January 21, 2016

CONSENT CALENDAR

Hamblen County Legislative Body

Order #	Item	Placed From
1	Approval of the Previous Month Minutes a. Hamblen County Commission Meeting – December 17, 2015	Commission Chairman Rick Eldridge
2	Approval of Notaries	County Clerk Penny Petty
3	Expenditure Reports – December 2015	Finance Committee
4	Planning Commission Building Permit Report – December 2015	Finance Committee
5	County Attorney Invoices – December 2015	Finance Committee
6	Coroner's Monthly Report – December 2015	Finance Committee
7	Memo Regarding Sheriff's Department Purchase of Vehicles from State Bid	Finance Committee
9	 Budget Amendments Approved by County Mayor a. Fund #101 County Clerk's Office \$235 b. Fund #101 Drug Court \$155 c. Fund #101 Employee Benefits \$5,943 d. Fund #101 Property Assessor's Office \$105 e. Fund #101 Parks and Fair Boards (Cherokee Park) \$2450 f. Fund #101 Veterans Services \$250 g. Fund #116 Sanitation Management \$1,000 h. Fund #131 Administration \$210 i. Fund #131 Employee Benefits \$1,500 	Finance Committee
10	Comcast Letter Regarding Price Changes	Public Services Committee

CONSENT CALENDAR – January 21, 2016